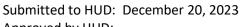


COMMONWEALTH OF KENTUCKY 2022 ACTION PLAN SUBMITTED TO HUD FOR APPROVAL FOR DISASTER RECOVERY



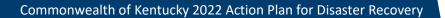
Approved by HUD:





Contents

1	Exe	cutive Summary	6
	1.1	Overview	6
	1.2	Disaster Overview	6
	1.3	Summary	7
	1.4	Unmet Needs and Proposed Allocation	8
2	Unn	net Needs Assessment	11
	2.1	Overview	11
		2.1.1 HUD-Identified Most Impacted and Distressed Areas (MIDs)	11
		2.1.2 Grantee-Identified MIDs	12
	2.2	Housing Unmet Need	13
		2.2.1 Disaster Damage and Impacts	13
		2.2.2 Single Family vs. Multifamily Needs; Owner-Occupied vs. Tenant	18
	2.3	Public Housing and Affordable Housing	22
		2.3.1 Multifamily HUD-Assisted Housing	22
	2.4	Owners With Unmet Need in a Floodplain	23
		2.4.1 Insurance Claims and Losses in Disaster-Impacted Areas	23
	2.5	Total Home Loans Approved by SBA	24
	2.6	Social Equity, Fair Housing, and Civil Rights	24
		2.6.1 Addressing Impediments to Accessible Housing	24
	2.7	Infrastructure Unmet Need	63
		2.7.1 Disaster Damage and Impacts	63
		2.7.2 Total Cost and Need by PA Category (FEMA)	65
		2.7.3 Approximate Recovery Cost per Agency (FEMA)	67
		2.7.4 Hazard Mitigation Needs per County or Known Project	67
	2.8	Economic Revitalization Unmet Need	68
		2.8.1 Disaster Damage and Impacts	68
		2.8.2 Total Business Loans Approved by the SBA	69
		2.8.3 Estimating Business Operations Losses	70
		2.8.4 Increased Occupation Demands	71
	2.9	Mitigation-Only Activities	72
		2.9.1 Introduction	72
		2.9.2 State Hazard Mitigation Plan	72





		2.9.3 Regional Hazard Mitigation Plans	73
		2.9.4 Greatest Risk Hazards	76
		2.9.5 Indispensable Services	107
		2.9.6 Conclusion	108
3	Gen	eral Requirements	110
	3.1	Citizen Participation	110
		3.1.1. Outreach and Engagement	110
		3.1.2 Public Hearings	114
		3.1.3 Complaints	116
	3.2	Public Website	117
	3.3	Amendments	118
		3.3.1 Substantial Amendment	118
		3.3.2 Nonsubstantial Amendment	119
	3.4	Displacement of Persons and Other Entities	119
	3.5	Protection of People and Property	120
	3.6	Elevation Standards	120
	3.7	Flood Insurance Requirements	121
	3.8	Construction Standards	122
	3.9	Contractors Standards	123
	3.10	Preparedness, Mitigation, and Resilience	124
		3.10.1 Design Programs That Protect People and Property from Harm	
		3.10.2 Emphasize High Quality, Durability, Energy Efficiency, and Sustainability	
		3.10.3 Enforce Resilient Building Codes	125
		3.10.4 Fund Feasible, Cost-Effective Measures	125
		3.10.5 Make Land Use Decisions to Reduce Future Risks	125
		3.10.6 Increase Awareness of Hazards	126
		3.10.7 Develop the Risk Assessment	127
		3.10.8 Use the Hazard Mitigation Plan	128
		3.10.9 Ensure Mitigation Efforts Are Cost-Reasonable	128
		3.10.10 Support Long-Term Recovery Planning	128
	3.11	Broadband Infrastructure in Housing	128
	3.12	Cost-Effectiveness	129
	3.13	Duplication of Benefits	130

Commonwealth of Kentucky 2022 Action Plan for Disaster Recovery



4	Gra	ntee Proposed Use of Funds	132
	4.1	Overview	132
	4.2	Program Budget	133
	4.3	Connection to Unmet Needs	134
	4.4	Leveraging Funds	134
		4.4.1 Interchangeability of Disaster Funds	
		4.4.2 Commonwealth Funding	135
		4.4.3 Federal Assistance and Private Insurance	136
	4.5	Program Partners	136
		4.5.1 Area Development Districts	137
		4.5.2 Kentucky Housing Corporation	138
		4.5.3 Kentucky Energy and Environment Cabinet	
		4.5.4 Kentucky Association of Mitigation Managers	
	4.6	Distribution of Funds	140
	4.7	Program Income	141
	4.8	Resale or Recapture	142
	4.9	Promoting Equity in Recovery and Housing for Vulnerable Populations	142
	4.10	Program Details	145
		4.10.1 Single-Family New Housing Construction	145
		4.10.2 Owner-Occupied Rehabilitation and Reconstruction	152
		4.10.3 Multifamily New Construction	158
		4.10.4 Rental Rehabilitation/Reconstruction	164
		4.10.5 Housing Counseling and Legal Aid	171
		4.10.6 FEMA Non-Federal Cost Share Buyout Program	
		4.10.7 Small Business Grant Program	
		4.10.8 Infrastructure	
		4.10.9 Planning	
		4.10.10 Administrative	193
5	Арр	endix	195
	5.1 C	Certifications	195
		Vaivers	
		Summary and Response of Public Comments	
		Pata Sources/Methodologies	
		mportant Definitions and Terms	266



1 Executive Summary



1 Executive Summary

1.1 Overview

In May 2023, the U.S. Department for Housing and Urban Development (HUD) announced that the Commonwealth of Kentucky would receive \$297,994,000 in funding to support long-term recovery and mitigation efforts following the 2022 severe storms, flooding, landslides, and mudslides (DR-4663) through the Kentucky Department for Local Government (DLG). Community Development Block Grant – Disaster Recovery (CDBG-DR) funding is designed to address the needs that remain after all other assistance has been exhausted. This plan details how funds will be allocated to address the remaining unmet needs in Kentucky.

To meet disaster recovery needs, enhance flexibility, and allow for quicker recovery, the statutes that make CDBG-DR funds available now have additional requirements and authorize HUD to modify the rules that apply to the annual CDBG program. HUD has allocated \$297,994,000 in CDBG-DR funds to the Commonwealth of Kentucky in response to the 2022 severe storms (DR-4663) through publication in the Federal Register, Volume 88, Number 96, May 18, 2023 (88 FR 6393). This allocation was made available through the Continuing Appropriations Act, 2023 (Pub. L.117-180 Division A) and approved on September 30, 2022 (the Appropriations Act.)

1.2 Disaster Overview

A disaster was presidentially declared on July 29, 2022, (DR-4663). In total, 20 out of Kentucky's 120 counties were included in the disaster declaration under DR-4663. These counties were eligible for different Federal Emergency Management Agency (FEMA) programs based on the impacts of the disaster as demonstrated in Figure 1.

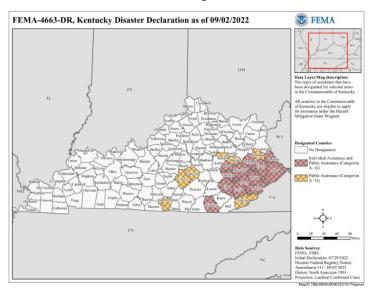


Figure 1. FEMA DR-4663 Presidentially Declared Disasters, by County



Heavy rain moved across southern and eastern Kentucky from July 26, 2022 through August 11, 2022. The heavy rainfall led to significant flooding across southern and eastern Kentucky. For some counties, this was the most significant flooding in the last 60 years and for others they experienced similar flooding in 2021 (DR-4595). The periods of heavy rain and flooding led to mudslides and rockslides. Many areas were cut off or blocked due to the flooding, with major roadways across the Commonwealth becoming inaccessible. Officials, including the Kentucky National Guard, conducted water rescues across disaster-declared counties. Power outages were also noted. As many as 23,500 customers were impacted during the peak of the flash flooding in July, 2022. Initial FEMA damage assessments indicated that 542 homes were destroyed, and 4,585 residential structures suffered major damage.

1.3 Summary

To develop the CDBG-DR Action Plan, the Kentucky Department for Local Government (DLG) engaged State and federal agencies, local governments, nonprofit organizations, community-based organizations, and other ad hoc work groups focused on recovery. Coordinated efforts from some of these organizations resulted in the development of a housing assessment that has been valuable to better understand the impacts of the 2022 storms and assess the remaining needs. The assessment includes data collected immediately after the disaster from FEMA, U.S. Small Business Administration (SBA), the American Red Cross, and other agencies. When applicable, this Action Plan makes use of this assessment to ensure that housing recovery efforts advance equity and support underserved and marginalized communities.

The Commonwealth of Kentucky has been gathering data for the unmet needs assessment and engaging local communities since the disasters. To fulfill the requirements of this allocation, the Commonwealth must submit to HUD an Action Plan for Disaster Recovery that identifies its unmet recovery and resilience needs. This Action Plan outlines the proposed use of the CDBG-DR funds and eligible activities available to assist impacted counties meet unmet housing, infrastructure, planning, and other needs that have resulted from the 2022 storms. Specifically, this plan aims to promote and ensure fair access to housing for all residents, expand sustainable home ownership opportunities for low- to moderate-income (LMI) persons, and strengthen neighborhoods impacted by the disaster by investing in infrastructure.

As part of the development of the Action Plan, there are opportunities for communities to review and provide feedback on program design and comment on how the Commonwealth and municipalities implement the CDBG-DR funds.

The Commonwealth will convene at least one public hearing in the HUD-identified most impacted and distressed (MID) areas on the draft CDBG-DR Action Plan after being posted on its website for public comment and prior to submission to HUD. Notice of all hearings will be posted a minimum of 10 business days prior to public hearings. The Commonwealth has published this draft CDBG-DR Action Plan in a manner that affords citizens, units of general local governments (UGLGs), public agencies, and other



interested parties a reasonable opportunity to examine its contents and to submit comments. The plan will remain available on the DLG website throughout the 30-day comment period. The Commonwealth will review all public comments and will make modifications to the draft Action Plan as necessary.

1.4 Unmet Needs and Proposed Allocation

The Federal Register Notice requires grantees to demonstrate a reasonably proportionate allocation of resources relative to areas and categories (e.g., housing, economic revitalization, and infrastructure) of greatest need as identified in the impact and unmet needs assessment or provide an acceptable justification for a disproportionate allocation.

DLG worked with multiple agencies to collect the best available data to calculate the remaining needs from the 2022 disaster. However, the data collected may not represent the entire impact and need across the HUD-identified MID and other presidentially declared disaster areas. To address this gap, DLG will continue to work with the public to refine program policies and procedures to ensure that CDBG-DR programs are accessible to and benefit households and individuals who have not yet been included in the needs assessment and who may be marginalized from accessing resources.

Based on the unmet needs assessment presented in this document, the Commonwealth has calculated total unmet needs of \$337,794,900 attributable to the 2022 severe storms. The Commonwealth used available data sources to perform the analyses of demographic characteristics of the areas of impact, the losses sustained, and the available resources in response to housing, infrastructure, and economic revitalization. To adequately distribute CDBG-DR funding, the Commonwealth will manage a competitive process for municipalities to submit applications for funding. The Commonwealth will allocate 80% to the HUD-designated MID areas and the remaining 20% to the Commonwealth's identified MID counties.

The notice also includes the following expenditure requirements:

- Program administration costs: Limited to 5%—or \$14,899,700—of the total allocation.
- HUD-identified Most Impacted and Distressed (MID) areas: At least 80%—or \$238,395,200—of the total allocation must benefit the HUD-identified areas. This includes 80% of expenditures for program administration.
- Benefit to Low to Moderate Income (LMI) persons: At least 70%—or \$208,595,800— of the allocation (less planning and administration costs) must be used for activities that benefit LMI persons.

The table below summarizes how the Commonwealth estimates it will meet or exceed HUD's expenditure requirements. Actual expenditures will be tracked and reported publicly on the CDBG-DR website. Descriptions of how these funding decisions reflect the unmet and mitigation needs assessments are included within each of the program



descriptions further below in the Action Plan. The table below considers losses across all categories (housing, planning, economic revitalization, and infrastructure) before and after adjusting for identified funding sources. The unmet needs are calculated by subtracting the resources available from the value of the total damages. The housing unmet needs number represents the impact on housing that requires rehabilitation, reconstruction, or a new build. This Action Plan includes new housing initiatives for both rental properties and owner-occupied properties. To increase the housing stock of the disaster-affected areas, DLG intends to initiate programs that will result in building new homes and rental properties that will address the unmet housing needs of the public. These new housing programs, along with the existing home rehabilitation and reconstruction programs, will address the entirety of the housing unmet needs.

DLG is allocating funds to programs to align with the need. The discrepancies between the need and the funding are the result of the increased need for affordable housing. DLG has identified existing programs and resources for mitigation and economic revitalization to supplement the recovery. For example, DLG will work with its partner agencies that conduct mitigation activities to determine which projects should be pursued and what funding is available for those projects.

Table 1. Unmet Need and Program Allocation

Category	Remaining Unmet Need (\$)	Unmet Need (%)	Program Allocation Amount (\$)	Program Allocation (%)
Administration	N/A	N/A	\$14,899,700	5%
Planning	N/A	N/A	\$1,500,000	1%
Housing	\$201,395,059	59.62%	\$129,905,300	44%
Infrastructure	\$131,916,764	39.05%	\$ 134,389,000	45%
Economic Revitalization	\$4,483,077	1.33%	\$3,000,000	1%
Buyout	N/A	N/A	\$11,300,000	4%
Public Service	N/A	N/A	\$3,000,000	1%
TOTAL	\$337,794,900	100%	\$297,994,000	100%



2

Unmet Needs Assessment



2 Unmet Needs Assessment

2.1 Overview

HUD requires the Commonwealth to detail the losses and needs resulting from the impacts of the 2022 severe storms. The unmet needs categories that HUD will review include housing, infrastructure, economic revitalization, public services, and mitigation needs. Data were collected from multiple sources and used to assess unmet recovery and mitigation needs; this information will assist the Commonwealth to design and fund impactful CDBG-DR programs.

To prepare the unmet needs assessment, Kentucky consulted with the following agencies:

- U.S. Department of Housing and Urban Development (HUD)
- Federal Emergency Management Agency (FEMA)
- U.S. Small Business Administration (SBA)
- U.S. Department of Agriculture
- Economic Development Administration
- Kentucky Housing Corporation (KHC)
- Kentucky Division of Emergency Management
- Kentucky Public Protection Cabinet
- Kentucky Department of Insurance
- Kentucky Cabinet for Health and Family Services
- Kentucky Division of Water
- Local Public Housing Authorities
- Local Section 8 Housing Programs
- Local Area Development Districts

2.1.1 HUD-Identified Most Impacted and Distressed Areas (MIDs)

HUD requires funds to be used for costs related to unmet needs in the MID areas resulting from qualifying disasters. Kentucky is required to spend at least 80% of all CDBG-DR funds, or \$238,395,200, to benefit the HUD-identified MID areas. HUD provided Kentucky with the following HUD-identified MID areas in the Allocation Announcement Notice:

- Breathitt County
- Knott County
- Letcher County
- Perry County
- (41572) in Pike County



Kentucky has decided to expand the HUD-identified MID area in ZIP codes 41572 to include the entire county of Pike.

2.1.2 Grantee-Identified MIDs

The Consolidated Notice allows Kentucky to determine where to use up to 20% of the remaining amount of the CDBG-DR grant. The funds must be used to address unmet needs within areas that received a presidential disaster declaration. In addition to HUD's identified MIDs, Kentucky has identified the following counties that will receive CDBG-DR funding:

- Casey
- Clay
- Cumberland
- Floyd
- Harlan
- Johnson
- Lee
- Leslie
- Lincoln
- Magoffin
- Martin
- Owsley
- Powell
- Whitley
- Wolfe



2.2 Housing Unmet Need

2.2.1 Disaster Damage and Impacts

Pre-disaster housing conditions: The disaster took place in a Commonwealth that was already suffering from an outdated and shrinking housing stock. Many Kentuckians were already facing health and economic difficulties from the ongoing COVID-19 pandemic. Illness and lost jobs have severely impacted many families' ability to pay rent and mortgages. While the Centers for Disease Control and Prevention (CDC) did issue an order to temporarily prevent evictions, renters have still struggled more than homeowners to cover rising housing costs. ¹⁶ Additionally, the pandemic imposed significant strains on the supply chain for housing construction. This has made it difficult for the Commonwealth to replenish its diminished housing stock.

Prior to the 2022 disasters, Kentucky's housing stock was primarily concentrated in the Commonwealth's western counties. Kentucky counties in the eastern geographical region of the state experienced a very similar flooding disaster a year earlier in June of 2021 (DR-4595). The 2021 and 2022 federally declared disasters brought to the forefront the need for more affordable housing located outside of the flood zone. Low levels or pre-disaster stock in rural areas are particularly relevant to survivors displaced from rural counties who need to be rehoused within a reasonable commuting distance to maintain a connection to employment, healthcare, and school networks.

This stands in contrast to survivors displaced from counties located within the metropolitan areas who would be in closer proximity to a larger housing market and may have greater access to permanent rehousing options.

In 2018, the Kentucky Housing Corporation conducted a statewide housing needs assessment. The assessment found that only 2.44% of Kentucky's housing stock was built after 2010, with 45% of the housing being constructed between 1980 and 2009, and 52% being constructed before 1979. Statewide, there was only a 0.82% increase in total housing units in the Commonwealth from 2010 to 2020. An older housing stock is typically associated with issues related to energy efficiency, deferred maintenance, required repairs, health violations, and the preservation of affordable housing. This also means that no recent construction has taken place to meet increasing national demands for new affordable housing options.

In 2021, the Commonwealth created the Healthy at Home Eviction Relief Fund. The purpose of these funds was to follow similar efforts to keep Kentuckians safe and housed during the pandemic, with an emphasis on protecting renters from possible eviction. This program helped renters by covering rent and offering utility assistance via direct payments to landlords and utility providers. More recently, the Commonwealth launched the Team Kentucky Homeowner Assistance Fund in partnership with the

¹⁶ University of Kentucky Center for Business and Economic Research. *Impact of the Coronavirus Pandemic on Housing*. Retrieved from https://cber.uky.edu/sites/cber/files/publications/COVID%20Housing Final.pdf



Kentucky Housing Corporation. This program aims to help homeowners impacted by the pandemic avoid foreclosure of their homes.

The table below shows homeowner and renter vacancy rates for impacted communities. Statewide, census data indicate that there is a total housing stock of 1,994,554, with an average 2016–2020 rental vacancy rate of approximately 5.6% and an owner-occupied vacancy rate of approximately 1.4%. This is compared with national averages of 6.7% and 1.4%, respectively.

Table 2. Pre-Disaster Residential Percentages

(a) Pre-Disaster Vacancy Rates of Renter and Owner-Occupied Housing, by County

County	Renter-Occupied Vacancy Rate (%)	Owner-Occupied Vacancy Rate (%)		
HUD and Grantee MIDs	5.44	2.38		
Breathitt	3.3	0.8		
Knott	2.2	3.2		
Letcher	7.7	1.7		
Perry	8.8	4.2		
Pike	5.2	2.0		
Impacted Counties	4.95	1.55		
Casey	2.6	0.7		
Clay	7.5	1.4		
Cumberland	7.0	1.4		
Floyd	2.6	1.7		
Harlan	5.5	2.5		
Johnson	6.8	3.8		
Lee	6.4	0.6		
Leslie	3.6	0.7		
Lincoln	9.3	0.8		
Magoffin	3.7	0.6		
Martin	9.1	1.2		
Owsley	1.3	1.4		
Powell	2.5	5.3		
Whitley	5.4	0.8		
Wolfe	0.9	0.4		
Source: U.S. Census Burea	u's 2021 American Community Sur	vey 5-Year		

Source: U.S. Census Bureau's 2021 American Community Survey 5-Year Estimates



The table below shows the distribution of housing units across the impacted counties. In total, there are approximately 1,983,949 housing units across the Commonwealth. Of these units, 88% are occupied by either renters or owners. Thirty-three percent of occupied housing units are occupied by renters. The majority of impacted counties consist of owner-occupied housing units, with Perry County having the highest percentage of owner-occupied units (77.5%) among HUD MIDs. Breathitt County is the MID with the highest percentage of renter-occupied units (28.3%).

(b) Pre-Disaster Renter and Owner-Occupied Housing, by County

County	Owner Occupied (#)	Owner Occupied (%)	Renter Occupied (#)	Renter Occupied (%)
HUD and Grantee MIDs				
Breathitt			1492	28.3
Knott	4623	73.2	1696	26.8
Letcher	7096	73.9	2503	26.1
Perry	8783	77.5	2551	22.5
Pike	18448	72.3	7058	27.7
Impacted Counties				
Casey	4632	76.6	1416	23.4
Clay	5122	68.9	2310	31.1
Cumberland	1910	72.3	732	27.7
Floyd	10497	71.4	4203	28.6
Harlan	7460	69.4	3285	30.6
Johnson	6044	70.9	2484	29.1
Lee	1981	68.7	903	31.3
Leslie	3544	85.3	612	14.7
Lincoln	7573	78.3	2104	21.7
Magoffin	3706	74.3	1283	25.7
Martin	3121	77.2	924	22.8
Owsley	1051	63.5	604	36.5
Powell	3292	70.1	1406	29.9
Whitley	8680	68.4	4005	31.6
Wolfe	1879	62.8	1112	37.2
Source: U.S. Censu	s Bureau's 2021 Ar	nerican Community	Survey 5-Year Esti	imates

The median home value for homeowners in Kentucky is \$155,100.¹⁷ Across Kentucky, there is a shortage of rental homes that are affordable and available to extremely low-income households whose incomes are at or below the poverty guideline or 30% of their area median income (AMI). Many of these households (62%) are severely cost-burdened, spending more than half of their income on housing. Severely cost-burdened households are more likely than other renters to sacrifice other necessities such as

Commonwealth of Kentucky 2022 Action Plan for Disaster Recovery



healthy food and healthcare to pay the rent, and they are more likely to experience unstable housing situations and eviction. According to Kentucky's 2020–2024 consolidated plan, the high cost of housing is the "most frequently documented housing problem reported by all Kentucky households." The data from the plan show that renter households are "disproportionately severely cost-burdened," with about 60% of all severely cost-burdened households being renters. A study conducted by Surgo Ventures, a nonprofit based in Washington, D.C., analyzed U.S. Census Bureau Household Pulse Survey data and found that roughly 48,325 households owed more than \$110 million in rent. According to Kentucky's most recent Asset Limited, Income Constrained, Employed (ALICE) report, 24.5% of Kentuckians are in households that do not earn enough to afford basic necessities.

In 2020, Kentucky published the 2019 Analysis of Impediments to Fair Housing Choice. The report found that the poverty rate in Kentucky was 18.3% in 2017—up from 17.7% in 2010—and six percentage points higher than the national rate. The only racial groups with below-average poverty rates were White and Asian. In 2017, the poverty rates among Black and Hispanic persons were 29.2% and 29.5%, respectively. A lack of income severely restricts housing choices. Kentucky's consolidated plan finds that African American and American Indian/Alaskan Native households are disproportionately affected by housing costs that exceed 30% of their income. Data from Kentucky's consolidated plan show that "very low-income elderly households are more affected by high housing costs" due to fixed incomes²¹. These circumstances increase the risk of housing instability.

 $Documents/\underline{Documents/Updated\%202020\%20Consolidated\%20Plan\%20Needs\%20Assessment.pdf}$

¹⁷ U.S. Census Bureau. *QuickFacts, Kentucky*. Retrieved from https://www.census.gov/quickfacts/fact/table/KY,US/PST045221

¹⁸ Kentucky Housing Corporation. Kentucky Consolidated Plan 2020–2024. Retrieved from https://www.kyhousing.org/Planning-

¹⁹ Kentucky Housing Corpo **No** ration. Kentucky Consolidated Plan 2020–2024. <u>Retrieved from https://www.kyhousing.org/Planning-</u>

Documents/Documents/Updated%20200%20Consolidated%20Plan%20Needs%20Assessment.pdf

²⁰ Surgo Ventures, *U.S. County-Level Rental Arrears Estimates – Kentucky*. Retrieved from https://precisionforcovid.org/rental arrears



The table below shows the median home value, median gross rent, and building permits issued in the various impacted counties. While the median home values in impacted counties are significantly lower than the average U.S. home value (\$281,400), the average income for those living in counties impacted by the 2022 flooding disaster is significantly lower than the rest of the nation.

Table 3. Evidence of Cost Burden by County

County	Median Home Value	Median Gross Rent (in \$ per month)	Building Permits Issued (2022)
HUD MIDs			
Breathitt	\$52,700	\$476	1
Knott	\$57,900	\$537	N/A
Letcher	\$61,300	\$567	0
Perry	\$77,500	\$694	0
Pike	\$86,200	\$734	20
Grantee MIDs			
Casey	\$110,700	\$564	0
Clay	\$67,500	\$577	0
Cumberland	\$108,400	\$485	1
Floyd	\$79,100	\$681	3
Harlan	\$65,000	\$589	0
Johnson	\$118,400	\$654	0
Lee	\$73,900	\$572	N/A
Leslie	\$69,000	\$491	-
Lincoln	\$114,600	\$643	66
Magoffin	\$77,900	\$609	N/A
Martin	\$67,600	\$629	N/A
Owsley	\$69,600	\$343	N/A
Powell	\$103,800	\$711	2
Whitley	\$110,700	\$648	37
Wolfe	\$60,900	\$386	N/A

Source: U.S. Census Bureau's 2021 American Community Survey 5-Year Estimates and Measuring America's People, Places, and Economy

²¹Same as #18



Prior to the 2022 disasters, rural areas in the Commonwealth suffered from pandemic-related impacts that greatly affected economic and health conditions. Both renters and homeowners experienced severe levels of cost-burden that has now worsened following the most recent series of disasters. For impacted counties to fully recover, further assistance is needed to reconstruct, replace, and build affordable housing that is stronger and more resilient against future disasters.

2.2.2 Single Family vs. Multifamily Needs; Owner-Occupied vs. Tenant

Of all the housing units in Kentucky, 88% are occupied by either renters or owners. Of the occupied housing, 67% of occupied housing units are occupied by homeowners, and 33% are occupied by renters.²² Post-disaster, the availability of adequate rental units has been reduced due to the number impacted individuals and families needing units and the number of available rentals not being livable.

More rental housing units are needed to support potential growth in impacted counties and to assist individuals and families who need stable housing. As such, the CDBG-DR program is allocating a portion of the funding to rental rehabilitation, reconstruction, or new construction. More housing is also needed to increase the stock of owner-occupied housing lost during the disasters. Single family homes, duplexes, and mobile homes accounted for the higher percentage of residences destroyed.

DLG will work with other State agencies to ensure that these programs address needs and can provide residents with access to housing opportunities.

The following tables outline information related FEMA Individual Assistance (IA) for owner-occupied housing units and tenant occupied housing units for each disaster in the counties eligible to receive the assistance. The number of applications and unit inspections including those with damage is tabulated along with the number of households that received assistance. The total FEMA verified loss is also calculated. The information is further broken down into types of housing and type of damage per unit.

²²DR-4630 Draft Housing Impact Assessment 05-31-2022



2.2.2.1 FEMA Individual Assistance (IA) Owner-Occupied Units

Table 4. Owner-Occupied Unit Applications, DR-4663

County	Applicants	Inspections	Inspected With Damage	Received Assistance	Total FEMA Verified Loss	Average FEMA Verified Loss
Breathitt	1647	1253	1186	927	\$68,367,149.91	\$41,510.11
Clay	514	331	276	211	\$2,696,452.22	\$5,246.02
Floyd	1145	743	689	579	\$15,479,959.92	\$13,519.62
Knott	1907	1540	1449	1108	\$39,804,106.93	\$20,872.63
Lee	67 13 11		11	8	\$363,002.13	\$5,417.94
Leslie	207	125	104	78	\$792,046.74	\$3,826.31
Letcher	2395	1797	1673	1355	\$45,140,024.49	\$18,847.61
Magoffin	201	114	82	56	\$740,123.74	\$3,682.21
Martin	251	177	146	109	\$1,411,311.54	\$5,622.76
Owsley	68	34	30	21	\$791,362.48	\$11,637.68
Perry	1744	1259	1116	800	\$40,061,668.38	\$22,971.14
Pike	1155	624	525	374	\$6,327,494.24	\$5,478.35
Whitley	267	24	22	17	\$200,113.96	\$749.49
Source: F	EMA data fo	r owners impa	acted by DR-46	63	1	



2.2.2.2 FEMA IA Tenant Applications

Table 5. Tenant Applications, DR-4663

County	Applicants	Inspections	Inspected With Damage	Received Assistance	Total FEMA Verified Loss	Average FEMA Verified Loss
Breathitt	500	260	229	4	\$2,949,205.23	\$5,898.41
Clay	336	75	44		\$472,971.71	\$1,407.65
Floyd	592	173	151	2	\$968,133.20	\$1,635.36
Knott	458	249	197	2	\$1,580,577.42	\$3,451.04
Lee	22	3	3		\$3,483.30	\$158.33
Leslie	77	22	14		\$63,912.90	\$830.04
Letcher	771	444	387		\$2,749,585.00	\$3,566.26
Magoffin	108	12	7		\$19,627.80	\$181.74
Martin	75	17	12		\$17,803.57	\$237.38
Owsley	38	8	6		\$9,402.24	\$247.43
Perry	660	268	206	1	\$1,309,743.46	\$1,984.46
Pike	605	605 83 58			\$200,262.90	\$331.01
Whitley	222	6	5		\$25,086.26	\$113.00
Source: FE	MA data for r	enters impacte	ed by DR-4663			

2.2.2.3 FEMA IA Applications by Housing Type

Table 6. Applications by Housing Type

Residence Type	Applicants
Apartment	536
Assisted Living Facility	11
Boat	4
College Dorm	1
Condominium	58
Correctional Facility	3
House/Duplex	9,990
Military Housing	2
Mobile Home	4,599



Commonwealth of Kentucky 2022 Action Plan for Disaster Recovery

Other	603
Townhouse	203
Travel Trailer	255
Source: FEMA IA data for DR-4663	

2.2.2.4 FEMA Real Property Damage Owner-Occupied Units

Table 7. Destroyed Residences from ARC (American Red Cross) Assessment

	Assessments	Damaged	% with	Destroyed	%	Major	%Major	Minor	%Minor
	Completed		Damage		Destroyed	Damage	Damage	Damage	Damage
Breathitt	2012	983	49%	137	7%	694	34%	152	8%
Casey	3	0	0%	0	0%	0	0%	0	0%
Clay	92	20	22%	1	1%	11	12%	8	9%
Cumberland									
Floyd	737	177	24%	4	1%	93	13%	80	11%
Harlan	1	0	0%	0	0%	0	0%	0	0%
Johnson	12	1	8%	0	0%	0	0%	1	8%
Knott	1763	534	30%	75	4%	336	19%	123	7%
Lee									
Leslie	34	1	3%	0	0%	1	3%	0	0%
Letcher	2240	763	34%	67	3%	505	23%	191	9%
Lincoln									
Magoffin	137	1	1%	0	0%	0	0%	1	1%
Martin	50	2	4%	0	0%	2	4%	0	0%
Owsley	29	2	7%	2	7%	0	0%	0	0%
Perry	1537	403	26%	89	6%	223	15%	91	6%
Pike	466	105	23%	5	1%	57	12%	43	9%
Powell									
Whitley	41	10	24%	1	2%	4	10%	5	12%
Wolfe	49	1	2%	0	0%	0	0%	1	2%
Total	9203	3003	33%	381	4%	1926	21%	696	8%

21



2.3 Public Housing and Affordable Housing

DLG was able to collect limited data on multifamily HUD-assisted housing. The table below shows the number of properties, number of units assisted, and unmet needs as related to disaster DR-4663 (2022 severe storms, flooding, landslides, and mudslides). DLG made use of the best available data through the Kentucky Housing Corporation. DLG attempted to get more information by reaching out to the HUD local office, but additional data was not available. DLG will ensure that any updates to data from the Kentucky Housing Corporation will be adequately analyzed and be taken into account when developing programs to respond to the disaster.

2.3.1 Multifamily HUD-Assisted Housing

Table 8. Multifamily HUD-Assisted Housing, DR-4663

Type of Damage	Properties	Units	Units Assisted	Units Awaiting Assistance	Remaining Unmet Need
No Damage	26	1,296	1,156	-	-
Minor Damage	2	115	115	-	-
Severe Damage – Red Tagged	1	98	97	-	-
Source: Kentucky Housing Corporation					

2.3.1.1 Public Housing Authorities Damaged

Data for damaged Public Housing Authorities (PHAs) came directly from impacted housing authorities in the HUD-designated MID areas. Again, DLG reached out to the HUD local office, but better data was not available. If the Commonwealth can access better data on PHAs, the table below will be updated.

Table 9. Public Housing Authorities Damaged

County/ Municipality	Total PHAs	Total PHAs Damaged	Units Damaged	Remaining Unmet Need	
Knott County	1	0	0	0	
Pikeville (Pike County)	1	0	0	0	
Source: Kentucky Public Housing Authorities (Pikeville and Knott County PHAs)					



2.4 Owners With Unmet Need in a Floodplain

Below is a table with information about participants in the National Flood Insurance Program. The table includes counties that were impacted by the disasters.

Table 10. Owners and Homeowners and Renters Flood Insurance Coverage

	Total	With Flood Insurance	% of Total	Without Flood Insurance	% of Total	
Owners	11,483	509	4.4%	10,974	95.6%	
Renters	4,420	77	1.7%	4,343	98.3%	
Blank 127 4 3.1% 123 96.9%						
TOTAL	16,030	590	3.7%	15,440	96.32%	
FEMA FIDA Report 34761, November 28, 2022						

2.4.1 Insurance Claims and Losses in Disaster-Impacted Areas

The following tables show the number of individuals whose property was damaged by disasters DR-4663 and were eligible to apply for insurance claims. Insurance companies typically categorize claims differently and/or do not report them to a central database. The Commonwealth worked with the Kentucky Public Protection Cabinet to collect information on insurance claims (individual homeowners, renters, commercial, and farm claims) through a data call to insurance providers.

2.4.1.1 Insurance Claims and Losses DR-4663

Table 11. Insurance Claims and Losses, DR-4663

County	Claims (#)	Claims Resulting in Loss (#)	Direct Incurred Losses (\$	
Breathitt	1,260	402	\$11,288,945.00	
Clay	91	35	\$374,543.00	
Floyd	315	172	\$1,275,366.00	
Knott	1,669	800	\$5,438,633.00	
Lee	4	4	\$8,347.00	
Leslie	81	46	\$378,803.00	
Letcher	4,657	2,455	\$21,520,869.00	
Magoffin	22	8	\$53,370.00	
Martin	36	10	\$65,150.00	
Owsley	43	29	\$295,700.00	
Perry	2,089	601	\$9,392,391.00	
Pike	403	142	\$1,841,311.00	
Whitley	34	24	\$183,421.00	
TOTAL	10,704	4,728	\$52,116,849.00	



2.5 Total Home Loans Approved by SBA

The SBA provides low-interest, long-term disaster loans to homeowners and renters to repair or replace uninsured or underinsured disaster-damaged property. As part of the loan process, SBA conducts a credit review. For home loans, SBA regulations limit home loans to \$200,000 for the repair or replacement of real estate and \$40,000 to repair or replace personal property. Subject to these maximums, loan amounts cannot exceed the verified uninsured disaster loss. Interest rates for the term of the loan are determined by formulas set by law and vary from disaster to disaster. Interest rates will not exceed 4%, and the maximum term is 30 years.

The table below shows how many home loans were applied for and approved by SBA for 2022 severe storms. The data show that of the HUD MIDs, Knott and Letcher Counties had the highest number of home loans approved.

Table 12. Total Home Loans Approved by SBA

County	Home Loans	County	Home Loan		
Breathitt	1,158	Letcher	1,524		
Casey		Lincoln			
Clay	386	Magoffin	115		
Cumberland		Martin	155		
Floyd	753	Owsley	39		
Harlan		Perry	1,097		
Johnson		Pike	572		
Knott	1,227	Powell			
Lee	22	Whitley	66		
Leslie	132	Wolfe			
	TOTAL	7,246			
Source: SBA Statistics for KY Declarations #17546 & #17547 (KY-00093/FEMA 4663)					

2.6 Social Equity, Fair Housing, and Civil Rights

2.6.1 Addressing Impediments to Accessible Housing

An impediment to fair housing choice is defined by HUD as any action, omission, or decision that restricts or has the effect of restricting the availability of housing choices to members of the protected classes. Discriminatory housing practices essentially deny equal access to or benefit of a housing opportunity. Section 109 of Title I of the Housing and Community Development Act of 1974 prohibits discrimination on the basis of race, color, national origin, sex, or religion in programs and activities receiving financial assistance from HUD's CDBG program. In addition, the affirmatively furthering fair housing (AFFH) goals include analyzing and eliminating housing discrimination,

Commonwealth of Kentucky 2022 Action Plan for Disaster Recovery



promoting fair housing choice for all persons, providing opportunities for inclusive patterns of housing occupancy, promoting housing that is structurally accessible, and fostering compliance with the nondiscrimination provisions of the Fair Housing Act.

The Commonwealth of Kentucky understands that access to fair housing correlates to access to affordable housing. DLG and the Kentucky Housing Corporation conducted a 2019 Analysis of Impediments to Fair Housing Choice that examined how a jurisdiction's laws, regulations, and administrative policies, procedures, and practices affect the location, availability, and accessibility of housing.²³ The study was also an assessment of conditions, both public and private, that affect fair housing choice.

The data utilized were primarily from the U.S. Census Bureau's American Community Survey for 2013–2017. Some of the study's results concluded that:

- Kentucky's rate of new housing (2%) has not kept pace with the national average (5%).
- Between 2010 and 2017, incomes have declined or stagnated for all racial/ethnic groups except those selecting multiracial and Other Race identities.
- By 2017, the State homeownership rate decreased slightly by 1.7 percentage points.
- Non-White households tend to be larger than White households and are in the rental market at higher rates.
- Even in the absence of discrimination, persons with disabilities often experience greater obstacles in securing affordable housing that is accessible due to the potential for lower wages and rates of employment.

²³ 2019 Analysis of Impediments to Fair Housing Choice, April 2020





Some of the barriers identified in the study that still exist and can prevent impacted communities from obtaining housing include:

- Inadequate or inaccessible housing exists for families with children, the elderly, refugees and immigrants, and individuals with disabilities.
- Emphasis on credit scores that negatively impacts minorities and protected classes.
- Appraisal processes that contribute to increased devaluation of minority neighborhoods.
- Education on homeownership and renters' rights often remains available only in English, such that persons with limited English proficiency (LEP) may encounter obstacles to fair housing by virtue of language and cultural barriers. Providing language access, will be essential to ensure that all citizens have the same opportunity.

FRANKLIN SHELBY BOURBON ROWAN JEFFERSON WAYNE ELLIOTT LAWRENC FAYETTE SPENCER ANDERSON BULLITT CLARK MENIFEE MORGAN LOGA MERCER MARTIN WASHINGTON MAGOFFIN MADISON DIN ESTILL GARRARD BOYLE LEE KENTUCKY LINGOLN JACKSON OWSLEY ROCKCASTL KNOTT HART BUCHANAN CLAY DICKENSON LAUREL PULASKI ADAIR LESLIE WISE METCALFE RUSSELL RREN RUSSELL KNOX WAYNE MCCREARY BELL CLINTON WASHINGT MONROE SCOTT LEE Data Source: All households US Census Bureau https://data.census.gov/map?q=S1602:+LIMITED+ENGLISH+SPEAKI Limited English Speaking NG+HOUSEHOLDS&g=050XX00US21025,21045,21051,21057,21071 ,21095,21115,21119,21129,21131,21133,21137,21153,21159,2118 Households 9,21193,21195,21197,21235,21237&tid=ACSST5Y2021.S1602&laye r=VT_2021_050_00_PY_D1&mode=thematic&loc=37.4238,-84.3725,z7.6036

Figure 2. Percent of LEP Residents, HUD and Grantee MID Areas



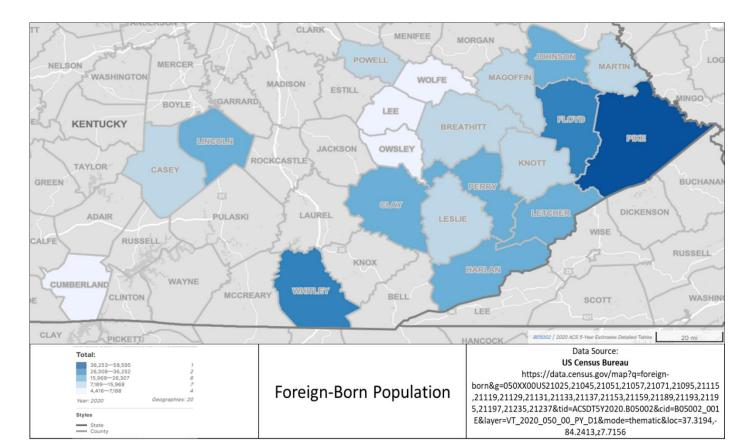


Figure 3. Foreign-Born Population, HUD and Grantee MID Areas

In accordance with federal and State laws, Kentucky defines the following characteristics as federally protected against housing discrimination: race, color, religion, sex, gender, national origin, familial status, and disability status. Through this funding, the Commonwealth will respond to the needs of impacted residents and communities, with a particular emphasis on vulnerable populations. Vulnerable populations are defined as a group or community whose circumstances present barriers to obtaining or understanding information or accessing resources. Vulnerable populations can include LEP persons, persons experiencing homelessness, elderly, persons with disabilities, victims of domestic violence, and public housing residents.

From the study results, DLG and its subrecipients will increase efforts in outreach and fair housing education to municipalities and institutions across Kentucky, focusing on the expansion and preservation of affordable housing across Kentucky, enforcement of design and construction standards, and updates to the Language Access Plan to ensure that LEP populations are made aware of housing opportunities. The combination of these efforts should address unmet recovery needs in impacted communities, reduce any unjustified discriminatory effects on vulnerable populations, and increase participation in Kentucky's housing and infrastructure programs.

DLG will ensure that the proposed housing programs not only address the disaster recovery needs of the community but are also consistent with the goals of AFFH and

Commonwealth of Kentucky 2022 Action Plan for Disaster Recovery



remove barriers to building inclusive communities. The Commonwealth will implement the following strategies to reduce barriers that individuals may face when enrolling in and accessing CDBG-DR assistance. These strategies will also prevent the CDBG-DR housing programs from having an unjust discriminatory effect on individuals with disabilities and racial and ethnic minorities in proportion to their communities' needs. The Commonwealth will:

- Provide a Housing Counseling and Legal Aid program. The program will provide
 funds to subrecipients to help guide housing applicants through the program
 implementation and complement the proposed housing activities. With outreach and
 promotion, DLG and subrecipients will ensure access for individuals with disabilities
 including but not limited to mobility, sensory, developmental, emotional, cognitive,
 and other impairments.
- Coordinate with the Kentucky Commission on Human Rights, Lexington Fair Housing Council, and other organizations (e.g., Bowling Green Human Rights Commission, Kentucky Housing Corporation) to address or eliminate any discriminatory practices against persons based on race, skin color, national origin, religion, sex, gender, gender identity, sexual orientation, disability, and familial status.
- Develop a network of points of contact for organizations and programs that serve minority, elderly, women, disabled persons, and ethnic groups and make sure that program information is given to these groups for dissemination beyond standard newspaper and public notice channels.
- Maximize choice within the community's total housing supply by ensuring that administrative practices do not have a discriminatory effect.
- Lessen racial, ethnic, and economic concentrations of housing by developing a nondiscrimination checklist to review policies, plans and actions, and documented reviews.
- Provide regular technical assistance to subrecipients who need support related to adhering to AFFH regulations and provide support to subrecipients who are struggling with a lack of outreach to their community.

As part of its ongoing effort to monitor subrecipients, DLG will determine if additional steps are needed to address fair housing requirements. DLG will evaluate whether subrecipients have (1) designated a fair housing and equal opportunity coordinator to be the prime liaison with DLG, (2) passed a fair housing resolution prior to release of grant funds, and (3) conducted one or more AFFH activities, depending on local conditions and needs to ensure that all citizens in the community are aware that AFFH is a priority (e.g., launched counseling services, provided assistance to fair housing groups).

If substantial efforts are not being made to support AFFH, DLG may determine that additional technical assistance to subrecipients is necessary or may provide more outreach to all residents in a community to ensure that housing needs are being addressed.

Program homeowners and renters will be informed that if they believe their rights may have been violated, they can <u>file a complaint with FHEO</u> by online submission, email, phone, or mail.

Commonwealth of Kentucky 2022 Action Plan for Disaster Recovery



HUD Form 903 Online Complaint
Atlanta Regional Office of FHEO
U.S. Department of Housing and Urban Development
Five Points Plaza
40 Marietta Street, 16th Floor
Atlanta, GA 30303-2806

Phone: 678-732-2493

Email: ComplaintsOffice04@hud.gov

2.6.1.1 The Use of Data to Make Funding Decisions to Advance Equity and Reduce Barriers

DLG is committed to using data, performance metrics, and qualitative and quantitative information to ensure programs help advance equity and reduce barriers. This section outlines DLG's analysis of impacts to vulnerable populations, ²⁴ including analysis of members of protected classes under fair housing and civil rights laws, racially and ethnically concentrated areas of poverty, socially vulnerable areas, and historically underserved communities. ²⁵

This information provides a foundation for understanding the additional needs of survivors and for ensuring programs are implemented equitably or in a manner that understands and addresses disparities and additional needs across race, ability, class, age, ethnicity, gender, and other characteristics.

²⁴ HUD defined vulnerable populations as: "A group or community whose circumstances present barriers to obtaining or understanding information or accessing resources."

²⁵ HUD defines underserved communities as: "Refers to populations sharing a particular characteristic,



2.6.1.2 <u>Underserved Communities</u>

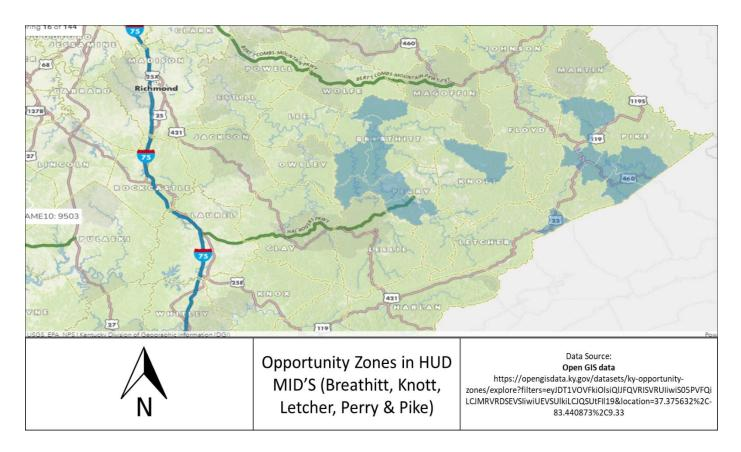
The Commonwealth has mapped the MID areas with the geographic boundaries of Opportunity Zones. These maps delineate areas that HUD has identified as underserved communities at the census tract level ("Opportunity Zones"). DLG has researched the diverse impacts from the two declared disasters across the Commonwealth, identifying disparate challenges both across communities and stemming from different hazards. DLG will use a more refined and focused method of data analysis, mapping, and examination of community data gathered through the Action Plan and the program-designed stakeholder consultation process to understand which neighborhoods and communities have been historically underserved. In this way, DLG can better identify and target unmet needs in underserved communities. The Commonwealth will also review other information that may indicate whether a community is underserved, including reviewing census tracts that were eligible for Opportunity Zone designation and areas eligible for New Market Tax Credits.

as well as geographic communities, that have been systematically denied a full opportunity to participate in aspects of economic, social, and civic life. Underserved communities that were economically distressed before the disaster include, but are not limited to, those areas that were designated as a Promise Zone,

Opportunity Zone, a Neighborhood Revitalization Strategy Area, a tribal area, or those areas that meet at least one of the distress criteria established for the designation of an investment area of Community Development Financial Institution at 12 CFR 1805.201(b)(3)(ii)(D)"



Figure 4. Opportunity Zones



2.6.1.3 Opportunity Zones

Opportunity Zones were created under the Tax Cuts and Jobs Act of 2017. They are low-income communities and certain neighboring areas that are first defined by population census tract, then nominated by states for the Opportunity Zone designation and certified by the U.S. Department of the Treasury. Their purpose is to spur economic growth and job creation in low-income communities while providing tax benefits to investors.²⁶

As demonstrated in the map above, the 2022 disaster-impacted areas that are either within or border Opportunity Zones fall in the following counties:

- Breathitt County
- Knott County
- Letcher County
- Perry County
- Pike County

²⁶ https://www.irs.gov/credits-deductions/businesses/opportunity-zones



2.6.1.4 Tribal Areas

Tribal lands representing seven American Indian Tribes are located within the impacted areas. They are the Cherokee Nation, the Chickasaw Nation, the Delaware Nation (Oklahoma), the Eastern Band of Cherokee Indians, the Eastern Shawnee Tribe of Oklahoma, the Osage Nation, and the Quapaw Tribe of Indians.²⁷

None of these seven tribes that are in or near the severe storm, flooding, landslides, or mudslide disaster areas have large reservations or tracts of native-owned lands or housing that sustained damage by the 2022 severe weather disasters. Rather, their enrolled tribal members live throughout the Commonwealth and nationally. The figure below, from the U.S. Geological Survey (USGS), shows that there are no defined tribal areas for the American Indian population in Kentucky.

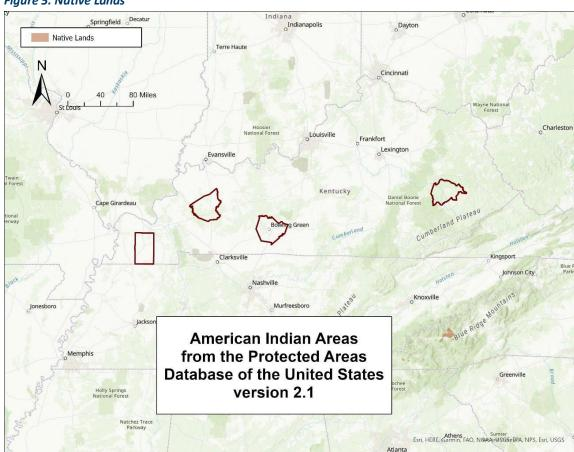


Figure 5. Native Lands

²⁷ HUD's Tribal Directory Assessment Tool (TDAT)



2.6.1.5 R/ECAPs

Racially/ethnically concentrated areas of poverty (R/ECAPs) are census tracts determined by HUD to have a non-White population of 50% or more and where more than 40% of the population live in poverty. There are no HUD MID areas that fall within a census tract that are identified as R/ECAP areas.

2.6.1.6 Social Vulnerability Index and Disadvantaged Communities

In 2021, President Joe Biden signed Executive Order 14008 "Tackling the Climate Crisis at Home and Abroad." The executive order states that "40 percent of the overall benefits" of federal investments from covered programs should flow to disadvantaged communities. ²⁸ This ensures that any federal funds directed toward climate mitigation and adaptation largely benefit historically underserved communities. One way that agencies and covered programs benefit disadvantaged communities is by identifying target populations with the CDC's Social Vulnerability Index (SVI).

The CDC's Agency for Toxic Substances and Disease Registry's (ATSDR) SVI ranks counties and census tracts on 15 social factors, including unemployment, minority status, and disability, and then further groups them into four related themes. The SVI ranking variables for the four themes include socioeconomic status, household composition and disability, minority status and language, and housing type and transportation. These indicators help support analysis of the relative vulnerability of a given census tract and help identify communities that will need continued support to recover following an emergency or natural disaster. Table 21 Census Tracts in MID Areas with SVI Percentile >0.90 shows the overall ranking, which is a percentile ranking that represents the proportion of tracts that are equal to or lower than a tract of interest in terms of social vulnerability. For example, a CDC/ATSDR SVI ranking of 0.60 signifies that 60% of tracts in the State or nation are less vulnerable than the tract of interest, and 40% of tracts in the Commonwealth or nation are more vulnerable.

The overall SVI percentile for census tracts in the MID areas is 0.56, indicating that 56% of tracts in the Commonwealth or nation are less vulnerable. The 4 census tracts with the highest SVI percentiles (above 0.90) are included in the table below. The county with census tracts having the highest overall SVI percentile is Pike County, with an overall SVI percentile of 0.9583 (see figure 6 for further details).

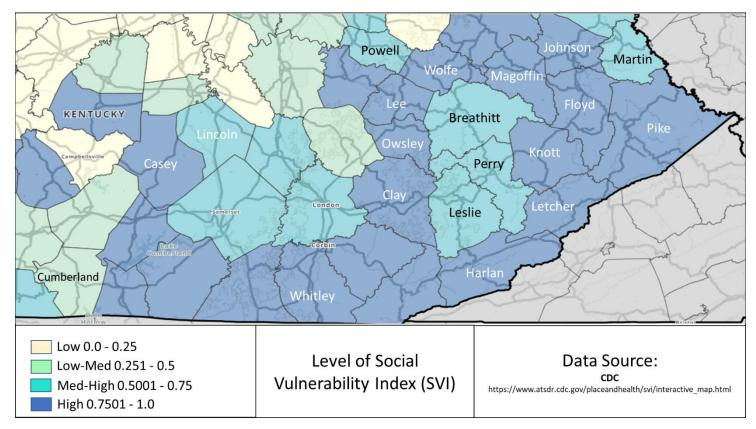
²⁸ https://www.whitehouse.gov/wp-content/uploads/2021/07/M-21-28.pdf



Table 13. Census Tracts in HUD MID Areas with SVI Percentile >0.90

Census Tract	County	Overall SVI Percentile	
Census Tract 21195931700	Pike	0.9583	
Census Tract 21119960300	Knott	0.9189	
Census Tract 21133950100	Letcher	0.9429	
Census Tract 21193970700	Perry	0.929	

Figure 6. Overall SVI Percentile in HUD and Grantee MID Areas





2.6.1.7 Race and Ethnicity

2.6.1.7.1 Black or African American Residents

The largest minority population group in the MID areas are residents who identify as Black or African American. The 2020 Decennial Census redistricting data, from the U.S. Census Bureau, indicates that 6.74% of residents in the MID areas identify as Black or African American. The MID area containing census tracts with the highest percentage of residents who identify as Black or African American is the 42101 ZIP code in Warren County. Census tract 112 in Warren County has the highest concentration of Black or African American residents within the MID area, with 1,685 residents (34.73%) identifying as Black or African American.

Using data with mapping, DLG can start to address the disproportionate impact of poverty on housing ownership and maintenance. Knowing which areas are impacted and have greater proportions of Black or African American residents will allow DLG and its subrecipients to target outreach for the CDBG-DR programs to ensure that residents in those areas are able to participate and receive the help they need. This will be a step forward in making sure that the programs do not have an unjustified discriminatory effect on or failure to benefit racial and ethnic minorities in proportion to their communities' needs.

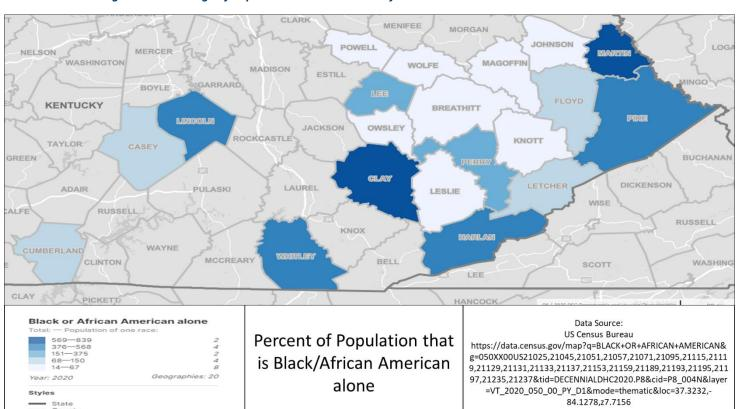


Figure 7. Percentage of Population That is Black or African American HUD and Grantee MID Areas



Table 14. Percentage of Population that is Black or African American, HUD MID Areas

County	Census Tract Number	Total Population (#)	White Alone (#)	White Alone (%)	Black or African America n Alone (#)	Black or African America n Alone (%)
Breathitt	9202	2,084	2,011	96.50%	73	3.50%
Breathitt	9203.01	2,162	2,138	98.88%	0	0.00%
Breathitt	9203.02	1,256	1,215	96.74%	21	1.67%
Breathitt	9205	1,702	1,628	95.65%	0	0.00%
Breathitt	9206	1,686	1,619	96.03%	34	2.02%
Breathitt	9207	2,089	2,068	98.99%	0	0.00%
Breathitt	9208	2,673	2,579	96.48%	15	0.56%
Knott	9601	2,374	2,364	99.59%	0	0.00%
Knott	9602	3,132	3,065	97.86%	0	0.00%
Knott	9603	3,753	3,601	95.95%	62	1.65%
Knott	9604	2,045	1,976	96.63%	12	0.59%
Knott	9605	3,202	3,079	96.16%	70	2.19%
Letcher	9501	2,719	2,467	90.73%	30	1.10%
Letcher	9502.01	2,606	2,606	100.00%	0	0.00%
Letcher	9502.02	1,910	1,854	97.07%	54	2.83%
Letcher	9503	1,515	1,515	100.00%	0	0.00%
Letcher	9504.01	2,913	2,882	96.88%	6	0.21%
Letcher	9504.03	2,066	2,026	98.06%	0	0.00%
Letcher	9504.04	2,758	2,707	98.15%	0	0.00%
Letcher	9505	989	894	90.39%	0	0.00%
Letcher	9506.01	1,991	1,988	99.84%	0	0.00%
Letcher	9506.02	2,317	2,299	99.22%	0	0.00%
Perry	9703	3,069	3,069	100.00%	0	0.00%
Perry	9704	3,932	3,679	93.57%	13	0.33%
Perry	9705.01	3,258	3,189	97.88%	16	0.49%
Perry	9705.02	2,146	1,999	93.15%	54	2.52%
Perry	9706.01	2,483	2,483	100.00%	0	0.00%
Perry	9706.02	2,561	2,160	84.34%	30	1.17%
Perry	9707	2,186	1,951	89.25%	185	8.46%
Perry	9708	2,653	2,525	95.18%	0	0.00%
Perry	9709	1,465	1,465	100.00%	0	0.00%
Perry	9710	4,668	4,468	100.00%	13	0.00%



County	Census Tract Number	Total Population (#)	White Alone (#)	White Alone (%)	Black or African Americ an Alone (#)	Black or African America n Alone (%)
Pike	9301	3,092	3,092	100.00%	0	0.00%
Pike	9302.01	3,400	3,334	98.06%	37	1.09%
Pike	9302.02	3,333	3,156	94.69%	0	0.00%
Pike	9303.01	1,612	1,447	89.76%	96	5.96%
Pike	9303.02	1,601	1,449	90.51%	64	4.00%
Pike	9304	2,846	2,693	94.62%	0	0.00%
Pike	9305	2,869	2,853	99.44%	0	0.00%
Pike	9306	3,757	3,573	95.10%	0	0.16%
Pike	9307	1,947	1,947	100.00%	0	0.00%
Pike	9308	2,385	2,385	100.00%	0	0.00%
Pike	9309	1,685	1,593	94.54%	54	3.20%
Pike	9310	2,289	2,274	99.34%	0	0.00%
Pike	9311.01	1,780	1,701	95.56%	0	0.00%
Pike	9311.02	2,066	2,066	100.00%	0	0.00%
Pike	9313	2,240	2,236	99.82%	0	0.00%
Pike	9314	2,585	2,443	94.51%	4	0.15%
Pike	9315	3,718	3,584	96.40%	0	0.00%
Pike	9316	1,415	1,343	94.91%	0	0.00%
Pike	9317	4,055	4,051	99.90%	4	0.10%
Pike	9318	3,668	3,498	95.37%	79	2.15%
Pike	9319	3,014	2,835	94.06%	142	4.71%
Source: U.S	S. Census Bui	reau's 2021 Ame	rican Comm	unity Survey 5-1	ear Estimate	S

2.6.1.7.2 Some Other Race

Another minority population group in the MID areas are residents who identify as "Some Other Race" according to the 2020 Decennial Census, from the U.S. Census Bureau. The 2020 Decennial Census redistricting data indicate there are a percentage of residents in the MID areas that identify as Some Other Race. Both Pike and Lincoln counties have the highest concentration of residents that identify as Some Other Race.

Using mapping data, DLG will ensure that outreach occurs in these areas and that programs do not have an unjustified discriminatory effect on or failure to benefit racial and ethnic minorities in proportion to their communities' needs.



Figure 8. Percent of Population Identifying as Some Other Race, HUD and Grantee MID Areas

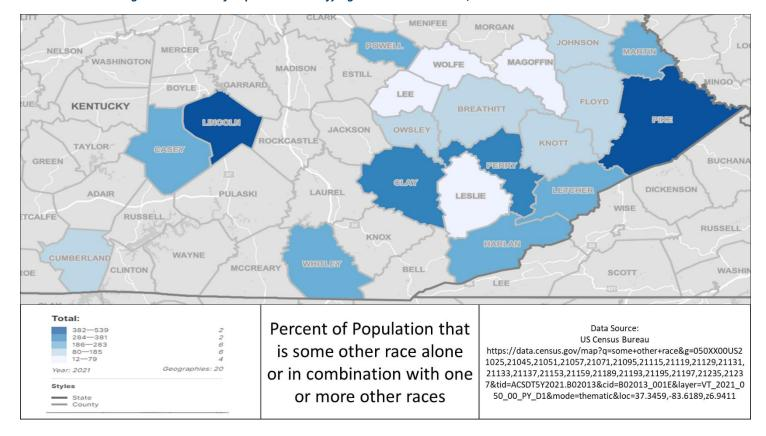
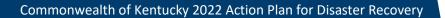




Table 15. Some Other Race, HUD MID Areas

County	Census Tract Number	Some Other Race (#)	Some Other Race (%)
Breathitt	9202	0	0.00%
Breathitt	9203.01	17	0.79%
Breathitt	9203.02	34	2.71%
Breathitt	9205	114	6.70%
Breathitt	9206	0	0.00%
Breathitt	9207	0	0.00%
Breathitt	9208	13	0.49%
Knott	9601	7	0.29%
Knott	9602	67	2.14%
Knott	9603	23	0.61%
Knott	9604	7	0.34%
Knott	9605	12	0.37%
Letcher	9501	113	4.16%
Letcher	9502.01	0	0.00%
Letcher	9502.02	0	0.00%
Letcher	9503	0	0.00%
Letcher	9504.01	0	0.00%
Letcher	9504.03	34	1.66%
Letcher	9504.04	0	0.00%
Letcher	9505	77	7.79%
Letcher	9506.01	0	0.00%
Letcher	9506.02	18	0.77%
Perry	9703	0	0.00%
Perry	9704	178	4.53%
Perry	9705.01	0	0.00%
Perry	9705.02	0	0.00%
Perry	9706.01	0	0.00%
Perry	9706.02	0	0.00%
Perry	9707	17	0.78%
Perry	9708	72	2.71%
Perry	9709	0	0.00%
Perry	9710	84	1.80%
Pike	9301	0	0.00%
Pike	9302.01	0	0.00%
Pike	9302.02	140	4.20%
Pike	9303.01	35	2.17%





County	Census Tract Number	Some Other Race (#)	Some Other Race (%)
Pike	9303.02	0	0.00%
Pike	9304	34	1.19%
Pike	9305	9	0.32%
Pike	9306	69	1.84%
Pike	9307	0	0.00%
Pike	9308	0	0.00%
Pike	9309	37	2.20%
Pike	9310	0	0.00%
Pike	9311.01	35	1.97%
Pike	9311.02	0	0.00%
Pike	9312	19	0.53%
Pike	9313	0	0.00%
Pike	9314	34	1.32%
Pike	9315	0	0.00%
Pike	9316	53	3.75%
Pike	9317	0	0.00%
Pike	9318	37	1.01%
Pike	9319	37	1.23%
Source: U.	S. Census Bureau's 2021 Am	erican Community Survey 5	-Year Estimates



2.6.1.7.3 Hispanic or Latino

The U.S. Census Bureau's 2020 Decennial Census redistricting data indicate that 4.53% of residents in the MID areas identify as Hispanic or Latino. The MID area containing the census tract with the highest percentage of residents who identify as Hispanic or Latino is the 9205 census tract in Breathitt County with a 6.70%. The second highest census tract is in Pike County, census tract 9302.02 with 6.48%.

Using mapping data, DLG will ensure that outreach occurs in these areas and that programs do not have an unjustified discriminatory effect on or failure to benefit racial and ethnic minorities in proportion to their communities' needs.

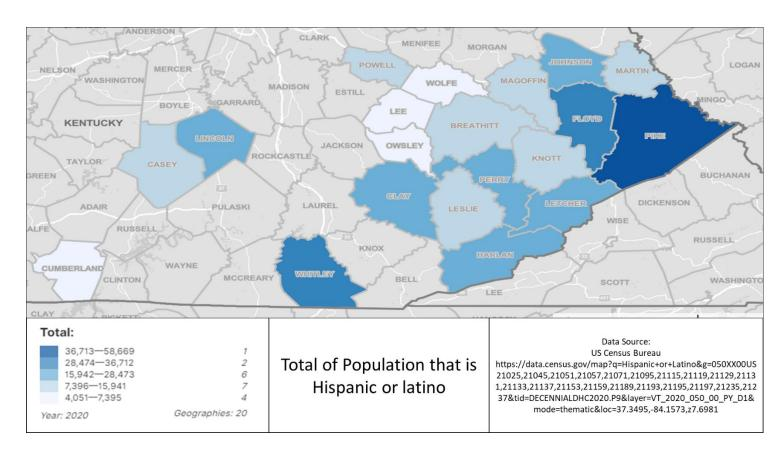



Figure 9. Percentage of Population That is Hispanic or Latino, HUD and Grantee MID Areas



Table 16. Percentage of Population That is Hispanic or Latino, HUD MID Areas

County	Census Tract Number	Total (#)	Hispanic or Latino (#)	Hispanic or Latino (%)	Not Hispanic or Latino (#)	Not Hispanic or Latino (%)
Breathitt	9202	2,084	0	0.00%	2,084	100.00%
Breathitt	9203.01	2,162	32	1.48%	2,130	98.52%
Breathitt	9203.02	1,256	0	0.00%	1,256	100.00%
Breathitt	9205	1,702	114	6.70%	1,588	93.30%
Breathitt	9206	1,686	0	0.00%	1,686	100.00%
Breathitt	9207	2,089	0	0.00%	2,089	100.00%
Breathitt	9208	2,673	0	0.00%	2,673	100.00%
Knott	9601	2,374	41	1.73%	2,333	98.27%
Knott	9602	3,132	43	1.37%	3,089	98.63%
Knott	9603	3,753	47	1.25%	3,706	98.75%
Knott	9604	2,045	0	0.00%	2,045	100.00%
Knott	9605	3,202	12	0.37%	3,190	99.63%
Letcher	9501	2,719	63	2.32%	2,656	97.68%
Letcher	9502.01	2,606	0	0.00%	2,606	100.00%
Letcher	9502.02	1,910	0	0.00%	1,910	100.00%
Letcher	9503	1,515	6	0.40%	1,509	99.60%
Letcher	9504.01	2,913	0	0.00%	2,913	100.00%
Letcher	9504.03	2,066	57	2.76%	2,009	97.24%
Letcher	9504.04	2,758	56	2.03%	2,702	97.97%
Letcher	9505	989	0	0.00%	989	100.00%
Letcher	9506.01	1,991	2	0.10%	1,989	99.90%
Letcher	9506.02	2,317	17	0.73%	2,300	99.27%
Perry	9703	3,069	0	0.00%	3,069	100.00%
Perry	9704	3,932	5	0.13%	3,927	99.87%
Perry	9705.01	3,258	130	3.99%	3,128	96.01%
Perry	9705.02	2,146	0	0.00%	2,146	100.00%
Perry	9706.01	2,483	0	0.00%	2,483	100.00%
Perry	9706.02	2,561	0	0.00%	2,561	100.00%
Perry	9707	2,186	17	0.78%	2,169	99.22%
Perry	9708	2,653	72	2.71%	2,581	97.29%
Perry	9709	1,465	15	1.02%	1,450	98.98%
Perry	9710	4,668	78	1.67%	4,590	98.33%
Pike	9301	3,092	48	1.55%	3,044	98.45%
Pike	9302.01	3,400	0	0.00%	3,400	100.00%
Pike	9302.02	3,333	216	6.48%	3,117	93.52%
Pike	9303.01	1,612	36	2.23%	1,576	97.77%





County	Census Tract Number	Total (#)	Hispanic or Latino (#)	Hispanic or Latino (%)	Not Hispanic or Latino (#)	Not Hispanic or Latino (%)
Pike	9303.02	1,601	29	1.81%	1,572	98.19%
Pike	9304	2,846	12	0.42%	2,834	99.58%
Pike	9305	2,869	9	0.31%	2,860	99.69%



County	Census Tract Number	Total (#)	Hispanic or Latino (#)	Hispanic or Latino (%)	Not Hispanic or Latino (#)	Not Hispanic or Latino (%)
Pike	9306	3,757	0	0.00%	3,757	100.00%
Pike	9307	1,947	0	0.00%	1,947	100.00%
Pike	9308	2,385	0	0.00%	2,385	100.00%
Pike	9309	1,685	12	0.71%	1,673	99.29%
Pike	9310	2,289	0	0.00%	2,289	100.00%
Pike	9311.01	1,780	14	0.79%	1,766	99.21%
Pike	9311.02	2,066	0	0.00%	2,066	100.00%
Pike	9312	3,557	15	0.42%	3,542	99.58%
Pike	9313	2,240	9	0.40%	2,231	99.60%
Pike	9314	2,585	34	1.32%	2,551	98.68%
Pike	9315	3,718	33	0.89%	3,685	99.11%
Pike	9316	1,415	0	0.00%	1,415	100.00%
Pike	9317	4,055	77	1.90%	3,978	98.10%
Pike	9318	3,668	25	0.68%	3,643	99.32%
Pike	9319	3,014	4	0.13%	3,010	99.87%
Source: U.S.	Census Bure	au's 2021 Am	erican Commu	inity Survey 5-	Year Estimate	S

2.6.1.7.4 Poverty and LMI Status

2.6.1.7.4.1 Poverty

Data from the U.S. Census Bureau's 2020 American Community Survey indicate that 25.96% of residents in the HUD MID areas are below the federal poverty level. The county within the MID area with the highest percentage of residents living in poverty is Breathitt County, where 4,184 residents (30.65%) have incomes below the federal poverty level. The county with the greatest number of residents living in poverty is Perry County, with 1,430 residents (31.1% of the county's population) living in poverty.

DLG is required to meet LMI requirements, meaning that programs need to serve primarily persons who are classified as LMI. The maps below are helpful in determining how DLG and subrecipients can address remaining unmet needs and target funds to ensure that people who lack resources are provided the opportunity to recover.





Table 17. Percentage of Population Living in Poverty

County	Census Tract Number	Total (#)	Below Poverty Level (#)	Below Poverty Level (%)
Breathitt	9202	2,084	601	29.1%
Breathitt	9203.01	2,162	589	28.5%
Breathitt	9203.02	1,256	352	29.2%
Breathitt	9205	1,702	491	28.8%
Breathitt	9206	1,686	729	44.6%
Breathitt	9207	2,089	758	36.3%
Breathitt	9208	2,673	664	25.5%
Knott	9601	2,374	722	30.7%
Knott	9602	3,132	699	22.5%
Knott	9603	3,753	869	27.6%
Knott	9604	2,045	763	37.3%
Knott	9605	3,202	1,038	32.5%
Letcher	9501	2,719	1,081	39.8%
Letcher	9502.01	2,606	900	34.5%
Letcher	9502.02	1,910	392	21.0%
Letcher	9503	1,515	570	37.6%
Letcher	9504.01	2,913	828	29.6%
Letcher	9504.03	2,066	474	22.9%
Letcher	9504.04	2,758	967	36.1%
Letcher	9505	989	249	25.2%
Letcher	9506.01	1,991	623	32.0%
Letcher	9506.02	2,317	589	26.9%
Perry	9703	3,069	267	8.7%
Perry	9704	3,932	619	17.5%
Perry	9705.01	3,258	777	24.4%
Perry	9705.02	2,146	459	23.4%
Perry	9706.01	2,483	387	15.6%
Perry	9706.02	2,561	724	28.7%
Perry	9707	2,186	630	28.8%
Perry	9708	2,653	355	13.7%
Perry	9709	1,465	292	20.2%
Perry	9710	4,668	1,430	31.1%
Pike	9301	3,092	842	27.5%
Pike	9302.01	3,400	861	25.6%
Pike	9302.02	3,333	1,308	39.3%
Pike	9303.01	1,612	329	26.2%





County	Census Tract Number	Total (#)	Below Poverty Level (#)	Below Poverty Level (%)
Pike	9303.02	1,601	461	39.9%
Pike	9304	2,846	494	17.4%
Pike	9305	2,869	376	13.1%
Pike	9306	3,757	904	24.7%
Pike	9307	1,947	299	15.4%
Pike	9308	2,385	676	28.3%
Pike	9309	1,685	381	22.8%
Pike	9310	2,289	571	24.9%
Pike	9311.01	1,780	532	29.9%
Pike	9311.02	2,066	485	23.5%
Pike	9312	3,557	1,163	32.7%
Pike	9313	2,240	518	23.1%
Pike	9314	2,585	411	16.0%
Pike	9315	3,718	807	21.7%
Pike	9316	1,415	198	14.0%
Pike	9317	4,055	881	22.2%
Pike	9318	3,668	1,206	33.0%
Pike	9319	3,014	1,052	35.9%
Source: U.S. Cens	sus Bureau's 2021 A	merican Community	y Survey 5-Year Est	imates

2.6.1.7.5 Familial Status

2.6.1.7.5.1 Household Composition

Families need an income equal to about twice the federal poverty threshold to meet the most basic needs, and many households are one financial emergency away from taking on costly credit card debt. The more children in a family, the more income is needed. Looking at data on households with children can be a proxy for highlighting areas of potential economic insecurity if there is an economic downturn and median household incomes fall. Using available data from the U.S. Census Bureau's 2020 American Community Survey, the number of households with one or more children is dispersed across Kentucky but slightly overrepresented in eastern Kentucky (see Figure 31).



Figure 10. Households With One or More People Under 18, HUD and Grantee MID Areas

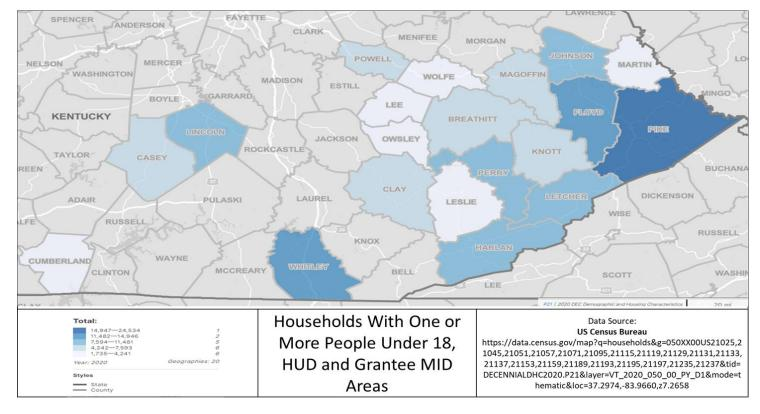




Table 18. Same- and Opposite Sex Partners in MID Areas

Same- and opposite-sex partners	Breathitt Co.	Knott Co.	Letcher Co.	Perry Co.	Pike Co.
Opposite-sex spouse	2,504	2,522	4,091	5,190	11,936
Same-sex spouse	34	15	87	17	21
Opposite-sex unmarried partner	201	254	413	923	1,052
Same-sex unmarried partner	7	14	70	27	96

Source: U.S. Census Bureau's 2021 American Community Survey 5-Year Estimates

Table 19. Religious Diversity in Kentucky

MID Areas	% of White Christians	% of Hispanic Protestants	% of Black Protestants	% of Religiously Unaffiliated					
Breathitt County	73%	0%	2%	22%					
Casey County	82%	0%	1%	14%					
Clay County	76%	0%	4%	18%					
Cumberland Co.	76%	1%	2%	19%					
Floyd County	75%	0%	2%	20%					
Harlan County	76%	0%	3%	17%					
Johnson County	74%	1%	2%	21%					
Knott County	74%	0%	1%	24%					
Lee County	74%	0%	2%	20%					
Leslie County	78%	0%	1%	18%					
Letcher County	77%	1%	1%	18%					
Lincoln County	77%	0%	3%	17%					
Magoffin County	75%	0%	2%	22%					
Martin County	75%	0%	4%	19%					
Owsley County	78%	0%	4%	14%					
Perry County	68%	0%	2%	28%					
Pike County	77%	0%	2%	17%					
Powell County	73%	0%	1%	22%					
Whitley County	72%	1%	2%	21%					
Wolfe County	73%	0%	1%	22%					
Source: PRRI 20	Source: PRRI 2020 Census of American Religion								



2.6.1.7.6 Environmental Justice

EPA's environmental justice screening and mapping tool provides EPA with a nationally consistent dataset and approach for combining environmental and demographic indicators. The EJScreen evaluates 12 environmental and seven demographic indicators and consolidates the two indicators into 12 environmental justice (EJ) indicators. Each EJ index combines demographic indicators with a single environmental indicator.

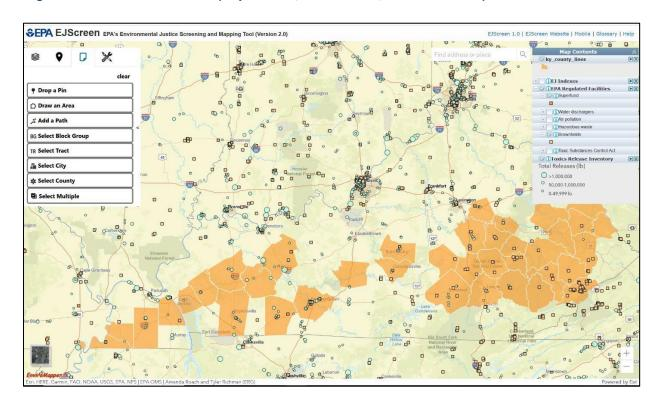
Figure 32 shows where the superfund, brownfield, and toxic release sites are in the Commonwealth. Eastern Kentucky has primarily superfund and brownfield sites, and western Kentucky has mostly sites that release toxic chemicals.

- Superfunds: Contaminated sites due to hazardous waste being dumped, left out in the open, or otherwise improperly managed. These sites include manufacturing facilities, processing plants, landfills, and mining sites.
- Brownfields: Properties for which expansion, redevelopment, or reuse may be complicated by the presence or potential presence of a hazardous substance, pollutant, or contaminant.
- Toxic Releases: Sites that release toxic chemicals into the environment or sites otherwise managed as waste by certain industrial and federal facilities.

Using the scoring criteria, DLG will evaluate scope in the applications to consider the specific location of projects and plan accordingly for the specific hazards and natural features that would affect impacted and vulnerable populations. For the housing programs, DLG will aim to mitigate the negative impact of sites by limiting the proximity of new housing to these sites and informing homeowners or renters about proximity to sites. DLG may also work with the Superfund Branch of the Kentucky Energy and Environmental Cabinet to assist with the management of specific sites, providing oversight and working with contractors on remediation of properties.



Figure 11. EPA's EJ Concerns (Superfunds, Brownfields, Toxic Releases) for MID Areas





2.6.1.8 Statewide Demographics and Disaster-Impacted Populations

The table below demonstrates that in the MID areas, Black or African American individuals represent 7% of the total population, Hispanic or Latino individuals represent 6% of the total population, and minorities represent 15% of the population. This information allows Kentucky to design programs that help minority populations overcome barriers that may exclude them from housing opportunities.

Table 20. Race and Ethnicity

Demographic	State Estimates	State Percentage	Disaster Declaration Estimates	Disaster Declaration Percentage	MID Estimates	MID Percentage
Total Population	4,505,836	100.00%	389,847	100.00%	136,659	100.00%
Single Race	4,260,996	94.57%	379,430	97.33%	133,057	97.36%
White or Caucasian	3,711,254	86.25%	370,324	94.99%	130,579	95.55%
Minority	613,647	13.75%		12.16%	34,374	15.22%
Black or African American	362,417	8.10%	5,147	1.32%	1,087	0.79%
American Indian and/or Alaska Native	12,801	0.19%	667	0.17%	192	0.14%
Asian	74,426	1.53%	1,450	0.37%	742	0.54%
Native Hawaiian and Other Pacific Islander	3,681	0.07%	82	0.02%	27	0.29%
Some Other Race	96,417	1.08%	1,760	0.45%	430	0.02%
Two or More Races	244,840	2.80%	10,417	2.67%	3,602	2.63%
Hispanic or Latino	207,854	4.66%	61,577	4.30%	13,433	5.95%
Source: 2020 Dec	cennial Censu	s redistrictina d	data			

Source: 2020 Decennial Census redistricting data



The table below shows the number of children and seniors living in the disaster-impacted counties. There are more than 50,000 children under the age of 18 and more than 30,000 seniors living in MID areas.

Table 21. Age and Sex

Demographic	State Estimates	State Percentage	Disaster Declaration Estimates	Disaster Declaration Percentage	MID Estimates	MID Percentage
Total Population	4,494,141	100.00%	1,432,689	100.00%	123,625	100.00%
Under Age 5	270,859	6.0%	72,160	5.04%	6,835	5.52%
Under Age 18	1,021,909	22.7%	316,104	22.06%	26,684	21.58%
Age 65 & Over	734,851	16.4%	235,922	16.47%	22,685	18.35%
Male	2,223,783	49.48%	706,645	49.32%	110,719	49.03%
Female	2,270,358	50.52%	726,044	50.68%	115,088	50.97%
Source: U.S. Ce	ensus Bureau	ı's 2021 Ameri	can Communi	ty Survey 5-Ye	ear Estimates	s

The table below illustrates the number and percentages of socially vulnerable persons living in MID areas within the disaster-declared counties. People with disabilities represent 17.7% of the population, single-parent households represent 45.2% of the population, and foreign-born residents represent 4% of the population. The data inform the design of programs to make communities more resilient for any future disasters. Table 22 below also shows that the MID counties contain a higher percentage of persons with disabilities compared to the overall state percentage.

Tables 22 and 23. Social Vulnerability and Protected Classes

Demographic	State Estimates	State Percentage	Disaster Declaration Estimates	Disaster Declaration Percentage	MID Estimates	MID Percentage
Total Households	1,785,682	100.00%	153,763	100.00%	59,697	100.00%6
Persons with Disabilities	798,678	17.7%	267,832	18.69%	38,227	16.93%
Single-Parent Households	807,128	45.2%	38,502	6.42%	6,187	7.15%
Foreign-Born	180,492	4.00%	1,126	0.85%	1,126	0.85%
Source: U.S. Cen	sus Bureau's	American Cor	mmunity Survey 5-	Year Estimates ((2019 and 202	20)



Protected Class Characteristic	Statewide Estimates	State Percentage
Gender		
Cisgender male	315,190	39.4%
Cisgender female	397,455	49.7%
Transgender	67,137	8.4%
None of these	18,633	2.3%
Did not report	1,674	0.2%
Sexual Orientation		
Gay or lesbian	18,704	2.3%
Straight	642,452	80.3%
Bisexual	112,867	14.1%
Something else	18,534	2.3%
I don't know	7,531	0.9%
Source: US Census Bureau Week 48 F	Household Pulse Survey	

The table above provides additional data on the breakdown of additional protected class characteristics in The Commonwealth of Kentucky. DLG will use the information gathered to ensure that all programs, materials, and outreach is designed in a manner that benefits protected groups.

2.6.1.9 Education Demographics

The table below illustrates the educational levels for individuals aged 25 and older in the disaster-declared counties. In these counties, roughly 26% of individuals 25 and older have a high school graduate or equivalent education, and approximately 16% have some college education but no degree. More than 35% have an associate's degree or higher living in MID areas compared to 29% of individuals with a bachelor's degree or higher within the State.

Table 23. Education Demographics

Education (population age 25 and older)	State Estimates	State Percentage	Disaster Declaration Estimates	Disaster Declaration Percentage	MID Estimates	MID Percentage
High School Graduate or Equivalent	1,007,954	87.99%	105,291	36.84%	37,929	36.7%
Some College, No Degree	594,071	19.30%	43,261	15.14%	16,058	15.54%
Associate's Degree	275,708	8.96%	13,934	4.87%	5,556	5.38%
Bachelor's Degree or Higher	830,414	26.98%	30,653	10.73%	12,207	11.81%
Source: U.S. Census B	Source: U.S. Census Bureau's American Community Survey 1-Year Estimate (2021)					

2.6.1.10 Income Demographics

The table below shows a comparison of the median household income and the per capita income (mean income calculated for all individuals in a specific area), demonstrating that more than 200,000 persons living in the disaster-declared counties have incomes below the poverty level. Persons living in poverty have a difficult time

finding affordable housing that meets the needs of their families and tend to live on meager means. The proposed programs prioritize low-income persons to improve their access to affordable housing.

Table 24. Income

Income/Economic Demographics	Statewide	Counties Impacted by Disaster	MID Areas
Median Household Income	\$55,454	\$35,822	\$36,121.40
Per Capita Income	\$30,634	\$25,099	\$21,440.20
Persons With Income Below the Poverty Level in the Past 12 Months	744,531	227,143	46,031
Source: U.S. Census Bureau's Americ	can Community	Survey 5-Year Estimate	es (2021)

2.6.1.11 LMI Analysis - Statewide

Table 25 and Table 26 below illustrate the number of LMI persons living in disaster- and non disaster-impacted counties. The information will inform how funds are used to benefit LMI households through the housing, infrastructure, and planning programs.

Table 25. Statewide LMI

	Total LMI Persons	Total Population	Percentage of LMI	
Statewide	1,813,568	4,512,310	42.50%	
Breathitt County	7,405	13,351	55.90%	
Knott County	4,440	13,874	32.0%	
Letcher County	6,080	20,893	29.1%	
Perry County	8,181	27,361	29.9%	
Pike County	16,942	56,286	30.1%	
Source: U.S. Census Bureau's American Community Survey 5-Year Estimates (2015–2019)				



2.6.1.12 LMI Analysis – Federally Declared Disaster Areas

Table 26. LMI by County (HUD and Grantee MID Areas)

County	Non-MID Total LMI Persons	Non-MID Total Population	Non-MID Percentage LMI	MID Total LMI Persons	MID Total Population	MID Percentage LMI
		HUD a	nd Grantee M	IIDs		
Breathitt	_	_	-	7,405	13,250	55.89%
Knott	_	_	_	7,375	15,350	48.05%
Letcher	-	-	-	10,730	23,420	45.82%
Perry	_	_	_	12,145	27,345	44.41%
Pike	-	-	-	26,930	62,295	43.23%
		Other I	mpacted Cour	nties		
Casey	6,890	15,580	44.22%	_	_	_
Clay	11,395	19,535	58.33	_	-	-
Cumberland	3,210	6,715	47.8%	_	_	_
Floyd	18,645	37,785	49.34%	_	-	-
Harlan	15,005	27,710	54.15%	_	-	_
Johnson	9,905	22,830	43.39%	_	_	_
Lee	3,515	6,275	56.02%	_	-	_
Leslie	5,265	10,750	48.98%	_	_	_
Lincoln	10,674	24,275	43.97%	_	_	_
Magoffin	6,715	12,830	52.34%	_	_	_
Martin	5,725	11,115	51.51%	_	-	_
Owsley	2,290	4,530	50.55%	_	_	_
Powell	5,680	12,225	46.46%	-	_	_
Whitley	15,580	34,110	45.68	_	_	_
Wolfe	4,415	7,140	61.83%	-	_	_
Source: U.S. C	Source: U.S. Census Bureau's American Community Survey 5-Year Estimates (2011–2015)					

2.6.1.13 Manufactured Housing Units Impacted by Disaster

The table below shows the manufactured home inventory for the disaster-impacted HUD and grantee-identified MID counties. Several of the MID counties, such as Breathitt, Floyd, Graves, and Hopkins, have more than 100 manufactured homes units and have substantial remaining unmet needs.



Table 27. Manufactured Housing Units Impacted

Disaster	County/ Municipality	Number of Units	Percent of Total Units in County/Municipality	Remaining Unmet Need
DR-4663	Breathitt	2,119	38.5%	\$15,398,555.36
DR-4663	Casey	1,394	23.8%	-
DR-4663	Clay	1,837	26.2%	\$480,527.37
DR-4663	Cumberland	451	18.4%	-
DR-4663	Floyd	4,153	29.6%	\$419,031.49
DR-4663	Harlan	2,076	20.0%	-
DR-4663	Johnson	2,101	25.%	-
DR-4663	Knott	1,917	35.1%	\$3,311,356.94
DR-4663	Lee	562	21.5%	\$13,168.19
DR-4663	Leslie	1,012	27.4%	-
DR-4663	Letcher	2,358	28.1%	\$4,952,830.92
DR-4663	Lincoln	1,723	18.1%	-
DR-4663	Magoffin	2,001	44.2%	\$52,534.13
DR-4663	Martin	1,084	29.8%	\$67,787.76
DR-4663	Owsley	311	21.3%	\$102,778.85
DR-4663	Perry	3,262	29.0%	\$7,890,904.26
DR-4663	Pike	8,475	35.5%	-
DR-4663	Powell	1,036	22.2%	-
DR-4663	Whitley	2,795	21.9%	\$8,119.04
DR-4663	Wolfe	612	24.8%	-

Source: FEMA IA data, ACS data (S2504) – Physical Housing Characteristics for Occupied Housing Units

2.6.1.14 SNAP and D-SNAP Applicants Impacted by the Disaster

The SNAP program offers food benefits to low-income individuals and families. When a disaster occurs, individuals and families may be eligible for additional nutrition assistance through the Disaster Supplemental Nutrition Assistance Program (D-SNAP). The table below shows that in the disaster-declared counties, more than 4,000 households received additional food benefits



Table 28. SNAP and D-SNAP Applicants Impacted

County	SNAP Househol ds Impacted	SNAP Individu als Impacte d	Households Issued D- SNAP Benefits	Individuals Issued D- SNAP Benefits
Breathitt	1,952	3,880	566	1,299
Clay	2,976	6,154	61	161
Floyd	4,254	8,991	359	891
Knott	1,838	3,800	827	1,952
Lee	823	1,865	0	0
Leslie	1,228	2,572	65	159
Letcher	2,439	4,971	1,355	3,327
Magoffin	1,624	3,417	17	25
Martin	1,272	2,618	9	19
Owsley	802	1,536	11	20
Perry	3,342	6,943	767	1,958
Pike	5,818	11,595	247	605
Whitley	3,747	8,345	5	16
TOTAL	32,115	66,687	4,2 89	10,432
Source: Cabinet for	Health & Family Se	ervices; Data from	July 2022	

2.6.1.15 <u>Limited English Proficiency Breakdown</u>

<u>Tables 34</u> and <u>35</u> show the languages spoken by LEP persons who are living in the disaster-declared HUD MID counties; Spanish-speaking persons represent the highest percentage. The State uses this information for its Citizen Participation Plan and will consider it in the implementation of its recovery programs to ensure that any language barrier is removed. Public information is translated into Spanish, and interpreters are available to assist with communication. For all other languages, translation and interpreters will be made available as needed.



Table 29. Breakdown of LEP Persons

County	Estimate of Persons Who Speak English Less Than "Very Well"	Percentage of Persons Who Speak English Less Than "Very Well"	
Breathitt	58	0.50%	
Knott	50	0.40%	
Letcher	72	0.30%	
Perry	192	0.70%	
Pike 232 0.40%			
Source: U.S. Census Bureau's American Community Survey 5-Year Estimates (2014–2018)			

2.6.1.16 Languages Spoken Within the State

Table 30. Languages Spoken Within the State

County	Languages Spoken	Estimate Number Population	Percentage of Population
Breathitt	Speak only English	12,707	99.0%
	Speak Spanish	34	0.3%
	Speak other Indo-European languages	29	0.2%
	Speak Asian and Pacific Island languages	49	0.4%
	Speak other languages	12	0.1%
Casey	Speak only English	14,080	95.0%
	Speak Spanish	193	1.3%
	Speak other Indo-European languages	517	3.5%
	Speak Asian and Pacific Island languages	10	0.1%
	Speak other languages	24	0.2%
Clay	Speak only English	19,125	99.2%
	Speak Spanish	123	0.6%
	Speak other Indo-European languages	24	0.1%
	Speak Asian and Pacific Island languages	0	0.0%
	Speak other languages	0	0.0%
Cumberland	Speak only English	5,335	94.2%
	Speak Spanish	160	2.8%



County	Languages Spoken	Estimate Number Population	Percentage of Population
	Speak other Indo-European languages	167	2.9%
	Speak Asian and Pacific Island languages	0	0.0%
	Speak other languages	0	0.0%
Floyd	Speak only English	33,808	99.3%
	Speak Spanish	34	0.1%
	Speak other Indo-European languages	102	0.3%
	Speak Asian and Pacific Island languages	90	0.3%
	Speak other languages	23	0.1%
Harlan	Speak only English	25,028	98.9%
	Speak Spanish	93	0.4%
	Speak other Indo-European languages	77	0.3%
	Speak Asian and Pacific Island languages	96	0.4%
	Speak other languages	0	0.0%
Johnson	Speak only English	21,160	98.2%
	Speak Spanish	130	0.6%
	Speak other Indo-European languages	170	0.8%
	Speak Asian and Pacific Island languages	74	0.1%
	Speak other languages	19	0.1%
Knott	Speak only English	13,626	99.0%
	Speak Spanish	79	0.6%
	Speak other Indo-European languages	5	0.0%
	Speak Asian and Pacific Island languages	30	0.2%
	Speak other languages	17	0.1%
Lee	Speak only English	6,816	99.0%
	Speak Spanish	38	0.6%
	Speak other Indo-European languages	34	0.5%
	Speak Asian and Pacific Island languages	0	0.0%
	Speak other languages	0	0.0%
Leslie	Speak only English	9,954	99.0%
	Speak Spanish	48	0.5%
	Speak other Indo-European languages	16	0.2%
	Speak Asian and Pacific Island languages	32	0.3%
	Speak other languages	0	0.00%



		Father to Newstree	Demonstrate
County	Languages Spoken	Estimate Number Population	Percentage of Population
Letcher	Speak only English	20,302	98.5%
	Speak Spanish	168	0.8%
	Speak other Indo-European languages	104	0.5%
	Speak Asian and Pacific Island languages	28	0.1%
	Speak other languages	0	0.0%
Lincoln	Speak only English	21,977	96.7%
	Speak Spanish	237	1.0%
	Speak other Indo-European languages	518	2.3%
	Speak Asian and Pacific Island languages	1	0.0%
	Speak other languages	0	0.0%
Magoffin	Speak only English	10,947	98.7%
	Speak Spanish	87	0.8%
	Speak other Indo-European languages	4	0.0%
	Speak Asian and Pacific Island languages	52	0.5%
	Speak other languages	0	0.0%
Martin	Speak only English	10,633	98.0%
	Speak Spanish	154	1.4%
	Speak other Indo-European languages	22	0.2%
	Speak Asian and Pacific Island languages	9	0.1%
	Speak other languages	29	0.3%
Owsley	Speak only English	3,826	100.0%
	Speak Spanish	0	0.0%
	Speak other Indo-European languages	0	0.0%
	Speak Asian and Pacific Island languages	0	0.0%
	Speak other languages	0	0.0%
Perry	Speak only English	25,802	96.8%
	Speak Spanish	316	1.2%
	Speak other Indo-European languages	24	0.1%
	Speak Asian and Pacific Island languages	323	1.2%
	Speak other languages	198	0.7%
Pike	Speak only English	55,235	99.0%
	Speak Spanish	186	0.3%





County	Languages Spoken	Estimate Number Population	Percentage of Population
	Speak other Indo-European languages	144	0.3%
	Speak Asian and Pacific Island languages	180	0.3%
	Speak other languages	23	0.0%
Powell	Speak only English	11,866	97.6%
	Speak Spanish	184	1.5%
	Speak other Indo-European languages	15	0.1%
	Speak Asian and Pacific Island languages	50	0.4%
	Speak other languages	38	0.3%
Whitley	Speak only English	33,557	98.8%
	Speak Spanish	118	0.3%
	Speak other Indo-European languages	213	0.6%
	Speak Asian and Pacific Island languages	64	0.2%
	Speak other languages	20	0.1%
Wolfe	Speak only English	6,111	97.6%
	Speak Spanish	93	1.5%
	Speak other Indo-European languages	13	0.2%
	Speak Asian and Pacific Island languages	42	0.7%
	Speak other languages		0.0%
Source: U.S. Ce	ensus Bureau's 2021 American Community Surve	ey 5-Year Estimates	

2.6.1.17 Affected Continuum of Care Entities

Tables 31, 32, and 33 illustrate the number of persons experiencing homelessness by Continuum of Care regions and county. This information is used to effectively target nontraditional outreach methods to ensure persons experiencing homelessness are connected to the right resources for recovery.

Table 31. Affected Continuum of Care Entities

CoC Number	CoC Entity	Impacted County	Homeless Count
KY-500	KY-500 Kentucky Balance of State CoC	Breathitt	0
KY-500	KY-500 Kentucky Balance of State CoC	Casey	0
KY-500	KY-500 Kentucky Balance of State CoC	Clay	1
KY-500	KY-500 Kentucky Balance of State CoC	Cumberland	108
KY-500	KY-500 Kentucky Balance of State CoC	Floyd	13
KY-500	KY-500 Kentucky Balance of State CoC	Harlan	1





CoC Number	CoC Entity	Impacted County	Homeless Count
KY-500	KY-500 Kentucky Balance of State CoC	Johnson	1
KY-500	KY-500 Kentucky Balance of State CoC	Knott	0
KY-500	KY-500 Kentucky Balance of State CoC	Lee	0
KY-500	KY-500 Kentucky Balance of State CoC	Leslie	92
KY-500	KY-500 Kentucky Balance of State CoC	Letcher	80
KY-500	KY-500 Kentucky Balance of State CoC	Lincoln	4
KY-500	KY-500 Kentucky Balance of State CoC	Magoffin	0
KY-500	KY-500 Kentucky Balance of State CoC	Martin	0
KY-500	KY-500 Kentucky Balance of State CoC	Owsley	0
KY-500	KY-500 Kentucky Balance of State CoC	Perry	0
KY-500	KY-500 Kentucky Balance of State CoC	Pike	21
KY-500	KY-500 Kentucky Balance of State CoC	Powell	57
KY-500	KY-500 Kentucky Balance of State CoC	Whitley	0
KY-500	KY-500 Kentucky Balance of State CoC	Wolfe	0
Source: HUD E	Exchange, Kentucky COCs for 2020 (upda	ted July 2021)	

2.6.1.18 Point-in-Time Count – Type of Shelter

Table 32. Point-in-Time Count – Type of Shelter (HUD and Grantee MID Areas)

2022 Disaster Counties	Emergency Shelter	Transitional Housing	Unsheltered	Total Known Homeless
Breathitt	13	0	0	13
Casey	0	0	0	0
Clay	0	0	4	4
Cumberland	0	0	0	0
Floyd	11	0	10	21
Harlan	3	0	68	71
Johnson	0	0	21	21
Knott	0	0	0	0
Lee	0	0	3	3
Leslie	0	0	0	0
Letcher	0	2	0	2
Lincoln	0	0	0	0
Magoffin	0	0	0	0
Martin	0	0	68	68
Owsley	0	0	0	0
Perry	20	2	10	32



2022 Disaster Counties	Emergency Shelter	Transitional Housing	Unsheltered	Total Known Homeless	
Pike	11	16	6	33	
Powell	0	17	12	29	
Whitley	0	0	9	9	
Wolfe	0	0	0	0	
Source: Kentucky Balance of State Continuum of Care					

2.6.1.19 Point-in-Time Count – Impacted by Disaster

Table 33 demonstrates the point-in-time count of shelters impacted by the disasters. The breakdown in the table shows the differences in the extent that shelters were impacted.

Table 33. Point-in-Time Count – Impacted by Disaster

Geography	Emergency Shelter	Transitional Housing	Unsheltered Homeless	Total Known Homeless
Statewide	2410	490	1084	3984
FEMA-Declared	58	37	211	306
MIDs	44	20	16	80
Source: HUD 2022 CoC Homeless Populations and Subpopulations Reports				

2.6.1.20 HUD Assisted Housing Impacted by Disaster

DLG contacted KHC for data to assess damages to LIHTC properties and information on housing choice vouchers. The data was not received.

Table 34. HUD Assisted Housing Impacted by Disaster (HUD and Grantee MID Areas)

County	Total Housing Choice Vouchers	Total Impacted Housing Choice Voucher Units	Total LIHTC Units	Total Impacted LIHTC Units
All counties affected	No data	No data	No data	No data

2.7 Infrastructure Unmet Need

2.7.1 Disaster Damage and Impacts

2.7.1.1 <u>Impact on Flood Resiliency and Mitigation</u>

The 2022 storms caused damage throughout the region. The flooding left much of the Commonwealth's infrastructure either inoperable or inaccessible to the public. Because

of Kentucky's changing topography, there is an increased vulnerability to flooding. There is an opportunity to use the CDBG-DR funding to consider strategic flood management solutions.

KENTUCKY

2.7.1.2 <u>Impact on Power Sources and Utilities</u>

The heavy rains that caused the flooding left several thousand customers without power. Many homes and buildings could not withstand the flooding and collapsed, and the debris was widespread. Though funding from FEMA was available, there is more work that can be done to mitigate against future flooding events by updating the, in some cases, outdated public infrastructure that is designed to deal with storm and wastewater in these communities.

2.7.1.3 <u>Impact on Roads and Bridges</u>

With increased precipitation, the roads and critical infrastructure in various areas of Kentucky have a higher probability of flooding.

2.7.1.4 <u>Impact on Buildings, Equipment, Parks and Recreation</u> Areas, and Other Facilities

Buildings and equipment had the highest dollar amount of damage across the affected counties.

Parks and recreation areas were damaged, but because these areas have fewer structures, recovery is often much quicker.

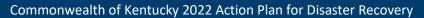
2.7.1.5 FEMA Public Assistance Program (FEMA)

FEMA's Public Assistance (PA) program provides grants to state, tribal, territorial, and local governments, as well as certain types of private nonprofits so that communities can respond to and recover from major disasters quickly. Sections 403 and 407 of the Robert T. Stafford Disaster Relief and Emergency Assistance Act allow FEMA to assist with debris removal and emergency response immediately following a disaster. Section 406 allows FEMA to fund the repair of damaged facilities and provide funding to mitigate damage from future events.

To access FEMA PA funds, eligible applicants must submit a request for grant funds to the Commonwealth. Together with FEMA, the Kentucky Division of Emergency Management (KYEM) manages the PA program on behalf of the Commonwealth.

The following table shows FEMA PA categories under DR-4663, the number of eligible project sites, and the amount of damage that FEMA recorded. Based on current analysis, FEMA has determined that more than \$94 million in damages is eligible under its PA program.

Table 35. PA-Eligible Project Sites





PA Category	Damaged Sites	Sum of Approximate Cost	Sum of Federal Share	Sum of Nonfederal Share
A – Debris Removal	29	\$1,225,622.62	\$1,118,828.13	\$106,794.49
B – Emergency Protective Measures	86	\$53,022,588.31	\$45,825,366.46	\$7,197,221.85
C – Roads and Bridges	2,987	\$32,283,357.33	\$24,212,518.46	\$8,070,838.87
D – Water Control Facilities	1	\$116,107.21	\$87,080.41	\$29,026.80
E – Buildings and Equipment	28	\$1,212,870.04	\$909,652.57	\$303,217.47
F – Utilities	56	\$4,775,221.50	\$3,581,416.16	\$1,193,805.34
G – Parks, Recreational Facilities, and Other	23	\$2,008,905.98	\$1,506,679.49	\$502,226.49
TOTAL	4,482	\$94,644,672.99	\$77,241,541.68	\$17,403,131.31
Source: FEMA PA program data				

Cost Estimates by Damage Category

Table 36. Cost Estimates by Damage Category

Declaration	Damage Category	Sum of Approximate Cost	Sum of Federal Share	Sum of Nonfederal Share
DR-4663	A – Debris Removal	\$3,795,219.40	\$3,415,697.46	\$379,521
DR-4663	B – Emergency Protective Measures	\$1,731,475.84	\$1,558,328.26	\$173,147
DR-4663	C – Roads and Bridges	\$112,753,786.40	\$101,478,407.76	\$11,275,378
DR-4663	D – Water Control Facilities	\$8,185,260.00	\$7,366,734.00	\$818,526
DR-4663	E – Buildings and Equipment	\$6,293,830.73	\$5,664,447.66	\$629,383
DR-4663	F – Utilities	\$25,959,061.38	\$23,363,155.24	\$2,595,906
DR-4663	G – Parks, Recreational Facilities, and Other	\$6,127,389.22	\$5,514,650.30	\$612,738
DR-4663	Z – Management Costs	\$1,992,731.46	\$1,793,458.31	\$199,273
DR-4663	TOTAL	\$166,838,754.43	\$150,154,878.99	\$16,683,875
Source: FEMA PA program data				

2.7.2 Total Cost and Need by PA Category (FEMA)

Table 37. Total Cost and Need by PA Category

PA Category	Estimated PA Cost	Local Match	Resiliency	Total Need (Match + Resiliency)
1 / Calogoly	171 0001	Maton	recomoney	(comonoy)



A – Debris Removal	\$49,273,013.33	\$4,927,301.33	\$7,390,952.00	\$12,318,253
B – Emergency Protective Measures	\$54,487,093.43	\$5,448,709.34	\$8,173,064.01	\$13,621,773
C – Roads and Bridges	\$126,014,798.31	\$12,601,479.83	\$18,902,219.75	\$31,503,699
D – Water Control Facilities	\$8,185,260.00	\$818,526.00	\$1,227,789.00	\$2,046,315
E – Building and Equipment	\$178,294,794.93	\$17,829,479.49	\$26,744,219.24	\$44,573,698
F – Utilities	\$67,596,244.23	\$6,759,624.42	\$10,139,436.63	\$16,899,061
G – Parks, Recreational Facilities, and Other	\$16,648,444.44	\$1,664,844.44	\$2,497,266.67	\$4,162,111
TOTAL	\$500,499,648.67	\$50,049,964.87	\$75,074,947.30	\$125,124,912
Source: FEMA PA program data				



2.7.3 Approximate Recovery Cost per Agency (FEMA)

Table 38. Approximate Recovery Cost per Agency

Agency	Approximate Cost
Kentucky Department of Transportation	\$34,382,999.47
Kentucky Department of Parks	\$122,561.64
Kentucky Division of Emergency Management	\$4,210,934.28
TOTAL	\$38,757,235.75
Source: FEMA PA program data	

2.7.4 Hazard Mitigation Needs per County or Known Project

Kentucky Division of Emergency Management also manages the Hazard Mitigation Assistance program. Currently, the Commonwealth is tracking more than \$174 million in costs that are tied to mitigation work. Work includes the construction of safe rooms, repair and hardening of utilities, dam restoration, elevation of buildings and roads, generator installation, and flood management.

Table 39. Hazard Mitigation Needs per County or Known Project

Project	Cost	FEMA Funding	Unmet Need	
Breathitt	\$186,990	\$168,291	\$18,699	
Casey	\$3,773,608	\$3,396,247	\$377,361	
Clay	\$21,973,808	\$19,776,427	\$2,197,381	
Cumberland	\$118,450	\$106,605	\$11,845	
Floyd	\$1,390,000	\$1,251,000	\$139,000	
Harlan	\$864,903	\$778,413	\$86,490	
Johnson	\$222,246	\$200,021	\$22,225	
Knott	\$5,790,000	\$5,211,000	\$579,000	
Lee	\$91,859	\$82,673	\$9,186	
Leslie	\$130,000	\$117,000	\$13,000	
Letcher	\$1,541,100	\$1,386,990	\$154,110	
Lincoln	\$559,803	\$503,823	\$55,980	
Magoffin	\$7,103,210	\$6,392,889	\$710,321	
Martin	\$9,654,607	\$8,689,146	\$965,461	
Owsley	\$315,748	\$284,173	\$31,575	
Perry	\$56,475	\$50,828	\$5,648	
Pike	\$2,023,715	\$1,821,344	\$202,372	
Whitley	\$100,000	\$90,000 \$10,00		
Wolfe	\$1,585,000	\$1,426,500	\$158,500	
TOTAL	\$174,429,478	\$156,986,530	\$17,442,948	
Source: FEMA's Hazard Mitigation Grant Program data				



2.8 Economic Revitalization Unmet Need

2.8.1 Disaster Damage and Impacts

2.8.1.1 Impact on Businesses and Employment

Many businesses were impacted by the flooding event that occurred in 2022. Damages included external damage to building structures and/or loss of valuable inventory and equipment, and business owners suffered from loss of business for several weeks and/or lack of business insurance. Given the news of the tragic deaths occurring during the disasters, businesses have also helped start a conversation about detailed emergency action plans to keep workers safe during a disaster event and planning for unforeseen risks.

Following the severe storms, SBA made available low-interest disaster loans to businesses in Kentucky. Businesses and private nonprofit organizations of any size are able borrow up to \$2 million to repair or replace disaster-damaged or destroyed real estate, machinery and equipment, inventory, and other business assets. Applicants maybe eligible for a loan amount increase of up to 20% of their physical damages, as verified by the SBA, for mitigation purposes. As reflected in the tables below, data show that Knott and Pike Counties—both HUD MID areas—had the highest number of applications for business loans and cumulative dollars approved by the SBA.

Despite the disasters and the effects of the pandemic, Kentucky is still experiencing a reduction in its unemployment rate and projecting substantial growth across many job sectors in the Commonwealth.³²

³² Civilian Labor Force Report – Historical Comparison, 2022



2.8.1.2 Impact on Agriculture

Following the 2022 storms, not only were towns and buildings affected but farms and livestock were also damaged or destroyed.³³ Kentucky's agriculture industry was one of the hardest impacted.

The storm events were devastating, and the aftermath of recovering and caring for livestock that survived was a major challenge. Kentucky Department of Agriculture and the Kentucky Farm Bureau Federation joined forces to create the Kentucky Agriculture Relief Fund.

2.8.2 Total Business Loans Approved by the SBA

Table 40. Business Loans Approved by SBA

Disaster	County	Business/EIDL Loan Amounts
DR-4663	Breathitt	\$25,000
DR-4663	Casey	\$141,000
DR-4663	Clay	\$2,100
DR-4663	Cumberland	\$2,305,400
DR-4663	Floyd	\$119,200
DR-4663	Harlan	\$25,000
DR-4663	Johnson	\$233,200
DR-4663	Knott	\$234,300
DR-4663	Lee	\$3,500
DR-4663	Leslie	\$458,600
DR-4663	Letcher	\$30,200

³³ <u>Kentucky Farmers Endure Epic Ruin And Worst Storm Damage In State History As Agriculture Rushes To Rebuild | AgWeb</u>



Disaster	County	Business/EIDL Loan Amounts	
DR-4663	Lincoln	\$178,000	
DR-4663	Magoffin	\$15,000	
DR-4663	Martin	\$5,135,600	
DR-4663	Owsley	\$119,200	
DR-4663	Perry	\$25,000	
DR-4663	Pike	\$233,200	
DR-4663	Powell	\$234,300	
DR-4663	Whitley	\$3,500	
DR-4663	Wolfe	47,000	
TOTAL		\$8,913,100	
Source: SBA Disaster Loan Statistics, 2022			

2.8.3 Estimating Business Operations Losses

Table 41. Business Operations Losses Estimates

Disaster	County	Businesses With Verified Losses	Average Verified Loss	Estimated Additional Losses to Businesses	
DR-4663	Breathitt	2	-	-	
DR-4663	Casey	1	-	-	
DR-4663	Clay	3	\$1,676	\$5,029	
DR-4663	Cumberland	5	\$303,031	\$1,515,153	
DR-4663	Floyd	8	\$164,616	\$1,316,924	
DR-4663	Harlan	2	\$68,949	\$137,898	
DR-4663	Johnson	4	\$10,709	\$42,837	
DR-4663	Knott	7	\$67,263	\$470,838	
DR-4663	Lee	6	\$14,498	\$86,986	
DR-4663	Leslie	1	-	-	
DR-4663	Letcher	1	-	-	
DR-4663	Lincoln	1	-	-	
DR-4663	Magoffin	3	\$26,336	\$79,008	
DR-4663	Martin	2	-	-	
DR-4663	Owsley	5	\$28,938	\$144,691	
DR-4663	Perry	10	\$77,300	\$772,999	
DR-4663	Pike	1	-	-	
DR-4663	Powell	2	\$17,751	\$35,502	



Disaster	County	Businesses With Verified Losses	Average Verified Loss	Estimated Additional Losses to Businesses	
DR-4663	Whitley	1	-	-	
DR-4663	Wolfe	1	-	-	
GRAND TOTAL		511	\$156,889	\$80,170,471	
Source: SBA Disaster Loan Statistics, 2022					

2.8.4 Increased Occupation Demands

Table 42. Increased Occupation Demands

Occupation Area	Currently Employed	Projected Employment	Projected Growth (#)	Projected Growth (%)	Total Job Openings	
Architecture and Engineering	29,324	31,229	1,905	6.50%	22,455	
Arts, Design, Entertainment, Sports, and Media	22,279	22,257	-22	-0.10%	21,513	
Building and Grounds Cleaning and Maintenance	58,725	64,047	5,322	9.06%	78,573	
Business and Financial Operations	78,721	83,221	4,500	5.72%	71,500	
Community and Social Services	28,754	32,981	4,227	14.70%	32,128	
Computer and Mathematics	33,873	38,444	4,571	13.49%	27,415	
Construction and Extraction	84,260	81,988	-2,272	-2.70%	76,291	
Educational Instruction and Library Services	95,297	100,071	4,774	5.01%	81,161	
Farming, Fishing, and Forestry	8,061	8,551	490	6.08%	12,373	
Food Preparation and Serving	178,641	186,468	7,827	4.38%	306,058	
Healthcare Practitioners and Related Technical Occupations	127,447	142,293	14,846	11.65%	84,723	
Healthcare Support	73,951	89,649	15,698	21.23%	102,564	
Installation, Maintenance, and Repair Services	91,841	96,766	4,925	5.36%	86,436	
Legal Services	11,761	12,529	768	6.53%	8,048	
Life, Physical, and Social Sciences	11,188	11,784	596	5.33%	9,333	
Management Services	104,116	110,844	6,728	6.46%	83,515	
Office and Administrative Support	263,265	257,543	-5,722	-2.17%	267,759	
Personal Care and Services	53,143	57,140	3,997	7.52%	80,585	
Production Services	200,264	201,596	1,332	0.67%	202,751	
Protective Service	38,613	40,415	1,802	4.67%	40,186	
Sales and Related Occupations	186,590	180,270	-6,320	-3.39%	224,333	
Transportation and Material Moving	218,406	234,745	16,339	7.48%	268,545	
Source: Kentucky Center for Statistics	Source: Kentucky Center for Statistics (KYSTATS) – Labor Market Data					



2.9 Mitigation-Only Activities 2.9.1 Introduction

The Mitigation Needs Assessment is a risk-based assessment that summarizes the natural threats and hazards in the HUD designated Most Impacted and Distressed (HUD-MID) counties (Breathitt, Knott, Letcher, Perry, and Pike Counties) through DR-4663 (2022 severe storms, flooding, landslides, and mudslides). The Mitigation Needs Assessment was undertaken to inform the use of the Commonwealth's 15% Community Development Block Grant-Mitigation (CDBG-MIT) set-aside and to help build resilience and mitigation measures into recovery programs and projects.

It is important to note that while this assessment looked at severe storms, flooding, landslides, and mudslides, it also reviewed any natural hazard likely to threaten HUD-and grantee-identified MIDs, including drought, earthquakes, extreme temperatures, straight-line winds, tornadoes, flood (riverine and flash), karst/sinkholes, severe weather (high winds, severe storms, and hailstorms), severe winter storms, and wildfires. These hazards were identified in Kentucky's FEMA- approved Hazard Mitigation Plan (HMP) as well as the plans for HUD- and grantee- identified MID counties.

In addition to current hazards posed to the MID counties, the Mitigation Needs Assessment considered future threats, particularly as severe weather events become more frequent and severe. In this way, the Commonwealth can ensure it minimizes vulnerabilities to the impacts of future extreme events through its recovery and mitigation projects and programs.

This assessment will inform the proposed programs and projects in this Action Plan that are designed to mitigate current and future hazards. In addition, it will inform all projects undertaken through CDBG-DR such that, at a minimum, they do not exacerbate natural hazard threats and make best use of scarce resources for recovery and mitigation. As part of this assessment, the Commonwealth also sought to identify and address risks to indispensable services; indispensable services are those which enable continuous operation of critical business and government functions and/or are critical to human health and safety and economic security.

2.9.2 State Hazard Mitigation Plan

The risk assessment for the 2018 Kentucky State Hazard Mitigation Plan provides the factual basis for developing a mitigation strategy for the Commonwealth. Kentucky's approach to hazard mitigation is based on a hazard analysis and risk assessment that is comprehensive and multi-hazard. The risk assessment identifies nine hazards of concern based on an analysis of federal risk assessment guidance, past disasters, and other resources.



Each natural hazard profile includes a general description of the hazard; the location of the hazard; the extent of the hazard; previous occurrences and losses; the probability of future occurrences; an impact analysis, including severity and warning time, secondary hazards, and environmental impacts; and a vulnerability assessment. The nine natural hazards are included in Table 43.

Table 43. HMP-Identified Natural Hazards

Hazard
Drought
Earthquake
Extreme Temperatures
Flooding
Karst/Sinkholes
Landslide
Severe Winter Storms
Tornadoes and Severe Thunderstorm Wind
Wildfires

2.9.3 Regional Hazard Mitigation Plans

2.9.3.1 <u>Big Sandy Area Development District Floyd,</u> Johnson, Magoffin, Martin, and Pike Counties

Through the Big Sandy Area Development District (BSADD), Floyd, Johnson, Magoffin, Martin, and Pike Counties are included in the 2016 Big Sandy Multi-Jurisdictional Hazard Mitigation Plan, which profiles the natural hazards that could impact counties within the BSADD.

The risk assessment identifies 10 applicable natural hazards based on an analysis from BSADD staff and Regional Mitigation Committee. The 10 hazards include dam failures, droughts, earthquakes, flooding, hail, landslides, thunderstorms/severe wind, tornadoes, severe winter storms, and wildfires.

2.9.3.2 Bluegrass Area Development District

Lincoln and Powell Counties

Through the Bluegrass Area Development District (BADD), Lincoln and Powell Counties are included in the 2022 Bluegrass Regional Hazard Mitigation Plan, which profiles the natural hazards that could impact counties within the BADD.

Each natural hazard profile includes the period of occurrence, number of events to date, annualized probability, probability of event(s), potential impacts, potency of injury or death, potential duration of facility shutdown, past damages, warning time, and extent.

ES nine applicable natura

The Bluegrass Regional Hazard Mitigation Plan risk assessment identifies nine applicable natural hazards based on an analysis from local officials. The ten hazards include dam/levee failures, droughts, earthquakes, flooding, mudslides/landslides, severe storms and tornadoes, subsidence/karst, severe winter storms, and wildfires.

2.9.3.3 <u>Cumberland Valley Area Development District</u> Clay, Harlan, and Whitley Counties

Through the Cumberland Valley Area Development District (CVADD), Clay, Harlan, and Whitley Counties are included in the 2021 Cumberland Valley Regional Hazard Mitigation Plan, which profiles the natural hazards that could impact counties within the CVADD. Each natural hazard profile includes the definition of the hazard, an overview of the region, history of the hazard, and the frequency and probability of the hazard.

The Cumberland Valley Regional Hazard Mitigation Plan risk assessment identifies four applicable natural hazards based on an analysis by CVADD staff; planning committee members (comprising representatives from 8 counties and 17 cities, businesses, community groups, regional and local emergency management offices, and the Department of Transportation); and county workgroup subcommittees made up of local officials and residents. The five hazards include flooding, landslides, severe storms/hail, tornadoes, and winter storms.

2.9.3.4 Kentucky River Area Development District Breathitt, Knott, Lee, Leslie, Letcher, Owsley, Perry, and Wolfe Counties

Through the Kentucky River Area Development District (KRADD), Breathitt, Knott, Lee, Leslie, Letcher, Owsley, Perry, and Wolfe Counties are included in the KRADD Regional Hazard Mitigation Plan: 2017 that profiles the natural and human-caused hazards that could impact each of the counties included in the planning area.

The risk assessment identifies 13 hazards and 7 priority hazards based on an analysis by the Regional Mitigation Planning Committee. Each natural hazard profile includes a description of the hazard, the location of the hazard, the extent of the hazard, previous occurrences and losses, the probability of future occurrences, the potential effects of climate change, and a vulnerability assessment.

The seven priority hazards include flooding (flash floods and riverine), windstorms/snow and ice storms, tornadoes, severe thunderstorms/lightning/hailstorms, wildfires, landslides, and drought/extreme heat.

2.9.3.5 <u>Lake Cumberland Area Development District</u> Casey and Cumberland Counties

Through the Lake Cumberland Area Development District, Casey and Cumberland Counties are included in the 2016 Lake Cumberland Area Development District Regional





Multi-Hazard Mitigation Plan, which profiles the natural and human-caused hazards that could impact counties within the Lake Cumberland Area Development District.

The risk assessment identifies seven applicable natural hazards based on an analysis from Lake Cumberland Area Development District staff. The nine hazards include dam/levee failure, drought, expansive soil, extreme summer weather, floods, forest/wildfires, geologic hazards (including earthquakes, land subsidence/landslides, and sinkholes), tornadoes and thunderstorms, and winter storm events.

2.9.3.6 MID Area Hazard Table

Table 44. MID Area Hazard

Hazard	Big Sandy Area Development District	Bluegrass Area Development District	Cumberland Valley Area Development District	Kentucky River Area Development District	Lake Cumberland Area Development District
Drought	X	X		X	X
Earthquakes	X	X			X
Extreme Temperatures				X	X
Flooding	X	X	X	X	X
Karst/Sinkholes		X			X
Landslides	X	X	X	X	X
Severe Weather	Х	Х	Х	Х	X
Severe Winter Storms	Х	Х	X	X	Х
Tornadoes	X	X	X	X	X
Wildfires	X	X		Х	X
Dam/Levee Failure	Х	Х			Х

Table 44 lists the natural hazards from the Big Sandy Area Development District (BSADD), the Bluegrass Area Development District (BADD), the Cumberland Valley Area Development District (CVADD), the Kentucky River Area Development District (KRADD), and the Lake Cumberland Area Development District (LCADD). Hazards include drought, earthquakes, extreme temperatures, flooding, levee and dam failures, karst/sinkholes, landslides, severe weather, severe winter storms, tornadoes, and wildfires.



2.9.4 Greatest Risk Hazards

2.9.4.1 Drought

A drought is a prolonged period of lower-than-normal precipitation such that the lack of water causes a serious hydrologic imbalance. Relief from droughts depends on a variety of precipitation factors, including the timing and effectiveness of the rains, temperatures, wind, and low relative humidity, and the balance between precipitation and evapotranspiration, which is the sum of evaporation and transpiration. The release of water from plant leaves are also factors that can intensify a drought.

While droughts are often a normal climatic feature, human water demands and community response can hasten or mitigate droughts and their impact on communities. Common effects of drought include crop failure, water supply shortages, and fish and wildlife mortality. Drought conditions can also make an area more susceptible to wildfires. The agricultural industry is particularly vulnerable to the impacts of drought because the crops depend on stored soil water and surface water.

There are several methods of interpreting drought data and classifying a drought's severity, and no single index is the best in every situation. The Palmer Drought Severity Index (PDSI) is based on a water balance equation that weighs supply and demand, accounting for more than simply a location's precipitation deficits, while the Keetch-Byran Drought Index (KBDI) is merely a reference scale for estimating the dryness of the soil layers that increases for each day without rain. The U.S. Drought Monitor measures droughts and classifies their intensity from D0: Abnormally Dry to D4: Exceptional Drought, as seen in Table 46

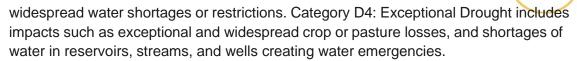


Table 46. U.S. Drought Monitor, Drought Classification

Category	Description	Possible Impacts	Palmer Drought Severity Index	CPC Soil Moisture Model (Percentiles)	USGS Weekly Streamflow (Percentiles)	Standardized Precipitation Index (SPI)
DO	Abnormally Dry	Going into drought: short-term dryness, slowing of planting, growth of crops or pastures. Coming out of drought: some lingering water deficits; pastures or crops not fully recovered	-1.0 to - 1.9	21–30	21–30	-0.5 to -0.7
D1	Moderate Drought	Some damage to crops, pastures; streams, reservoirs, or wells low; some water shortages developing or imminent; voluntary water-use restrictions requested	-2.0 to - 2.9	11–20	11–20	-0.8 to -1.2
D2	Severe Drought	Crop or pasture losses likely; water shortages common; water restrictions imposed	-3.0 to - 3.9	6–10	6–10	-1.3 to -1.5
D3	Extreme Drought	Major crop/pasture losses; widespread water shortages or restrictions	-4.0 to - 4.9	3–5	3–5	-1.6 to -1.9
D4	Exceptional Drought	Exceptional and widespread crop/pasture losses; shortages of water in reservoirs, streams, and wells, creating water emergencies	-5.0 or less	0–2	0–2	-2.0 or less

Table 46 explains U.S. Drought Monitor drought classifications. Category D0: Abnormally Dry includes potential impacts such as going into drought and short-term dryness slowing planting, growth of crops, or pastures. Coming out of drought, D0 may include some lingering water deficits, and pastures or crops may not be fully recovered. Category D1: Moderate Drought includes impacts such as damage to crops and pastures; streams, reservoirs, or wells are low; some water shortages are developing or imminent; and voluntary water-use restrictions are requested. Category D2: Severe Drought includes impacts such as crop or pasture losses, water shortages, and water restrictions. Category D3: Extreme Drought includes potential impacts such as major crop or pasture losses and





KENTUCKY

Kentucky is perceived as a "water-rich" State with an average annual rainfall of 45–50 inches and abundant groundwater and surface water resources. However, Kentucky can experience extended periods of dry weather ranging from relatively short-duration, single-season events to multiyear events.

Kentucky has experienced five significant drought periods in the past 20 years: 1988, 1999–2000, 2007–2008, 2010, and 2012. Each of these droughts brought hardships and inflicted various types of damage to Kentuckians, especially within the agricultural sector. These droughts also had individual "personalities" in terms of where they struck, how intense they became, how long they lasted, and what damage was done. But these droughts also share common features that distinguish them from normal dry periods, as detailed in the table below.



Table 47. Drought Categories

Drought Distinguisher	Explanation						
Intensity	Drought develops only after a significant length of time with abnormally log precipitation, often combined with abnormally high temperatures. This combination of climatic anomalies results in an environment that stresses plants and animals, makes the lives of people living with water shortages uncomfortable, and can sometimes cause structural damage such as shift foundations and ruptured water lines.						
Duration	Kentucky has had some level of dry spells in nearly every year. Dry spells are termed to reflect a short-duration event, most commonly noticed during the hot days of summer or the warming days of spring. Dry spells are not droughts, but they are always a precursor to droughts. Unfortunately, and this is especially true for agriculture, a persistent dry spell may cause substantial damage early on in drought development, long before water shortages and problems with public water supplies emerge. Thus, one of the most difficult aspects of dealing with the drought hazard is the ability to accurately distinguish when a dry spell transitions into drought.						
Timing	When a dry spell lingers and tends toward drought, the consequences are determined partly by the timing of drought emergence. Spring droughts can delay the refilling of water supply lakes, accelerate water loss from soils by rapidly growing plants, reduce hay production and storage, and in general make us more vulnerable to even mild summer drought. Summer drought development is most damaging to agricultural interests, reducing crop development and yields and often placing hardships on livestock producers when ponds dry up or pastures fail to keep up with animal grazing demands. Droughts that intensify into the fall generally begin to affect the dependability of drinking water sources, both surface and groundwater. Late fall and winter droughts can affect recharge of groundwater and delay or prevent the filing of lakes that typically draw down during summer, when evaporation and plant water use (evapotranspiration, or "ET") rates exceed rainfall. Severe persistent winter droughts increase vulnerability to droughts that may develop the following spring or summer.						

Table 47 outlines the features that distinguish a drought, including intensity, duration, and timing.

Since 2000, the five MID counties have experienced 19 documented drought events.³⁵

The governor of Kentucky sought a federal disaster declaration for agricultural losses incurred by the drought, which was granted the following month. Fire danger was moderate to high, and many counties in western Kentucky banned outdoor burning during the driest part of September 2007. See Figure 12 for a visual representation of the 2007 drought.

³⁵ NCEI – Storm Events Database





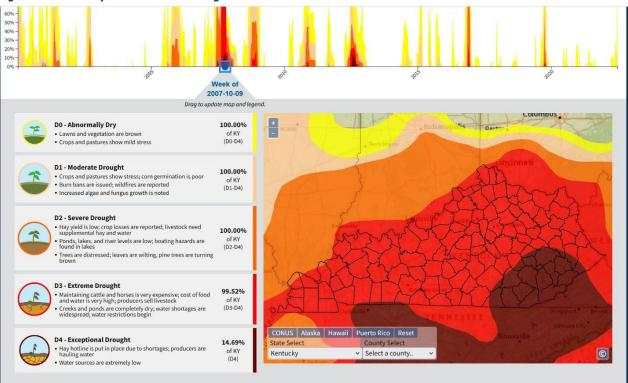


Figure 12 includes a map of Kentucky with drought classifications during the October 2007 drought. The majority of the Commonwealth (99.52%) was in an extreme drought, while several counties in the southeast (14.69% of the Commonwealth) were in exceptional drought. In addition, across the top of the figure is a timeline depicting periods of drought, including drought spikes in 2007, 2008, 2010, 2012, and 2019.

As with other hazards, changes in precipitation and climate are likely to affect the frequency, duration, and severity of drought events. While annual precipitation in Kentucky has increased approximately 5% since the first half of the 20th century, rising temperatures increase evaporation, which dries the soil and decreases the amount of rain that runs off into rivers.³⁷ Although rainfall during spring is likely to increase during the next 40–50 years, the total amount of water running off into rivers or recharging groundwater each year is likely to decline 2.5%–5% as increased evaporation offsets the greater rainfall. Droughts are likely to be more severe because periods without rain will be longer and very hot days will be more frequent. The potential increase in the intensity

³⁶ NOAA – Historical Drought Information

³⁷ EPA Report – What Climate Change Means for Kentucky

of droughts will have implications for important sectors of the Commonwealth's economy, including agriculture, industry, tourism, and natural resource management.³⁸

KENTUCKY

2.9.4.2 Earthquake

An earthquake is a vibration or shaking of the Earth's surface due to an underground release of energy. Earthquakes can be caused by various conditions, such as sudden movements along geological faults or volcanic activity. Earthquake magnitudes, or severity, are recorded on the Richter scale with seismographs. Some earthquakes may be so minor that they are virtually unnoticed, while others can destroy entire cities. Seismology, the study of earthquakes, helps scientists understand what areas are more prone to experiencing earthquakes, such as along active fault lines; however, earthquakes are generally unpredictable.

Most earthquakes occur where the Earth's tectonic plates meet, also known as fault lines. Earthquakes that occur within the plate interiors are much rarer, accounting for less than 10% of total earthquakes. Although most earthquakes, especially large ones (magnitude equal to or greater than 8.0), have occurred along plate boundaries, a few strong earthquakes have occurred in plate interiors. Kentucky is affected by several seismic zones: the New Madrid and Wabash Valley Seismic Zones to the west and the Eastern Tennessee Seismic Zone to the east. The largest recorded earthquake inside Kentucky's borders was the Sharpsburg earthquake on July 27, 1980, in Bath County. Its magnitude was 5.2, and it caused an estimated \$3 million in damage in Maysville. The 2003 Bardwell earthquake in western Kentucky (magnitude 4.0) caused some minor damage in Carlisle County, and the 2012 Perry County earthquake (magnitude 4.2) caused some minor damage in Letcher and Perry Counties in southeastern Kentucky, including at the Letcher County Courthouse. See a compilation of damage in Table 48.

Table 48. Earthquakes in Kentucky Since 1980

Year	Location	Magnitude	Notes
1980	Sharpsburg	5.2	Significant damage in Maysville
1988	Bath County	4.6	Shaking was felt in the area
2003	Bardwell	4.0	Some minor damage in Bardwell
2012	Perry County	4.2	Some minor damage in Letcher and Perry Counties

Table 48 shows earthquakes that have occurred in Kentucky since 1980. In 1980, a 5.2 magnitude earthquake hit Sharpsburg, causing significant damage in Maysville. In 1988, a 4.6 magnitude earthquake in Bath County caused shaking in the area. In 2003, a 4.0 magnitude earthquake caused some minor damage in Bardwell. In 2012, a 4.2

³⁸ NOAA – State Climate Summaries: Kentucky



magnitude earthquake in Perry County caused some minor damage in Letcher and Perry counties.

2.9.4.3 Extreme Temperatures

Extreme temperature includes both heat and cold events, which can have a significant impact on human health, commercial and agricultural businesses, and primary and secondary effects on infrastructure (e.g., burst pipes and power failures).

Conditions of extreme heat are defined as summertime temperatures that are substantially hotter and/or more humid than average for a location at that time of year. The heat index is a number in degrees Fahrenheit that indicates how hot it feels when relative humidity is factored into actual air temperature. Exposure to full sunshine can increase the heat index by at least 15 degrees. Figure 13 shows the heat index values when both humidity and temperature are considered. It also shows the likelihood of heat disorders with prolonged exposure to or strenuous activity in such conditions.

Figure 13. NWS Heat Index³⁹

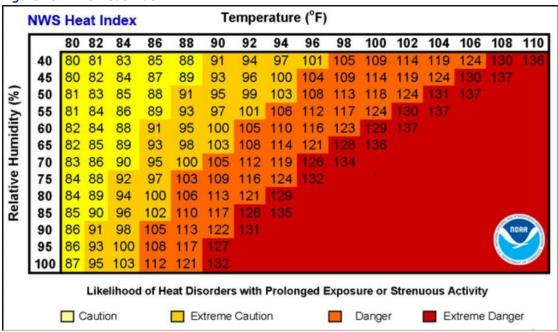


Figure 13 shows a graph of the National Weather Service's (NWS) heat index. The x-axis is temperature, and the y-axis is relative humidity. Based on relative humidity and temperature, the NWS calculated the likelihood of heat disorders with prolonged exposure or strenuous activity, divided into four categories: caution, extreme caution, danger, and extreme danger.

³⁹ NOAA – What is the Heat Index?



Under extreme heat conditions, the NWS can issue either a heat advisory or an excessive heat warning. A heat advisory is issued when a heat index of 100 degrees or higher is expected for 3 hours or more. An excessive heat warning is used when a heat index of 105 degrees or higher is expected for 3 hours or more.

Extreme heat can impose stress on humans and animals. Exposure to heat can lead to a variety of adverse health impacts, ranging from cramps to death. Heat exhaustion is a relatively common reaction to excessive heat and can include symptoms such as headaches, dizziness, and fainting. If exposure is prolonged, heatstroke can occur. This reaction is more severe and requires medical attention. Deaths from heat exposure typically occur in individuals with preexisting conditions, frequently those with heart conditions.

Certain demographic groups are particularly vulnerable to adverse health impacts from extreme heat events.⁴¹ Very young children, seniors, and populations with physical and psychiatric medical conditions are more vulnerable to health impacts from heat events than the general population. Additionally, people of color and low-income residents are at greater risk from adverse extreme heat health impacts.

Urban areas are also particularly at risk because of air stagnation and large quantities of heat-absorbing materials such as streets and buildings. Extreme heat can also result in distortion and failure of structures and surfaces such as roadways and railroad tracks.

Extreme cold events are when temperatures drop well below normal in an area. Exposure to cold temperatures, whether indoors or outside, can lead to serious or life-threatening health problems such as hypothermia, cold stress, frostbite, or freezing of the exposed extremities such as fingers, toes, nose, and ear lobes. See Figure 14 for the NWS Wind Chill Chart.

⁴⁰ Union of Concerned Scientists: Heat Waves and Climate Change

⁴¹ Ibid



Figure 14. NWS Wind Chill Chart⁴²



	Temperature (°F)																		
	Calm	40	35	30	25	20	15	10	5	0	-5	-10	-15	-20	-25	-30	-35	-40	-45
	5	36	31	25	19	13	7	1	-5	-11	-16	-22	-28	-34	-40	-46	-52	-57	-63
	10	34	27	21	15	9	3	-4	-10	-16	-22	-28	-35	-41	-47	-53	-59	-66	-72
	15	32	25	19	13	6	0	-7	-13	-19	-26	-32	-39	-45	-51	-58	-64	-71	-77
	20	30	24	17	11	4	-2	-9	-15	-22	-29	-35	-42	-48	-55	-61	-68	-74	-81
þ)	25	29	23	16	9	3	-4	-11	-17	-24	-31	-37	-44	-51	-58	-64	-71	-78	-84
Wind (mph)	30	28	22	15	8	1	-5	-12	-19	-26	-33	-39	-46	-53	-60	-67	-73	-80	-87
P	35	28	21	14	7	0	-7	-14	-21	-27	-34	-41	-48	-55	-62	-69	-76	-82	-89
Wi	40	27	20	13	6	-1	-8	-15	-22	-29	-36	-43	-50	-57	-64	-71	-78	-84	-91
	45	26	19	12	5	-2	-9	-16	-23	-30	-37	-44	-51	-58	-65	-72	-79	-86	-93
	50	26	19	12	4	-3	-10	-17	-24	-31	-38	-45	-52	-60	-67	-74	-81	-88	-95
	55	25	18	11	4	-3	-11	-18	-25	-32	-39	-46	-54	-61	-68	-75	-82	-89	-97
	60	25	17	10	3	-4	-11	-19	-26	-33	-40	-48	-55	-62	-69	-76	-84	-91	-98
	Frostbite Times 30 minutes 10 minutes 5 minutes																		
			W	ind (Chill							75(V Wind S			2751	Γ(V ^{0.1}		ctive 1	1/01/01

Figure 14 shows a graph of the NWS's wind chill chart. The x-axis is temperature in degrees Fahrenheit and the y-axis is wind in miles per hour. Based on wind speed and temperature, the NWS calculated the time to incur frostbite, divided into 3 categories: 30 minutes, 10 minutes, and 5 minutes.

Heatwaves in Kentucky are expected to impact larger areas with more frequency and longer duration by 2050. A higher emissions pathway could lead to unprecedented warming in the 21st century (see Figure 36). Kentucky can expect to experience an average annual temperature that is warmer than any to date (low emissions scenario) and future temperatures could be as much as 11 degrees warmer (high emissions scenario). While heatwaves are predicted to be more intense, extreme cold is predicted to be less intense.

⁴² NOAA – Wind Chill Chart



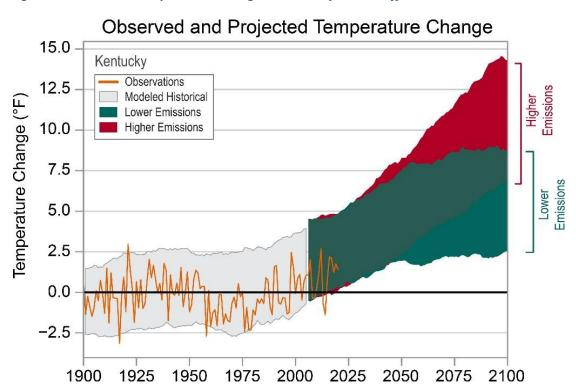


Figure 15. Predicted Temperature Change in Kentucky Under Different Emissions Scenarios

Figure 15 is a graph demonstrating observed and projected temperature change in Kentucky under different emissions scenarios. The graph demonstrates that observed temperatures have risen overall from a baseline temperature since the early 20th century.

2.9.4.4 Flood (Riverine and Flash)

A flood or flooding refers to the general or temporary conditions of partial or complete inundation of normally dry land areas from the overflow of water and surface water runoff from any source. Floodplains are defined as any land areas susceptible to being inundated by water from any flooding source. There are several different types of flooding that impact the MID, PA, and IA counties, including riverine and flash flooding.

FEMA has identified and mapped areas of flood risk on Flood Insurance Rate Maps (FIRMs), with the highest risk zones called the Special Flood Hazard Areas (SFHA).⁴³ The 100-year floodplain is considered a high-risk area and is denoted as Zone A. The 500-year floodplain is denoted as Zone C or Zone X. The areas between the 100- and 500-year floodplains are shown using Zone B and Zone X. Additionally, high-risk coastal areas are denoted as Zone V. This information is shown in Table 49 below.

-

⁴³ FEMA Flood Zone - Glossary



Table 49. FEMA-Designated Flood Zones

Zone	Description					
	ate Risk Areas					
C and X (Unshaded)	Area of minimal flood hazard is usually depicted on FIRMs as above the 500-year flood level. Zone C may have ponding and local drainage problems that do not warrant a detailed study or designation as a base floodplain. Zone X is the area determined to be outside the 500-year flood and protected by a levee from the 100-year flood.					
B and X (Unshaded)	Area of moderate flood hazard, usually the area between the limits of the 100-year and 500-year floods. B Zones are also used to designate base floodplains of lesser hazards, such as areas protected by levees from 100-year floods, or shallow flooding areas with average depths of less than 1 foot or drainage areas less than 1 square mile.					
High-Risk Area	as					
A	Areas with a 1% annual chance of flooding and a 26% chance of flooding over the life of a 30-year mortgage. Because detailed analyses are not performed for such areas, no depths or base flood elevations are shown within these zones.					
AE	The base floodplain where base flood elevations are provided.					
АН	Areas with a 1% annual chance of shallow flooding, usually in the form of a pond, with an average depth ranging from 1–3 feet. These areas have a 26% chance of flooding over the life of a 30-year mortgage. Base flood elevations derived from detailed analyses are shown at selected intervals within these zones.					
AO	River or stream flood hazard areas, and areas with a 1% or greater chance of shallow flooding each year, usually in the form of sheet flow, with an average depth ranging from 1 to 3 feet. These areas have a 26% chance of flooding over the life of a 30-year mortgage. Average flood depths derived from detailed analyses are shown within these zones.					
High-Risk Coa	astal Areas					
V Coastal areas with a 1% or greater chance of flooding and an additional haz associated with storm waves. These areas have a 26% chance of flooding of the life of a 30-year mortgage. No base flood elevations are shown within the zones.						
Undetermined	Risk Areas					
D	Areas with possible but undetermined flood hazards. No flood hazard analysis has been conducted. Flood insurance rates are commensurate with the uncertainty of the flood risk.					

Table 49 contains FEMA-designated flood zones with descriptions and includes low-to-moderate risk areas (C and X unshaded, B and X unshaded), high-risk areas (A, AE, AH, and AO), high-risk coastal areas (V), and undetermined risk areas (D).

Flooding is the most frequent and costly natural hazard within the Commonwealth, with an average annual loss of greater than \$40,000,000. Flood events occur within the Commonwealth every year with several substantial floods occurring annually. Kentucky's topography contains 13 major drainage basins to accommodate 40–50 inches of



average rainfall (maximum during winter and spring, minimum during late summer and fall). The Commonwealth contains 89,431 miles of rivers and streams, 637,000 acres of wetlands, 18 reservoirs greater than 1,000 acres in size, and 228,382 acres of publicly owned lakes and reservoirs.

The primary factors that determine the severity of a flood include:

- Rainfall intensity and duration
 - A large amount of rain over a short time can result in flash flooding.
 - Small amounts may cause flooding where the soil is already saturated.
- Topography
 - Water runoff is greater in areas with steep slopes and little vegetation.

Rainfall and topography vary considerably across the Commonwealth. Eastern Kentucky generally has steep slopes and narrow valleys throughout, making it susceptible to flash flooding events. The speed with which these events develop gives little time for warning and can potentially lead to loss of life. Central Kentucky has rolling hills and several medium-to-large river systems and associated small tributaries. These areas tend to have increased warning times, but the smaller tributaries are still susceptible to flash flooding events. Northern Kentucky along the Ohio River and western Kentucky are generally flatter with larger, well-defined floodplains. These areas tend to have the greatest amount of warning time in the Commonwealth, providing communities and citizens the opportunity to get out of the way. These areas are less vulnerable to loss of life due to flooding but have a higher risk of economic losses.

Other factors that contribute to flood impacts include storm types, soil types, channel slope, karst areas, soil saturation, infrastructure development, impervious surfaces, and emergency response capabilities. Variations in local conditions can cause extreme variability in flood levels, duration, and impacts.

There are a multitude of factors that lead to a flooding event. These factors can lead to a variety of flooding types, with each type of flooding having different effects on communities. Two common types of flooding in Kentucky are described below.

2.9.4.4.1 Riverine Flooding

Riverine floods are the most common flood type. They occur along a channel and include overbank and flash flooding. Channels are defined ground features that carry water through and out of a watershed. These channels may be rivers, creeks, streams, or ditches. When a channel receives too much water, the excess water flows over its banks and inundates low-lying areas.⁴⁴

⁴⁴ Natural Aspects of Flooding | The Illinois Association for Floodplain and Stormwater Management



2.9.4.4.2 Urban Flooding

The National Oceanic and Atmospheric Administration (NOAA) defines urban flooding as the flooding of streets, underpasses, low-lying areas, or storm drains.⁴⁵ This type of flooding is mainly an inconvenience and is generally not life-threatening.

Urban drainage flooding is caused by increased water runoff due to urban development and drainage systems. Drainage systems are designed to remove surface water from developed areas as quickly as possible to prevent localized flooding on streets and other urban areas. These drainage systems make use of a closed conveyance system that channels water away from an urban area to surrounding streams, bypassing the natural processes of water filtration through the ground, containment, and evaporation of excess water. Since drainage systems reduce the amount of time the surface water takes to reach surrounding streams, flooding in those streams can occur more quickly and reach greater depths than before development in that area.

There have been 304 flood events across the MID counties between 2012 and 2022. These floods caused more than \$700.1 million in property damage. One heavy rainfall event in Breathitt County and across central and east Kentucky on March 1, 2021, led to significant flooding across the Commonwealth. FEMA estimated that the event caused \$350–\$400 million in damage, including damage to both individual and public infrastructure. Major flood events between 2012 and 2022 can be found in Table 50.

Table 50. Major Flood Events With Deaths, Injuries, or Property Damage >\$9,999 in MID Counties, 2012–2022

County	Location	Date	Event Type	Amount of Property Damage
BREATHITT	WILHURST	3/1/2021	Flood	\$400,000,000
PERRY	AVAWAM	6/17/2013	Flash Flood	\$500,000
LETCHER	JENKINS	2/6/2020	Flood	\$350,000
PIKE	DRAFFIN	2/12/2020	Heavy Rain	\$250,000
KNOTT	FISTY	8/18/2014	Flash Flood	\$234,000
PIKE	BELFRY	1/1/2022	Flash Flood	\$200,000
PIKE	SHOCK	8/1/2022	Flash Flood	\$200,000
PIKE	MC COMBS	8/22/2014	Flash Flood	\$100,000
LETCHER	MILLSTONE	5/15/2018	Flash Flood	\$80,000
BREATHIT T	WAR CREEK	6/17/2013	Flash Flood	\$78,000
PIKE	PIKEVILLE	2/20/2019	Heavy Rain	\$75,000
KNOTT	CARR CREEK	7/18/2012	Flash Flood	\$70,000
LETCHER	SKYLINE	2/20/2019	Heavy Rain	\$70,000

⁴⁵ Urban Flooding (NOAA)

88



County	Location	Date	Event Type	Amount of Property Damage
BREATHITT	WHICK	1/1/2022	Flash Flood	\$60,000
PERRY	HAZARD ARPT	2/6/2020	Flood	\$55,000
PIKE	KIMPER	5/19/2017	Flash Flood	\$50,000
BREATHITT	WILHURST	2/28/2021	Flash Flood	\$50,000
PIKE	BELFRY	1/1/2022	Flash Flood	\$50,000
PIKE	META	1/1/2022	Flash Flood	\$50,000
PIKE	ZEBULON	1/1/2022	Flash Flood	\$50,000
PIKE	ELK HORN CITY	5/24/2017	Flash Flood	\$20,000
KNOTT	FISTY	5/24/2020	Flash Flood	\$20,000
PIKE	PAULEY	8/30/2021	Flash Flood	\$20,000
PIKE	BROAD BOTTOM	8/30/2021	Flash Flood	\$20,000
BREATHITT	HARDSHELL	1/1/2022	Flash Flood	\$20,000
PIKE	CANADA	1/1/2022	Flash Flood	\$20,000
PERRY	HAZARD	2/10/2018	Flood	\$15,000
PERRY	KRYPTON	2/28/2021	Flash Flood	\$15,000
LETCHER	NEON	8/1/2022	Flash Flood	\$15,000
LETCHER	COLSON	4/3/2012	Flash Flood	\$10,000
PERRY	COOLIDGE	7/18/2012	Flash Flood	\$10,000
PIKE	ARROW	7/17/2013	Flash Flood	\$10,000
PERRY	BONNYMAN	12/6/2013	Flood	\$10,000
PERRY	CHAVIES	8/20/2014	Flash Flood	\$10,000
KNOTT	HINDMAN	8/20/2014	Flash Flood	\$10,000
BREATHITT	WOLF COAL	5/1/2016	Flash Flood	\$10,000
BREATHITT	WOLVERINE	2/10/2018	Flood	\$10,000
KNOTT	HINDMAN	2/20/2019	Heavy Rain	\$10,000
PERRY	DICE	2/23/2019	Heavy Rain	\$10,000
PIKE	TOLER	3/13/2020	Flood	\$10,000
PIKE	RANSOM	8/30/2021	Flash Flood	\$10,000
PIKE	PINSON	8/30/2021	Flash Flood	\$10,000
BREATHITT	WHICK	1/1/2022	Flash Flood	\$10,000
PIKE	SIDNEY	1/1/2022	Flash Flood	\$10,000

Total annual precipitation in Kentucky exhibits an overall upward trend and has averaged 7.4 inches above the long-term (1895–2020) average since 2011. Winter and spring precipitation and extreme precipitation events are projected to increase during the 21st century (see Figure 37 for precipitation map). ⁴⁶ Continuing increases in the frequency and intensity of extreme precipitation events are also projected, potentially increasing the frequency and intensity of floods. The projections of increasing precipitation and heavy precipitation events are true for a large area of the Northern Hemisphere in the northern middle latitudes. Increased flood events will have significant impacts on Kentucky's infrastructure and economy.



Figure 16. Projected Change in Spring Precipitation⁴⁷

Projected Change in Spring Precipitation

Change in Spring Precipitation (%) <-20 -15 -10 -5 0 5 10 >15

Figure 16 presents a map of the United States showing project changes in spring precipitation. The map demonstrates that Kentucky will receive approximately 10% more spring precipitation.

⁴⁶ NOAA – State Climate Summaries: Kentucky

⁴⁷ NOAA – State Climate Summaries: Kentucky



2.9.4.5 Karst/Sinkholes

Karst is a type of landscape where the dissolving of the bedrock has created sinkholes, sinking streams, caves, springs, and other characteristic features. 48 Karst is associated with soluble rock types such as limestone, marble, and gypsum. In general, a typical karst landscape forms when much of the water falling on the surface interacts with and enters the subsurface through cracks, fractures, and holes that have been dissolved into the bedrock. After traveling underground, sometimes for long distances, this water is then discharged from springs, many of which are cave entrances.

In Kentucky, approximately 50%–60% of the Commonwealth has karst or potential for karst, as indicated by maps showing areas where limestone crops out. About 38% of the Commonwealth has at least some karst development that can be recognized on topographic maps, and 25% of the Commonwealth is known to have well-developed karst features. Data obtained from the 2010 U.S. Census indicate that 2,894,115 people, or about 67% of the Commonwealth's population, live in a karst region. ⁴⁹ Some of the larger Kentucky cities and towns located on karst are Frankfort, Louisville, Lexington, Lawrenceburg, Georgetown, Winchester, Paris, Versailles, and Nicholasville (all located in the inner Bluegrass region); Fort Knox, Bowling Green, Elizabethtown, Munfordville, Russellville, Hopkinsville, and Princeton (in the western Pennyroyal region); and Somerset, Monticello, and Mount Vernon (in the eastern Pennyroyal region).

Karst hazards that could have an impact on Kentucky's citizens and infrastructure include sinkholes, flooding, and groundwater and surface water contamination. Sinkholes are by far the largest and most frequently encountered karst hazards. Kentucky is ranked fifth nationally among states affected by sinkhole hazards.

Sinkholes are closed and internally drained topographic depressions of generally circular shape that develop where soil or other overburdened material subsides or collapses into subsurface voids. Sinkholes can form as a result of both natural (karst-related) processes and as a direct or indirect consequence of human activities. Human activities that can cause sinkholes include groundwater withdrawals, alteration, or diversion of surface runoff; subsurface mining; subsurface erosion, piping, or compaction of unconsolidated soils or sediments along buried pipelines or beneath highways and roads; and decaying buried organic debris (e.g., tree roots, buried trash, and other debris). Sinkholes also form in nonkarst areas where leaking water or sewer pipes and other human activities create or result in subsidence, compaction, or subsurface erosion (i.e., piping) of soil, gravel, or other fill materials.

⁴⁸ NPS – Karst Landscapes

⁴⁹ Cecil, M.C. (2015). *Population and land use in Kentucky karst regions: University of Kentucky Departments of Earth and Environmental Sciences and Geography, Kentucky Geological Survey*. Independent study final report, 15.



Sinkholes may be grouped into two broad categories: subsidence and collapse. Subsidence and collapse sinkholes often occur together in the same karst area, and many sinkholes form as a combination of the two processes. Subsidence sinkholes form by the relatively slow and gradual subsurface dissolution of soluble bedrock and piping of unconsolidated cover materials (soil, alluvium) into fractures and conduits enlarged by solution in the epikarst, a zone of intensified weathering and dissolution at the soil-bedrock interface. Subsidence sinkholes in Kentucky are generally recognizable as broad, shallow, bowl-shaped depressions. These sinkholes are largely responsible for the rolling topography that characterizes much of the Bluegrass and western Pennyroyal regions. Diameters can range from several tens to hundreds of feet, and shapes can be circular, elongate, or irregular and complex.

Collapse sinkholes form suddenly by failure of the roof or arch of soil, bedrock, or other surface and subsurface materials located above subsurface karst voids and caves.⁵⁰

Their seemingly unpredictable occurrence makes them a hazard of particular concern in karst areas. The Kentucky Geological Survey began developing a catalog of case histories of cover-collapse occurrences in 1997 and has documented 354 occurrences throughout the Commonwealth; an average of 24 new reports are received each year.

In the 2018 State Hazard Mitigation Plan, researchers looked at karst potential areas and sinkhole density and created a hazard map for the State (see Figure 17).

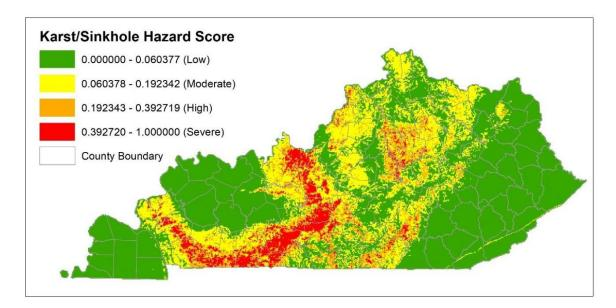


Figure 17. Karst/Sinkhole Hazard Score, Kentucky

⁵⁰ Waltham T., Bell, F., and Culshaw, M. (2005). *Sinkholes and subsidence: Karst and cavernous rocks in engineering and construction: Berlin, Springer.*





Figure 17 depicts a map of karst and sinkhole hazards in Kentucky. The far eastern and western areas of the State have a low sinkhole hazard risk, while the south-central region of the Commonwealth has a high-to-severe karst/sinkhole hazard risk.

With gradual warming and its effects on summer highs and winter lows, increased precipitation, and increased variability of the weather, it is expected that the probability (or, rather, the frequency and/or severity) of sinkhole events, particularly sinkhole flooding events, will increase.

2.9.4.6 Landslide

A landslide is a general term for the downslope movement of rock, soil, or both under the influence of gravity. The style of movement and resulting landform or deposit are influenced by the rock and soil type, slope location, and how fast the rock or soil moves. Landslides occur when the strength of rocks or soil is exceeded by stress applied to those hillslope materials. Common stresses are gravity, increased pore-water pressure, earthquake shaking, and slope modification.



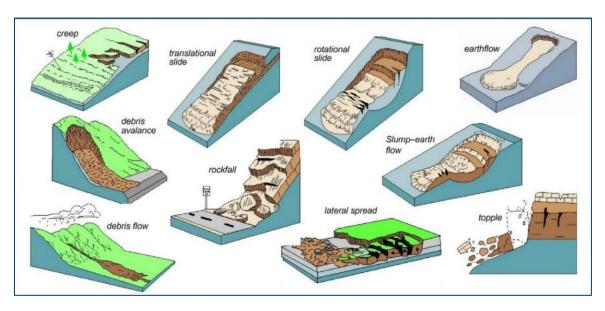


Figure 18. Types of Landslides (Source: Kentucky Division of Emergency Management)⁵¹

Figure 18 presents a diagram with various types of landslides, including creep, translational landslides, rotational slides, earthflows, debris avalanche, rockfall, slumpearth flow, debris flow, lateral spread, and topple.

Landslide-triggering mechanisms work in conjunction with the causes. Triggers are the external stimuli that can initiate slides and include rainfall, earthquake shaking, volcanic eruptions, rapid groundwater change, and slope modification by humans. Landslides can occur on natural or engineered slopes. Most landslides in Kentucky occur within colluvial soils or along the soil-bedrock contact. Colluvial soils are formed by weathering and erosion of rock and soil accompanied by downslope movement by gravity. When disturbed or loaded, by heavy rainfall saturating a slope, for example, these soils are susceptible to landslides.

⁵¹ United States Geological Survey Landslide Fact Sheet FS2004-3072





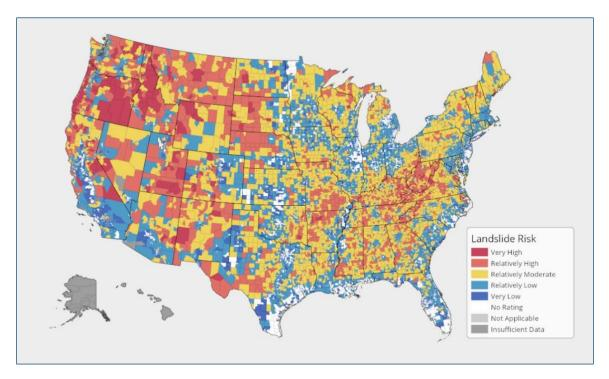


Figure 19 depicts a map of the United States demonstrating regional landslide risk; the majority of the Commonwealth of Kentucky is either at relatively moderate, relatively high, or very high landslide risk. FEMA's landslide risk index score represents a community's relative risk for landslides compared to the rest of the United States.

No systematic catalog of landslide occurrence or impact is maintained in the United States. One complication is that landslides are often considered a secondary hazard associated with a primary extreme event, such as a tropical storm or an earthquake. This makes compiling statistics on landslides and their impact difficult; as such, their impacts are likely underestimated. However, according to the U.S. Geological Survey, landslides cause \$1–\$2 billion in damages and more than 25 deaths on average each year in the United States. Direct costs of landslides include repairs and maintenance of roads and other property. Indirect costs, including loss of tax revenue on devalued property, loss of real estate value in landslide-prone areas, and environmental effects (such as water quality), may even exceed direct costs.



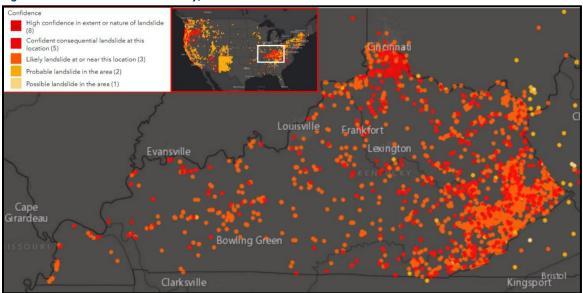


Figure 20. USGS Landslide Inventory, 2022

Figure 20 shows a map of Kentucky from USGS with landslide events from 2022. Most landslides have occurred along the eastern border of the Commonwealth.

There are more than 76,000 landslides in the Kentucky Geological Survey landslide inventory database as of 2018.⁵² Kentucky's landslides occur in all regions of the Commonwealth, mostly in the Eastern Kentucky Coal Field, Outer Bluegrass, the Knobs region, and along the Ohio River Valley. Areas generally prone to landslides include preexisting landslides, highly developed hillsides, poorly compacted artificial fill slopes, and steep drainage hollows or concave slopes with moderate-to-thick soils.

Evidence suggests that landslide costs rival or exceed flood and earthquake costs in Kentucky. Costs of landslides and rockfall repair exceed \$4 million annually, largely costs incurred by the Kentucky Transportation Cabinet. However, many slides unrelated to transportation go unreported and pose significant hazards to people and infrastructure. Landslide projects from 2003 to 2013 funded by a Kentucky Hazard Mitigation grant program that acquires landslide-damaged homes or stabilizes the area totaled approximately \$5 million. The most expensive landslide mitigation effort in the Commonwealth occurred in Hickman, when the federal government secured \$17 million to stabilize a large slide on the bluff of the Mississippi River.

Generally, more landslides occur when average statewide rainfall is higher than normal. There has been gradual warming since the late 1970s. This gradual warming will likely continue without much significant change until 2040. Further, part of the gradual warming since the late 1970s involves precipitation increases. Precipitation increases affect nearly every hazard identified in this hazard mitigation plan: landslides are

⁵² Kentucky Division of Emergency Management, 2018



triggered by precipitation; sinkholes flood with increased precipitation; flash flooding increases from severe storms; and winter storms either increase or become more severe. With gradual warming and its effects on summer highs and winter lows, increased precipitation, and increased variability of the weather, it is expected that the probability (or, rather, the frequency and/or severity) of landslide events will increase. Increasing urbanization and development on landslide-prone slopes will also increase the likelihood of slope failures. Finally, as the population increases, development of landslide-prone areas grows, and the hazard and risk will increase.

2.9.4.7 <u>Severe Weather – High Winds, Thunderstorms,</u> and Hailstorms

The Kentucky Hazard Mitigation Plan defines severe weather as an event that has at least one of the following: wind gusts of at least 58 mph or higher (i.e., 50 knots), tornado, or hail that is 1 inch or larger (i.e., the size of a quarter).

2.9.4.7.1 High Winds

High winds are defined as a rough horizontal movement of air caused by uneven heating of the earth's surface. Wind occurs at all scales, from local breezes lasting a few minutes to global winds resulting from solar heating of the earth. Effects from high winds can include downed trees and power lines and damage to roofs, windows, etc.

The Kentucky Hazard Mitigation Plan identifies three types of damaging wind associated with severe storms:

Downburst: A downburst refers to an area of strong, often damaging winds produced by air rapidly descending in a thunderstorm. Downbursts are sometimes described as a microburst when it covers an area of less than 2.5 square miles and lasts 3–7 minutes. Microbursts can be referred to as downbursts when they cover larger areas or last for more than 7 minutes. On rare occasions, downbursts can have wind speeds exceeding 150 mph.

Bow Echo: A bow echo is a bow-shaped line of convective cells, best seen on radar, and is often associated with swaths of damaging straight-line winds and small tornadoes.

Derecho: A derecho is a widespread and usually fast-moving convectively induced episode of damaging winds. Derechos can result from bow echoes, supercells, multicell clusters or lines, or a blend of any of these. They can produce damaging straight-line winds over areas hundreds of miles long and more than 100 miles across. Due to the large area extent, an episode is usually not classified as a derecho until it is complete.

As far as jurisdictional variations in vulnerability to severe wind events and tornado events, the eastern, northeastern, and southeastern parts of the Commonwealth are going to be far less vulnerable to severe wind and tornadoes than the western end of the Commonwealth. Central Kentucky has moderate vulnerability to tornadic and severe



wind activity compared to the western part of the Commonwealth. However, northwestern Kentucky can show high vulnerability to severe winds and tornadoes. Severe wind is a more troubling issue for Kentuckians than tornadoes. Straight-line winds are more frequent and often more damaging than tornadoes.

2.9.4.7.2 Severe Storms/Thunderstorms and Hailstorms

Severe storms, or thunderstorms, can be dangerous and can cause destructive, deadly flooding. When they contain strong winds, hail, or tornadoes, they can turn violent. NOAA classifies a storm as "severe" when it produces wind gusts of at least 58 mph and/or hail 1 inch in diameter (about the size of a quarter) or larger and/or a tornado.

Thunderstorms vary in type depending on size and organization. NOAA classifies thunderstorms by cells, or convection in the form of a single updraft, downdraft, or updraft/downdraft couplet, typically seen as a vertical dome or tower as in a towering cumulus cloud.⁵³

- Ordinary cell thunderstorms only have one cell. These storms may also be referred to as single-cell thunderstorms or pulse thunderstorms.
- Multicell cluster thunderstorms are organized in clusters of two to four short-lived cells.
- Multicell line thunderstorms form in a line that extends—sometimes for hundreds of miles—and can persist for hours. These are called squall lines, and they can be continuous or include contiguous precipitation.
- Long-lived squall lines are called derechos and can cause severe damage with fast, straight-line winds.
- Supercell thunderstorms are very dangerous storms with long-lived strong tornadoes and damaging wind, hail, and flash floods.

Thunderstorms form due to three conditions: moisture, rising unstable air (air that keeps rising when given a "nudge"), and a lifting mechanism to provide the nudge.

Thunderstorms have three stages in their lifecycle: the developing stage, the mature stage, and the dissipating stage. The developing stage of a thunderstorm is marked by a cumulus cloud that is pushed upward by a rising column of air (updraft). There is little to no rain during this stage but occasional lightning. The thunderstorm enters the mature stage when the updraft continues to feed the storm, but precipitation begins to fall out of the storm, creating a downdraft (a column of air pushing downward). When the downdraft and rain-cooled air spreads out along the ground it forms a gust front or a line of gusty winds. The mature stage is the most likely time for hail, heavy rain, frequent lightning, strong winds, and tornadoes. The production of a large amount of precipitation and a downdraft signifies the beginning of the dissipating stage.

-

⁵³ Severe Weather 101: NOAA National Severe Storms Laboratory



Hail forms inside a thunderstorm where there are strong updrafts of warm air and downdrafts of cold water. If a water droplet is picked up by the updrafts, it can be carried well above the freezing level. Water droplets freeze when temperatures reach 32 degrees or colder. As the frozen droplet begins to fall, it may thaw as it moves into warmer air toward the bottom of the thunderstorm. However, the droplet may be picked up again by another updraft and carried back into the cold air and refreeze. With each trip above and below the freezing level, the frozen droplet adds another layer of ice. The frozen droplet, with many layers of ice, falls to the ground as hail. Most hail is small and typically less than 2 inches in diameter.

Severe storms can have significant impacts on infrastructure. Lightning strikes can cause infrastructure and tree damage, start fires, and pose a threat to human life. Damage from hail increases with the size of the hail and can cause damage to vehicles, aircraft, and homes, and can be fatal to people and livestock. Additionally, heavy rain from severe thunderstorms can often lead to flash flooding in low-lying areas and in urban areas where the prevalence of impermeable surfaces (such as roads, roofs, and parking lots) accelerates storm runoff to ditches and streams. From 2010 to 2022, FEMA granted 21 disaster declarations in Kentucky, mostly for severe storms, tornadoes, and flooding.

Thunderstorms will potentially become more intense and severe as climate change creates conditions that are conducive to thunderstorm formation, with warmer surface temperatures and more moisture in the air due to increased evaporation. A study led by Purdue University found that a doubling of greenhouse gases in the atmosphere would significantly increase the number of days that severe thunderstorm could occur in the southern and eastern United States.⁵⁴

2.9.4.8 Severe Winter Storm

A severe winter storm consists of heavy snow, ice, strong winds, and/or cold temperatures. Heavy snow is considered 6 inches of snow or more in 12 hours; or 8 inches of snow or more in 24 hours. A severe winter storm is considered a blizzard if the storm has winds 35 mph or greater and significant snow or blowing snow with visibility less than 1/4 mile.

Snowfall is most likely from December to March, but it occasionally occurs as early as October or as late as April. Seasonal amounts average from close to 10 inches in the south to more than 20 inches in the north. Amounts are highly variable from year to year. In some years, a single heavy snowfall event may represent a large percentage of the seasonal total. Across southern Kentucky, seasonal totals of less than 5 inches are fairly common, while totals of more than 20 inches are infrequent. Northern areas rarely receive less than 10 inches of snow and occasionally receive as much as 40 inches or

⁵⁴ Severe Thunderstorms and Climate Change: NASA



more. Snow cover seldom persists for more than 1 week in the south or more than 2 weeks in the north.

The number of extremely cold events has also been below average in recent winters. The top 10 coldest winters all occurred prior to 1980. Also, since 1990, the number of very cold nights has been below average, and winter average temperatures have generally been near to above average.

However, winter storms still afflict Kentucky. Heavy snow is normally associated with storm systems that originate in the southwest, are fueled by Gulf of Mexico moisture, and track toward the northeast. Instead of snow, a winter storm may bring freezing rain that produces significant icing, but such events are infrequent. Intense winter storms are sometimes followed by cold waves that bring temperatures of zero degrees or colder.

Of the top 25 weather events ever recorded from the NWS Louisville Field Office, seven events have been severe winter storms. Kentucky witnessed 45 winter storm events between 2013 and 2018, with an average annual occurrence of 7.5 (Table 56).

Table 51. Severe Winter Storm Events in Kentucky, Annual Frequency, 2013–2018

Year	Winter Storm Events	Ice Storm Events	Heavy Snow Events	Events Combined
2013	5	3	3	11
2014	7	2	5	14
2015	3	1	3	7
2016	2	0	3	5
2017	0	0	1	1
2018	4	0	3	7
Totals	21	6	18	45
Frequency Per Year (/6)	3.5	1	3	7.5

Table 51 contains the frequency of severe winter storm events between 2013 and 2018 in Kentucky. In 2013, Kentucky experienced 5 winter storm events, 3 ice storm events, 3 heavy snow events, and 11 total events. In 2014, Kentucky experienced 7 winter storm events, 2 ice storm events, 5 heavy snow events, and 14 total events. In 2015, Kentucky experienced three winter storm events, one ice storm event, three heavy snow events, and seven total events. In 2016, Kentucky experienced two winter storm events, zero ice storm events, three heavy snow events, and five total events. In 2017, Kentucky experienced zero winter storm events, zero ice storm events, one heavy snow event, and one total event. In 2018, Kentucky experienced four winter storm events, zero ice storm events, three heavy snow events, and seven total events.

With gradual warming and its effects on summer highs and winter lows, increased precipitation, and increased variability of the weather, it is expected that the probability (or, rather, the frequency and/or severity) of severe winter storms, heavy snow, and ice storms will increase.



2.9.4.9 <u>Tornado</u>

A tornado is a violent windstorm characterized by a twisting, funnel-shaped cloud. Tornadoes occur when cool, dry air intersects and overrides a layer of warm, moist air, forcing the warm air to rise rapidly. Tornado wind speeds normally range from 65 mph to over 200 mph but can reach more than 300 mph. The maximum winds in tornadoes are often confined to extremely small areas and vary tremendously over short distances, even within the funnel itself. These storms typically travel around 10–20 mph but can move at more than 60 mph. Damage paths can vary from as narrow as 1 mile to as wide as 50 miles. Tornadoes can occur at any time of the year and at any time of day.

Tornadoes are measured by their intensity in terms of wind speed and their area using the Enhanced Fujita (EF) scale. The scale ranges from EF0, with minor damages from winds ranging 65–85 mph, to EF5 with severe damages from winds more than 200 mph.

Table 52. Enhanced Fujita Scale

EF Number	Estimated 3- second gust (mph)	Typical Damage
0 (Gale)	65–85	Some damage to chimneys; branches broken off trees; shallow-rooted trees blown over; damaged signboards.
1 (Weak)	86–110	Surfaces peeled off roofs; mobile homes pushed off foundations or overturned; autos pushed off roads.
2 (Strong)	111–135	Roofs torn off frame houses; mobile homes demolished; boxcars pushed over; large trees snapped or uprooted; light object missiles generated.
3 (Severe)	136–165	Roof and some walls torn off well-constructed houses; trains overturned; most trees in forests uprooted. Well-constructed houses leveled; structures with weak foundations blown off, sometimes to a distance; cars flung about; large missiles generated.
4 (Devastating)	166–200	Well-constructed houses leveled; structures with weak foundations blown off some distance; cars flung about; large missiles generated.
5 (Incredible)	200+	Strong frame houses lifted off foundations and carried considerable distances to disintegrate; automobile-sized missiles flying more than 100 meters; trees debarked; steel-reinforced concrete structures badly damaged.

Table 52 explains the Enhanced Fujita scale. An EF0 (gale) storm has estimated 3-second gusts of 65–85 mph; an EF1 (weak) storm has estimated 3-second gusts of 86–110 mph; an EF2 (strong) storm has estimated 3-second gusts of 111–135 mph; an EF3 (severe) storm has estimated 3-second gusts of 136–165 mph; an EF4 (devastating) storm has estimated 3-second gusts of 166–200 mph; and an EF5 (incredible) storm has estimated 3-second gusts of 200+ mph.



Kentucky experiences a relatively high number of tornadoes each year, with an annual average of approximately 24 tornadoes between 1991 and 2019.⁵⁵ On March 2, 2012, 18 tornadoes touched down in Kentucky, including one of EF4 and four of EF3 intensity, resulting in 22 fatalities. In April 2011, 41 tornadoes were reported, superseding an earlier April record of 29 tornadoes during the Super Outbreak of 1974. The December 10–11, 2021, tornado outbreak was one of the deadliest in Kentucky history, resulting in 76 fatalities. Twenty tornadoes touched down, including one of EF4 and three of EF3 intensity. The EF4 tornado path extended from near Woodland Mills, Tennessee (just across the border from Fulton County, Kentucky), to Breckinridge County (near Falls of Rough, Kentucky), a distance of 165.7 miles. The maximum estimated wind speed was 190 mph. A summary of impacts by county are summarized in Table 60: Damage Estimates by County of a December 10, 2021, Tornado. National Weather Service.

Table 53. Damage Estimates by County From One of the December 10, 2021, Tornadoes

	Deaths	Structures Damaged	Structures Destroyed
Fulton County	1	40	21
Hickman County	0	40	12
Graves County	24	1,390	785
Marshall County	1	341	356
Lyon County	1	141	45
Caldwell County	4	-	300 (estimate)
Hopkins County	15	1,000 (estimate)	500 (estimate)
Muhlenberg County	11	81	84

Table 53 contains damage estimates by county from one of the December 20, 2021, tornadoes. In Fulton County, there was 1 death, 40 structures damaged, and 21 structures destroyed. In Hickman County, there were 40 structures damaged and 12 structures destroyed. In Graves County, there were 24 deaths, 1,390 structures damaged, and 785 structures destroyed. In Marshall County, there was 1 death, 341 structures damaged, and 356 structures destroyed. In Lyon County, there was 1 death, 141 structures damaged, and 45 structures destroyed. In Caldwell County, there were 4 deaths and 300 structures destroyed. In Hopkins County, there were 15 deaths, 1,000 structures damaged, and 500 structures destroyed. In Muhlenberg County, there were 11 deaths, 81 structures damaged, and 84 structures destroyed.

According to NOAA, there is no known way to predict whether or how climate change is affecting tornado frequency or severity. Some studies predict that climate change could produce more severe thunderstorms known as supercells. As global temperatures rise, the hotter atmosphere can hold more moisture. This increases atmospheric instability,

-

⁵⁵ NOAA – State Climate Summaries: Kentucky



an ingredient to supercell formation. On the other hand, as the planet warms, wind shear (another vital ingredient) is likely to decrease. These two forces work against each other, and it is difficult to anticipate which one might have a greater impact on tornado formation. Furthermore, more frequent, or severe thunderstorms does not necessarily mean that more tornadoes will occur, especially since only about 20% of supercell thunderstorms produce tornadoes.⁵⁶

However, there is evidence to suggest that climate change has shifted tornado patterns geographically east due to its impact on the jet stream. The number of tornadoes in the states that make up Tornado Alley are falling, while tornado events have been on the rise in Mississippi, Alabama, Arkansas, Missouri, Illinois, Indiana, Tennessee, and Kentucky.

2.9.4.10 Wildfires

A wildfire is an uncontrolled burning of grasslands, brush, or woodlands. Wildfires can be divided into two categories: wildland and wildland-urban interface

A wildland fire is a wildfire in an area where development is essentially nonexistent, except for roads, railroads, power lines, and similar facilities. Wildland fires have been occurring in Kentucky for thousands of years. Unfortunately, these fires began to threaten homes and communities, prompting the need to suppress wildfires and establish forest protection laws.

An urban wildland interface fire is a wildfire in a geographic area where structures and other human development meet or intermingle with wildland or vegetative fuels. Areas that have experienced prolonged droughts or are excessively dry are at risk of wildfires. People start more than four out of every five wildfires, usually as debris burns, arson, or carelessness. Lightning strikes are the next leading cause of wildfires. Wildfire behavior is based on three primary factors: fuel, topography, and weather.

Table 54. Summary of Fire Occurrences, Extent, 2013–August 2018 (Source: Kentucky Division of Emergency Management)

Fire Class	Class Descriptor	# Fires	Acreage Burned	% of Total Fire Type
Class A	>0.25 Acres	92	12.3	1.7%
Class B	0.25 to 9 Acres	2,918	8,685.5	53.1%
Class C	10 to 99 Acres	2,172	77,954.4	39.6%
Class D	100 to 299 Acres	217	37,487.0	4.0%
Class E	300 to 999 Acres	81	37,620.0	1.5%
Class F	1,000 to 4,999 Acres	10	16,694.0	0.2%
Class G	5,000 or More Acres	1	7,400	0.0%

⁵⁶ Tornadoes and Climate Change | National Geographic Society



Table 54 contains a summary, by class, of fire occurrences between 2013 and 2018 in Kentucky. Class A fires, burning less than 1/4 acre, accounted for 1.7% of wildfires, with 12.3 acres burned and 92 total fires. Class B fires, burning between 1/4 acre and 9 acres, accounted for 53.1% of wildfires, with 8,685.5 acres burned and 2,918 total fires. Class C fires, burning between 10 and 99 acres, accounted for 39.6% of wildfires, with 77,954.4 acres burned and 2,172 total fires. Class D fires, burning between 100 and 299 acres, accounted for 4.0% of wildfires, with 37,487 acres burned and 217 total fires. Class E fires, burning between 300 and 999 acres, accounted for 1.5% of wildfires, with 37,620 acres burned and 81 total fires. Class F fires, burning between 1,000 and 4,999 acres, accounted for 0.2% of wildfires, with 16,694 acres burned and 10 total fires. Class G fires, burning more than 5,000 acres, accounted for less than 0.01% of wildfires, with 7,400 acres burned and 1 fire.

According to Kentucky Division of Forestry, wildfires are categorized into classes. These classes represent types of wildfires as well as an illustration of the extent, which is a measurement of how bad a wildfire can get, in terms of scale. Most wildfires in Kentucky have been Class B fires, meaning they burn small areas less than 10 acres.

Most wildfires in Kentucky have occurred in eastern portions of the Commonwealth, which are largely covered by State and national forests. Figure 5 shows the geographical distribution of wildfires between 2013 and 2018. Between January 1, 2013, and August 13, 2018, the Commonwealth of Kentucky suffered 5,491 wildfire events. The immediate danger from wildfires is the destruction of property, timber, wildlife, and injury or loss of life to persons in the affected area. From the 5,491 wildfire events between 2013 and 2018, 185,853 acres were burned.



Figure 21. Wildfire Event Locations, 2013–2018 (Source: Kentucky Division of Emergency Management)

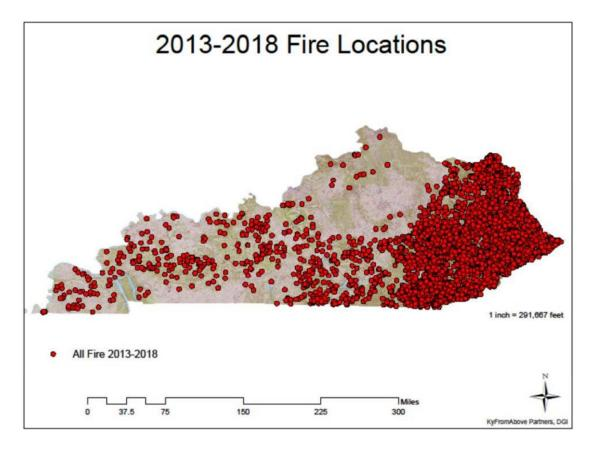


Figure 21 shows a map of fire locations between 2013 and 2018 in Kentucky. Most fires occurred in the eastern half of the Commonwealth, with a scattering across the south of the Commonwealth. There were also two other Kentucky Fire Management declarations made in November of 2016 the Eagles Nest fire declared on November 8, 2016, and the Southeastern Kentucky fire complex.

The following impacts resulted from these 5,491 wildfire events:

Total suppression cost: \$4,766,014

Average cost per fire: \$868
Number of lost structures: 58
Value of lost structures: \$370,150
Improvements saved: \$2,346,085

Wildfires can cause widespread concern and disruptions even in cases where physical damages have been prevented. Smoke, closed roadways, and infrastructure disruptions may interfere with ordinary life and local economy. Wildfires are particularly damaging to the environment. Wildfires leave black soot, deposits of peat, smolder, and charcoal-like ground cover that can contaminate the soil and underground water table. These events



also cause dramatic changes in vegetation, eliminating some species or causing others to appear where they were not present before the fire.

Wildfire Risk to Communities)

Risk to homes in US Population

Figure 22. Relative Wildfire Risk to Kentucky Homes (Source: USGS

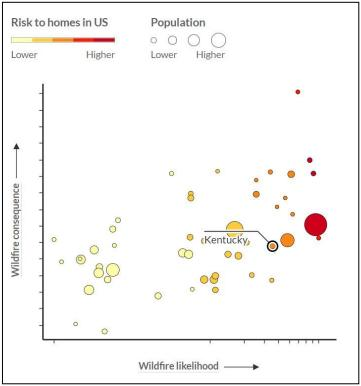


Figure 43 represents a graph of wildfire likelihood and wildfire consequences in terms of risks to homes in the United States and population size. Kentucky has a high wildfire risk with mild wildfire consequences and a medium populations size as compared to other states.

According to the USDA Forest Service, populated areas in Kentucky have, on average, greater risk than 72% of states in the United States (Figure 22) Counties in eastern Kentucky are particularly vulnerable to wildfires. Populated areas in Breathitt County have, on average, a greater wildfire likelihood than 93% of counties in Kentucky and 98% of the United States. Furthermore, individuals living in poverty have elevated fire risk and may require additional support recovering from a disaster. As of 2021, 27.9% of Breathitt County residents live in poverty according to the U.S. Census Bureau, a ratio above the national and State average.

⁵⁷ National Fire Protection Association



Over the last several decades, climate conditions have grown hotter and drier, which creates more fuel for fires to burn hotter and travel faster. Another aspect that warmer temperatures have on the landscape is they allow non-native creatures to travel to and survive in areas they previously found uninhabitable. One example of a problematic species is the invasive bark beetle. Climate change has eliminated the seasonal cold spells that would normally kill off the beetles. Bark beetles have killed 100,000 square miles of trees across western North America in the last 20 years. Dead trees serve as tinder for wildfires. With increased fire vulnerability, it is critical to protect the health of Kentucky's vast forest resources.

2.9.5 Indispensable Services

Indispensable services are those that enable the continuous operation of critical business and government functions and/or are critical to human health and safety and economic security. Area Development District (ADD) staff have identified critical facilities within each ADD's Hazard Mitigation Plan. Critical facilities that correspond with several of FEMA's community lifelines, including safety and security; food, water, and shelter; health and medical; communication; and hazardous materials are included in Table 60 for all identified counties.

Table 55. Critical Facilities, Identified and MID Counties

ADD	County	Fire Stations	Police Stations	Emergency Operations Center	Hospitals	Schools	Water and Wastewater Treatment Plants	Total # of Critical Facilities
BSADD	Floyd	18	4	0	3	16	10	51
	Johnson	15	2	0	1	14	3	35
	Magoffin	8	2	0	0	6	2	18
	Martin	5	2	0	0	7	2	16
	Pike	22	2	0	2	25	3	54
BGADD	Lincoln	13	6	0	2	11	0	32
	Powell	2	1	1	0	6	0	10
CVADD	Clay	10	1	1	1	10	0	23
	Harlan	23	9	0	12	20	10	74
	Whitley	10	3	1	6	18	14	52
KRADD	Breathitt	5	2	1	1	12	11	32
	Knott	3	1	1	0	6	0	11
	Lee	4	2	1	0	5	0	12
	Leslie	6	2	1	1	7	0	17
	Letcher	7	4	1	2	12	0	26
	Owsley	2	2	1	0	3	0	8
		Fire	Police	Emergency Operations			Water and Wastewater Treatment	Total # of Critical Facilities



	County	Stati ons	Stations	Center	Hospitals	Schools	Plants	
	Perry	9	2	1	1	19	0	32
	Wolfe	2	1	0	0	7	1	11
LCADD	Casey	8	2	0	3	Not reported	22	35
	Cumberl and	5	2	0	3	Not reported	26	36

Table 55 outlines the number of critical facilities—including fire stations, police stations, EOCs, hospitals, schools, and water and wastewater treatment plants—in the MID counties in Kentucky.

2.9.6 Conclusion

As this Mitigation Needs Assessment makes clear, there are at least 10 natural hazards that pose a considerable risk to Breathitt, Knott, Letcher, Perry, and Pike Counties. These counties were HUD-identified as most impacted and distressed by the 2022 severe storm, flooding, landslide, and mudslide events. By characterizing these hazards in terms of their frequency and each county's vulnerability, DLG and its subrecipients can draw on this needs assessment to identify current and future hazards in these communities and target CDBG-DR funds toward cost-effective solutions to mitigate them over the long term. In addition, this assessment will inform all CDBG-DR programs and activities undertaken as part of this allocation such that, at a minimum, they do not exacerbate hazards but rather, serve to lessen their impacts.



3

General Requirements



3 General Requirements

3.1 Citizen Participation

3.1.1. Outreach and Engagement

In the development of this disaster recovery Action Plan, DLG conducted a survey of communities, organizations, tribal authorities, and citizens to better understand the remaining unmet needs and recovery ideas. The survey was posted on DLG's website in 2023 and is still available. The survey was discussed at disaster recovery meetings, sent to DLG field staff to share with communities and citizens, and discussed at the DLG Annual Governor's Conference in August 2023

To gather feedback from groups least likely to participate in the survey process, such as racial/ethnic minorities, people with special communication needs, and persons in other protected classes, the Commonwealth took various steps on outreach:

- DLG shared the survey questions with the Kentucky Area Development Districts, (ADDs), counties, cities, and field offices. These entities are familiar with the impacted areas and were able to advertise the survey in impacted communities to specific vulnerable and distressed populations.
- DLG issued press releases notifying the public about the CDBG-DR award and the purpose of the funding. DLG requested community input from local governments, citizens, and organizations directly affected by the disasters. Press releases were posted on the website and disseminated through social media accounts.

The community survey generated more than 308 responses from the disaster-declared counties. Most respondents were from Breathitt & Perry Counties. The survey allowed respondents to select all answers that applied to them when asked how they were impacted. Some selected more than one answer. About half reported living in a community impacted by the storm, while more than one-quarter of responses included having significant property damage and loss of property and being permanently displaced from their home. Less than one percent of respondents who were evacuated from their homes returned to little or no property damage. From the survey, the most severely impacted and having the hardest recovery were elderly and disabled individuals, renters, low-income households, middle-income families who were underinsured or uninsured, those who were still unable to find housing, and small businesses.

Several recovery principles were presented, and the survey asked respondents to select whether they agreed or disagreed and why. The majority of respondents agreed with the following principles presented:

Build back better: Rebuild homes and communities so they are better prepared to



withstand future disasters.

- Housing and community recovery go together: A complete recovery means survivors
 of the storm in 2022 have appropriate housing and impacted communities have
 resources to address their needs.
- Advance equity and racial justice: Prioritize those who face the greatest challenges for recovery.

There were respondents who disagreed with the last principle about prioritizing those who face the greatest challenges for recovery. There were many comments about how people impacted by the storms should be treated equally and how assistance should be based on need versus a certain identity. Economic Development, bank erosion, access ways, debris removal, acquisition of property, Infrastructure, dredging creeks and road repairs were the top suggestions for other guiding principles. 93% of respondents agreed that the biggest need for recovery from the 2022 storms is to rebuild housing. These themes of housing and business assistance were incorporated into the recovery programs as outlined in this Action Plan.

Respondents were also asked to prioritize programming on a scale of 1 to 5, with 5 being the highest rank or score a program could receive. Housing recovery assistance for LMI households ranked the highest, with an average score of 4.4. The next highest rank was for housing recovery assistance for residents of all incomes with a score of 4.36, followed by new construction with a score of 4.33. Finally, rehabilitation of existing homes and infrastructure investments with hazard mitigation scored 4.30 and 4.24a, respectively. Acquisition, debris removal, bank erosion, dredging creeks, bridges, affordable housing, business assistance, tree restoration, , intermediate assistance for food and personal items, rental assistance until permanent housing is secured, infrastructure and flood mitigation, and storm shelters where among the top priorities listed in the additional response section of the survey.

In the survey, DLG asked respondents to share their thoughts on how DLG can work with those impacted and local groups to help residents gain access to the resources and support they need to recover. Responses included good communication and an advertisement plan, making applications for funding straightforward and the process easy to understand, engage in community meetings, work thru local food pantries, reach out to the senior citizen population, help with insurance issues, and bringing the assistance down to the neighborhood level. DLG also asked about the top barriers to recovering fully; among the top responses were building on mountainous regions and the financial limitations with doing so, funding and cleaning the creeks and streams, access to funds and information, lack of carpenters/contractors to do the work, availability of land to build on, issues with the FEMA process, contractors who are overwhelmed, insurance company issues, lack of affordable housing, not enough storm shelters, and predatory lenders.

People who took the survey were asked to imagine their community 5 years after the storm. Respondents envisioned that, if recovered well, their communities would be restored and replaced, businesses restored, creeks dredged and cleaned, equal housing for all, bridges repaired everyone who needed jobs would have one; there would be an adequate number of flood safe; new housing would be built; and the community would



come together and help each other.

A second survey targeting city and county officials was released at the same time and received 8 responses. Most respondents agreed with the recovery principles (build back better, housing and community recovery go together, and advance equity and racial justice), Additional comments for guiding principles included themes of resiliency and strengthening businesses, downtowns, and infrastructure as well as addressing the cause of increased flooding and having streams and creeks dredged, and relocation of individuals in flood plains. Respondents were also asked to rank recovery priorities. The highest ranked recovery priority was infrastructure investment with hazard mitigation, with an average score of 4.75 out of 5. The next highest was housing recovery assistance for LMI individuals and new construction of housing, with a score of 4.50. Then the following received ascending scores: housing recovery assistance for residents of all incomes (4.38) and rehabilitation of existing homes (4.00). When asked how DLG can work with respondents and local groups to help residents gain access to resources and support that the community needs to recover, responses included additional technical assistance to local communities, advertising and being visible, and working with local organizations and recovery groups. Finally, the overwhelming result of when asked about the top barriers to recovering fully were funding and resources. Other responses include lack of space to rebuild and the need for more construction companies to accomplish the goal of building back.

DLG also consulted with disaster-affected residents, stakeholders, local governments, public housing authorities, and other affected parties in the surrounding geographic area to ensure the consistency of disaster impacts identified in the plan and to confirm that the plan and planning process were comprehensive and inclusive.

Through these consultation meetings, DLG was able to gather data, experiences, and community insight to develop an initial unmet needs assessment. All engagements were either conducted virtually or in-person, and surveys were submitted by each city and community organization. Table 61 shows the consultation events held to date.

Table 61. Table of Engagements/Consultations

Date	Meetings/Attendees		
July 28, 2022	phone calls with Kentucky Ky Local Officials		
July 29, 2022	phone calls with Kentucky Ky Local Officials		
July 30, 2022	phone calls with Kentucky Ky Local Officials		
July 31, 2022	phone calls with Kentucky Ky Local Officials		
August 1, 2022	Mtg. with Rep. Angie Hatton-discuss water plant issues		
August 2, 2022	Commissioner and Chief of Staff accompanied Governor on tour of flooded communities		



August 3, 2022	Commissioner and Chief of Staff accompanied Governor on tour of flooded communities		
August 3, 2022	Bi-weekly meeting with Governor, Judges and Mayors - flood issues were discussed		
August 3, 2022	Bi-weekly meeting with Judges and Mayors - flood issues were discussed		
August 6, 2022	DLG staff assisted Governor's cookout at State parks for flood victims		
August 8, 2022	President Biden visited Eastern Kentucky flood areas		
August 12, 2022	Staff Meeting Regarding Fleming-Neon Water issues		
August 14, 2022	Bi-weekly Judges and Mayors Meeting		
August 15, 2022	Meeting to discuss CDBG-DR with staff		
August 16, 2022	Bi-weekly meeting with Governor, Judges and Mayors - flood issues were discussed		
August 16, 2022	Bi-weekly meeting to discuss infrastructure - flood issues were discussed		
August 16, 2022	East Kentucky Update with Governor		
August 24, 2022	Interagency Recovery Coordination meeting with Emergency Management Director Slinker		
August 25, 2022	Interagency Recovery Coordination Meeting - USACOE		
August 26, 2022	Bi-weekly Judges and Mayors Meeting		
August 26, 2022	Fleming Neon meeting with Kentucky River ADD		
August 28, 2022	Weekly DLG staff DR meeting		
August 28, 2022	Weekly Teams meeting with East Kentucky officials and Governor regarding recovery		
August 30, 2022	Meeting with Breathitt County Judge Executive and Joe Williams, Field Representative		
August 31, 2022	Bi-weekly Judges and Mayors Meeting		
September 4, 2022	Kentucky Transportation Cabinet debris Teams meeting		
September 6, 2022	DLG staff assisted Governor in Eastern Ky with Travel Trailer update		
September 14, 2022	Bi-weekly meeting with Governor, Judges and Mayors - flood issues were discussed		



1	TEAM 🛹
k	ENTUCK
	DEPARTMENT FOR

September 15, 2022	DLG meeting with State Budget Director John Hicks regarding CDBG-DR program budget
October 10, 2022	DLG staff traveled with Lieutenant Governor for Eastern Ky travel Trailer update
November 2, 2022	Eastern Kentucky Housing Teams Meeting
November 22, 2022	Eastern Kentucky Housing Teams Meeting
January 25, 2023	Eastern Kentucky Housing Teams Meeting
February 8, 2023	Eastern Kentucky Housing Teams Meeting
February 22, 2023	Eastern Kentucky Housing Teams Meeting
March 4, 2023	DR discussion with Director, State and Federal Grants - DLG
March 22, 2023	Eastern Kentucky Housing Teams Meeting
March 28, 2023	DR meeting with Kentucky Housing Corporation
April 5, 2023	Eastern Kentucky Housing Teams Meeting
April 12, 2023	RSF Economic Coordination Meeting for Eastern Kentucky Flooding Event
April 19, 2023	Eastern Kentucky Housing Teams Meeting
May 8, 2023	DR meeting with Kentucky Housing Corporation
May 31, 2023	Eastern Kentucky Housing Teams Meeting

The Action Plan was posted on the DLG disaster recovery website https://kydlgweb.ky.gov/FederalGrants/16_DRP.cfm for the 30-day comment period. It was also available by mail for those who could not access the website version.

3.1.2 Public Hearings

Per the Federal Register's approach for CDBG-DR, at least 1 public hearing in 1 of the HUD-identified MID areas is required during the 30-day comment period to obtain citizens' views and to respond to proposals and questions. The process below will be followed for a public hearing regarding the use of CDBG-DR funds or a substantial amendment.

The public hearing (whether in-person, virtual, or hybrid) will be held at a time and accessible location convenient to potential and actual beneficiaries, and with accommodations for persons with disabilities and LEP persons.

DLG held two public hearings. The public hearings were held during the 30 day public comment period. The first public hearing was held on November 29th in Hazard at 5:30 pm. The meeting was held in the Kentucky River Area Development office. The meeting



was available in-person and virtually. The second public hearing was held on November 30th in Prestonsburg at 5:30 pm. The meeting was held in the Big Sandy Area Development office. The meeting was available in-person and virtually.

The public was encouraged to attend. Along with the hearing, DLG provided key information and recorded presentations on the Action Plan and the funded programs on its disaster recovery website.

Several comments were received during the public comment period. Please see section 5 for a summary of the public comments and responses.

3.1.2.1 Effective Communication

DLG will ensure that all residents have equal access to information, including persons with various types of disabilities and LEP persons. As required, DLG shall make critical documents (e.g., the Action Plan, Citizen Participation Plan, Quarterly Progress Reports) available in a form accessible to LEP persons and persons with disabilities. DLG will take the following steps to identify the LEP persons who need language assistance and identify how language assistance will be provided:

- Using a four-factor analysis to determine the appropriate level of language access for each of its CDBG-DR programs and ensure meaningful access by LEP individuals to critical services.
- 2. Translating vital documents based on a justified need to facilitate the participation of key populations of limited English speakers.
- 3. DLG will provide oral translation for LEP clients during public hearings to facilitate participation in those hearings.
- 4. Posting vital materials on the public website and ensuring documents are compliant with Section 508 regulations.
- DLG's subrecipients must provide language assistance services that result in timely, accurate, and effective communication at no cost to LEP clients and/or their beneficiaries.

The published Language Access Plan will provide details on how DLG will conduct this work. By improving accessibility, DLG intends to increase participation in its programs and activities by LEP persons, individuals from underserved communities, and persons with disabilities.

Further details can be found in the <u>Public Website</u> and <u>Amendments</u> sections in this chapter.

There are multiple methods for the public to contact DLG. As programs are launch, applicants will be able to get information about the status of their application by contacting DLG. Those include:

Website: (link to general information section on website)
 https://kydlgweb.ky.gov/FederalGrants/16_DRP.cfm



Phone number: (502) 573-2382

• TTY and relay services: TTY 711; TDD 1-800-648-6056

Email: DLG.DR@ky.gov

• Fax: 502-227-8691

 Mail: Department for Local Government, ATTN: Office of Federal Grants: DR Team, 100 Airport Road 3rd Floor, Frankfort, KY 40601

3.1.3 Complaints

DLG or its subrecipients will provide a written response to each formal complaint within 15 working days of receipt of the complaint or will document why additional time for a response is needed.

- Formal complaints are written statements of grievance and include email, comments
 posted on the DLG website, and handwritten complaints. DLG shall detail the
 process and contact information (through the website or email) for submitting
 complaints in its program guidelines, application documents, and on the DLG
 website. DLG shall maintain a tracker for collecting and categorizing complaints
 through resolution.
- Informal complaints are verbal complaints. DLG and its subrecipients will attempt to resolve informal complaints; however, they are not subject to the written response process.
- Complaints alleging violation of fair housing laws will be directed to HUD for immediate review. Complaints regarding fraud, waste, or abuse of funds will be forwarded to the HUD Office of the Inspector General Fraud Hotline (phone: 1-800-347-3735 or email: hotline@hudoig.gov).

All citizen complaints relative to Fair Housing/Equal Opportunity violations involving discrimination will be forwarded to the Department of Law and Public Safety, Office of the Attorney General, Division on Civil Rights. To file a fair housing complaint in Kentucky, please contact:

Name: Kentucky Commission on Human Rights

Address: 332 W. Broadway, Suite 1400, Louisville, Kentucky 40202

Main Line: (502) 595-4024Main Fax: (502) 696-5230

• Email: kchr.mail@ky.gov

DLG's fraud, waste, and abuse policy will be available on the CDBG-DR Recovery website.

DLG or its subrecipients will include a written appeals process within each set of program guidelines. The appeals processes will include but are not limited to:

The process for submitting, tracking, and resolving a written appeal to the

organization administering the program (DLG or its subrecipients), to include whether an appeals committee will be established to review and/or rule on appeals.

KENTUCKY

- The documentation required when submitting an appeal.
- The timelines for reviewing and providing a response to the appeal.
- Clarification on what may or may not be appealed.

Generally, policies that have been approved and adopted within program guidelines may not be appealed. DLG and its subrecipients do not have the authority to grant an appeal to a regulatory, statutory, or HUD-specified CDBG-DR requirement.

To contact DLG about a complaint follow the specific information available in the program policy and procedures or contact:

- Website: (link to complaint section on website)
 https://kydlgweb.ky.gov/FederalGrants/16_DRP.cfm
- Phone number: (502) 573-2382
- TTY and relay services: TTY 711; TDD 1-800-648-6056
- Email: DLG.DR@ky.gov
- Fax: 502-227-8691
- Mail: Department for Local Government, ATTN: Office of Federal Grants: DR Team, 100 Airport Road 3rd Floor, Frankfort, KY 40601

3.2 Public Website

In accordance with <u>87 FR 31636</u> Section III.A.1.a, the Commonwealth of Kentucky will maintain a comprehensive, accessible website regarding all disaster recovery activities that utilize CDBG-DR funds. This website will serve as a central source of information for applicants and the public to ensure ease of access of information and overall transparency. To do this, the Commonwealth of Kentucky will ensure the website is accessible to persons with disabilities and LEP persons. Additionally, the Commonwealth of Kentucky will take all reasonable steps to ensure meaningful access to its programs and activities by LEP persons, including members of protected classes, vulnerable populations, and individuals from underserved communities, as described in Section III.D.1.d of the Consolidated Notice.

The lead agency to manage this website will be the DLG. Additionally, the website will be updated at a minimum on a quarterly basis. Information that will be available on the website will include:

- Action Plan and amendments
- Performance reports
- Citizen Participation Plan
- Procurement policies and procedures
- All executed contracts that will be paid with CDBG-DR funds
- A summary that includes the description and status of services or goods currently

being procured by the grantee or the subrecipient (e.g., phase of procurement, requirements for proposals).

KENTUCKY

• Fraudulent Activity Notices that will include possible fraudulent activity, how the fraud can be avoided, and which local or State agencies to contact to take action.

The disaster recovery website can be found here: Kentucky DLG - DRP Grants

3.3 Amendments

Over time, recovery needs will change. Thus, DLG will amend the disaster recovery Action Plan as often as necessary to best address long-term recovery needs and goals. This plan describes proposed programs and activities. As programs and activities develop, an amendment may not be triggered if the program or activity is consistent with the descriptions provided in this plan. When unmet needs and program descriptions or other sections rise to the level of requiring an Action Plan amendment, the Commonwealth will do the following:

- Ensure that the current version of the Action Plan is accessible for viewing as a single document, with all amendments, so that the public and HUD do not have to view and cross-reference changes among multiple amendments.
- Identify amendments by highlighting added or changed text and striking out deleted text.
- Include a table that clearly illustrates where the funds are coming from and where
 they are going. Include a revised budget allocation table that reflects the entirety of all
 funds, if applicable to the amendment.

3.3.1 Substantial Amendment

A change to this Action Plan is considered substantial if it meets the following criteria:

- Addition or deletion of any allowable activity described in the approved application
- Change in the planned beneficiaries or overall benefit requirement
- Change in program benefit or eligibility criteria
- The allocation or reallocation of more than \$10,000,000

The amendment will be posted on the CDBG-DR Recovery website for a 30-day public comment period. The amendment will be posted in adherence with the Americans with Disabilities Act and LEP requirements.

A substantial Action Plan amendment shall require the following:

- The Commonwealth will revisit the impact and needs assessment when moving funds from one program to another through a substantial amendment.
- A 30-day public comment period will include the following:
 - The Commonwealth will prominently post the Action Plan amendment on the <u>DLG Disaster Recovery website</u> https://kydlgweb.ky.gov/FederalGrants/16 DRP.cfm
 - The Commonwealth will afford residents, affected local governments, and other interested parties a reasonable opportunity to review the plan or substantial amendment.

The Commonwealth will identify and consider potential barriers that limit or prohibit equitable participation and will undertake reasonable measures to increase coordination, communication, affirmative marketing, targeted outreach, and engagement with underserved communities and individuals, including persons with disabilities and LEP persons. This includes the following:

KENTUCKY

- The Action Plan amendment will be translated according to the CDBG-DR
- Language Access Plan
- The Action Plan amendment will be posted in a way that meets all accessibility requirements
- The Commonwealth will review and respond to all written and oral public comments received. Any updates or changes made to the Action Plan in response to public comments shall be clearly identified in the Action Plan and amendments. The public comments also will be submitted to HUD with the final Action Plan amendment.
- Submit to HUD for approval
- Receipt of approval from HUD

3.3.2 Non substantial Amendment

A non substantial amendment is an amendment to the plan that includes technical corrections and clarifications and budget changes that do not meet the monetary threshold for substantial amendments to the plan. The amendment does not require posting for public comment. DLG will notify HUD 5 business days before the change is effective. All amendments will be numbered sequentially and posted to the website into one final, consolidated Action Plan.

3.4 Displacement of Persons and Other Entities

To minimize the displacement of persons and other entities who may be affected by the activities outlined in this Action Plan, DLG and subrecipients will coordinate with applicable agencies and entities to ensure that all programs are administered in accordance with the Uniform Relocation Assistance and Real Property Acquisition Act (URA) of 1970, as amended (49 CFR Part 24), and Section 104(d) of the Housing and Community Development Act of 1974, as amended, and implementing regulations at 24 CFR Part 570.496(a).

These regulations and requirements apply to both property owners and tenants in the event that proposed projects cause the displacement of persons or other entities. DLG will include detailed policies and procedures for when proposed programs or projects could potentially cause the displacement of people or other entities. DLG also will budget to cover the costs involved in implementing those policies and procedures. Currently, it is not anticipated that the proposed programs will cause displacement.

DLG has drafted a disaster recovery Residential Anti displacement and Relocation Assistance Plan (RARAP) that has been adapted to meet the URA, Section 104(d), and related waivers and the alternative requirements specified in the Consolidated Notice.

CDBG-DR funds may not be used to support any federal, State, or local projects that

seek to use the power of eminent domain, unless eminent domain is employed only for a public use.

KENTUCKY

The disaster displaced many residents, both tenants and homeowners, who are still looking for access to the housing market. Due to the limited stock of affordable housing, residents are finding it difficult to become first-time homebuyers or find suitable rental housing. The proposed programs in this Action Plan will address displacement due to the disaster by providing new housing opportunities.

3.5 Protection of People and Property

The Commonwealth of Kentucky will leverage CDBG-DR funds to build economic and disaster resilience into all recovery programs and activities. Some of the ways that the Commonwealth will do this are included in the sections below.

3.6 Elevation Standards

All structures, defined at 44 CFR 59.1, designed principally for residential use, and located in the SFHA (1% annual chance [or 100-year] floodplain) or equivalent FEMA data source, that receive assistance for new construction, reconstruction, rehabilitation of substantial damage, or rehabilitation that results in substantial improvement, as defined at 24 CFR 55.2(b)(10), must be elevated with the lowest floor, including the basement, at least 2 feet above the 1% annual chance floodplain elevation (base flood elevation). Structures that are elevated will meet federal accessibility standards.

Mixed-use structures with no dwelling units and no residents below 2 feet above base flood elevation must be elevated or floodproofed in accordance with FEMA floodproofing standards at 44 CFR 60.3(c)(3)(ii) or a successor standard up to at least 2 feet above base flood elevation.

Nonresidential structures, including infrastructure, will also be elevated to the standards described above.

If a critical action structure is in a 500-year floodplain, the structure must be elevated or floodproofed (in accordance with FEMA floodproofing standards at 44 CFR 60.3(c)(2)-(3) or successor standard) to the higher of the 500-year floodplain elevation or 3 feet above the 100-year floodplain. Critical actions are described as any activity for which even a slight chance of flooding would be too great because such flooding might result in loss of life, injury to persons, or damage to property. Examples might include hospitals, nursing homes, emergency shelters, police stations, and fire stations. In addition to the elevation standards described in this section, DLG will comply with applicable State and local codes and standards for floodplain management, including elevation, setbacks, and cumulative substantial damage requirements.

If the 500-year floodplain or elevation is unavailable, and the Critical Action is in the 100-year floodplain, then the structure must be elevated or floodproofed at least three feet above the 100-year floodplain elevation. Activities subject to elevation requirements must comply with applicable federal accessibility mandates.

The cost of elevation will be included as part of the overall cost of rehabilitation or replacement of a property. It is estimated that the costs will depend on the location, the size of the unit, and the level to which the property must be elevated. For single-family residences, if a home is within a 100-year floodplain, DLG will ensure the reasonableness of elevation costs by analyzing multiple bids from contractors, cost estimating software, and/or examples of comparable costs to elevate in similar markets.

KENTUCKY

If a project is funded by FEMA and CDBG–DR funds as the non-Federal match and a structure needs to be elevated, the alignment of HUD's elevation standards with any alternative standard allowed by FEMA may not be feasible and may not be cost reasonable. HUD establishes an alternative requirement for the use of an alternative, FEMA-approved flood standard instead of the elevation requirements. This alternative requirement applies when CDBG–DR funds are used as match for FEMA assistance, the FEMA project commenced before HUD's obligation of CDBG–DR funds, and the grantee has demonstrated that implementation costs of the required CDBG–DR elevation or flood proofing requirements are not reasonable costs.

3.7 Flood Insurance Requirements

Assisted property owners must comply with flood insurance requirements. HUD-assisted homeowners for a property located in an SFHA must obtain and maintain flood insurance in the amount and duration prescribed by FEMA's National Flood Insurance Program (NFIP). DLG may not provide disaster assistance for the repair, replacement, or restoration of a property to a person who has received federal flood disaster assistance that was conditioned on obtaining flood insurance but then that person failed to obtain it or allowed their flood insurance to lapse for the property. DLG is prohibited by HUD from providing CDBG-DR assistance for the rehabilitation or reconstruction of a house if the following conditions are met:

- The combined household income is greater than 120% AMI or the national median,
- The property was located in a floodplain at the time of the disaster, and
- The property owner did not maintain flood insurance on the damaged property.

To ensure adequate recovery resources are available to LMI homeowners who reside in a floodplain but who are unlikely to be able to afford flood insurance, LMI homeowners may receive CDBG-DR assistance if:

- The homeowner had flood insurance at the time of the qualifying disaster and still
 has unmet recovery needs, or
- The household earns less than 120% AMI or the national median and has unmet recovery needs.

DLG and its subrecipients will implement procedures and mechanisms to ensure that assisted property owners comply with all flood insurance requirements, including the purchase and notification requirements described below:

• Flood insurance purchase requirements for funds used to rehabilitate or reconstruct existing residential buildings in an SFHA (or 100-year floodplain).



- Federal assistance to owners remaining in a floodplain.
- Prohibition on flood disaster assistance for failure to obtain and maintain flood insurance.
- Prohibition on flood disaster assistance for households above 120% of AMI for failure to obtain flood insurance.
- Responsibility to inform property owners to obtain and maintain flood insurance

3.8 Construction Standards

DLG will work with other State agencies including the Department of Housing, Building, and Construction within the Public Protection Cabinet and the Kentucky Housing Corporation to develop guidelines that will require quality inspections and code compliance inspections on all projects and places, with an emphasis on high-quality, durable, sustainable, and energy-efficient construction methods and materials. Site inspections will be required on all projects to ensure quality and compliance with building codes.

All rehabilitation, reconstruction, or new construction must meet an industry-recognized standard that has achieved certification under at least one of the following programs:

- ENERGY STAR® (certified homes or multifamily high rise)
- Enterprise Green Communities
- LEED (new construction, homes, midrise, existing building operations and maintenance, or neighborhood development)
- ICC 700 National Green Building Standard®
- U.S. Environmental Protection Agency (EPA) Indoor airPLUS
- Equivalent or higher Kentucky energy efficiency standards
- Any other equivalent comprehensive green building standard program acceptable to HUD

Additionally, all such covered construction must achieve a minimum energy efficiency standard, such as:

- ENERGY STAR (certified homes or multifamily high-rise)
- DOE Zero Energy Ready Home
- EarthCraft House/Multifamily
- Passive House Institute Passive Building or EnerPHit certification
- Greenpoint Rated New Home/Existing Home
- Earth Advantage New Homes
- Any other equivalent energy efficiency standard acceptable to HUD.

DLG will specify the standards that will be used within each set of program guidelines.

For the rehabilitation of non substantially damaged residential buildings, DLG will follow the guidelines to the extent applicable as specified in the HUD Office of Community Planning and Development (CPD) Green Building Retrofit Checklist. When older or obsolete products are replaced as part of rehabilitation work, the rehabilitation is

required to use ENERGY STAR-labeled, WaterSense-labeled, or Federal Energy Management Program-designed products and appliances.

For infrastructure projects, DLG will encourage, to the extent practicable, the use of green infrastructure design and implementation, such as those issued by:

- EPA through their Green Infrastructure Design and Implementation guidance
- HUD through their Green Infrastructure and Sustainable Communities Initiative

The term "substantial damage" applies to a structure in an SFHA or floodplain for which the total cost of repairs is 50% or more of the structure's market value before the disaster occurred, regardless of the cause of the damage.

All projects will be subject to cost reasonableness standards as outlined in the policies and procedures of the applicable program specific to the applicable activity.

3.9 Contractors Standards

Contractors selected to carry out recovery and resilient activities will make every effort to provide opportunities to LMI persons by providing resources and information to notify Section 3 individuals and businesses about opportunities in the community. Grantee or subrecipients may elaborate on specific steps to promote Section 3.

DLG will undertake the following efforts to help meet its Section 3 goals:

- Ensure that Section 3 requirements are outlined in all applicable contracts and subrecipient agreements.
- Build the capacity of stakeholders, including subrecipients and contractors, to meet
 Section 3 standards through technical assistance, tools, and guidance.
- Designate a Section 3 coordinator who will manage, support, and facilitate an
 effective Section 3 program, and who will be able to effectively communicate
 program requirements to stakeholders.

DLG will report Section 3 accomplishments in the Disaster Recovery Grant Reporting (DRGR) system.

The Commonwealth also has a Minority and Women Business Enterprise Certification Program. The program encourages growth among Kentucky businesses owned by women and minorities and assists those businesses with expanding their markets. The Minority and Women Business Enterprise Certification Program, along with Kentucky's SMALL BUSINESS CONNECTion Database, helps facilitate the development of womenand minority-owned businesses in Kentucky. DLG will promote the Minority and Women Business Enterprise Certification Program.

Recovery programs implemented by DLG and its subrecipients will incorporate uniform best practices of construction standards for all construction contractors performing work in all relevant jurisdictions. All contractors are statutorily required to be licensed and registered with the Department of Housing, Building, and Construction within the Public Protection Cabinet. Construction contractors will be required to carry the required licenses and insurance coverage for all work performed, and contractors will be required

to provide a warranty period for all work performed. DLG will outline contractor requirements in the respective program guidelines that address procurement, bonding, wage rates, Section 3 requirements, and any other requirements necessary to ensure the work is completed and in compliance with local, State, and federal regulations.

Contractors' standards, warranty periods, and warranty notification periods will be detailed in the respective policies and procedures documents and will pertain to the scale and type of work being performed, including the controls for ensuring that construction costs are reasonable and consistent with market costs at the time and place of construction.

Rehabilitation contract work provided through a program included in this Action Plan may be appealed by homeowners whose property was repaired by contractors under the Commonwealth's control.

In addition, DLG will provide information on reporting contractor fraud or illegal activities in their applicable program guidelines. The Attorney General of Kentucky has set up multiple ways to file a report:

- Citizens can call 502-696-5485 to report any suspected fraud
- Suspected price gouging can be reported to https://secure.kentucky.gov/formservices/AttorneyGeneral/PriceGougingComplaintForm
- Scams can be reported to https://secure.kentucky.gov/formservices/AttorneyGeneral/ScamReport
- The Attorney General's Consumer Protection hotline remains active and can be reached by calling 1-888-432-9257

The Attorney General's office has a list of natural disaster scams with tips on how to avoid these common scams.

The processes for homeowners to submit appeals for rehabilitation work, as well as complaints such as contractor fraud, poor quality work, and associated issues, will be detailed within each respective set of program guidelines.

3.10 Preparedness, Mitigation, and Resilience

3.10.1 Design Programs That Protect People and Property from Harm

The primary focus of the housing recovery program is to provide relief for those affected by disasters while complying with all CDBG-DR requirements and addressing recognized impediments to fair housing choice as required under the Fair Housing Act. Assistance may be provided to eligible applicants under a variety of housing option activities, including rehabilitation, reconstruction, new construction, demolition, elevation, hazard mitigation, down payment assistance, and storm hardening of homeowner and rental housing units, as allowable. All housing activities should consider the following objectives:

- Provide high-quality, durable, resilient, mold-resistant, energy-efficient, decent, safe, and sanitary housing that meets Green Building Standards and mitigates the impact from future disasters.
 - Resilient measures may include elevating the first floor of habitable area,

 breakaway ground floor walls, reinforced roofs, storm shutters, and debris impactresistant windows, as well as other measures.

KENTUCKY

- Rental units also will follow safe, decent, and sanitary requirements in the impacted areas identified in the HUD-approved Action Plan.
- Prioritize households while affirmatively furthering fair housing for the following:
 - Families with children under age 18
 - Elderly households
 - Disabled households
 - Veteran populations
- Emphasize housing choices and designs to reduce maintenance and insurance costs, as well as provide independent living options.
- Make improvements to reduce the possibility of property damage, personal and commercial hardship, and long-lasting monetary burdens.

3.10.2 Emphasize High Quality, Durability, Energy Efficiency, and Sustainability

For rehabilitation construction, the Commonwealth will follow the Department of Housing and Urban Development's CPD Green Building Retrofit Checklist to the extent applicable to the rehabilitation work undertaken, including the use of mold-resistant products when replacing surfaces such as drywall. When older or obsolete products are replaced as part of the rehabilitation work, rehabilitation is required to use ENERGY STAR-labeled, WaterSense-labeled, or Federal Energy Management Program-designated products and appliances or other equivalent.

3.10.3 Enforce Resilient Building Codes

DLG will require both quality inspections and code compliance inspections on all projects. Site inspections will be required on all projects to ensure quality and compliance with building codes. DLG will encourage and support subrecipients' efforts to update and strengthen local compliance codes to mitigate hazard risks due to high winds, tornados, and flooding where applicable. DLG, as necessary, will coordinate with the KYEM to provide technical guidance on hazard mitigation code examples.

3.10.4 Fund Feasible, Cost-Effective Measures

DLG will require that applicants demonstrate that projects (1) address a problem that has been repetitive or a problem that poses a significant risk to public health and safety if left unsolved; (2) cost less than the anticipated value of the reduction in both direct

damages and subsequent negative impacts on the area if future disasters were to occur; (3) have been determined to be the most practical, effective, and environmentally sound alternative after consideration of a range of options; (4) contribute, to the extent practicable, to a long-term solution to the problem it is intended to address; and/or (5) consider long-term changes to the areas and entities it protects and have manageable future maintenance and modification requirements.

3.10.5 Make Land Use Decisions to Reduce Future Risks

The legislature of the Commonwealth of Kentucky has in Kentucky Revised Statute

(KRS) Chapter 100 delegated to local government units the authority to adopt regulations designed to promote the public health, safety, and general welfare of its citizenry. While the elected body has the power to adopt the zoning ordinance, the responsibility for overseeing the preparation of the ordinance falls to the local planning commissions. The statute permits three types of local planning units with commissions: independent, joint, and regional.

KENTUCKY

The planning commission of each unit is required to prepare a comprehensive plan, which serves as a guide for public and private actions and decisions to assure the development of public and private property in the most appropriate relationships. The elements of the plan may be expressed in words, graphics, or other appropriate forms. They will be interrelated, and each element will describe how it relates to each of the other elements.

Additionally, the Commonwealth established 15 Area Development Districts (ADDs) through KRS Chapter 147A that guide local communities in conducting the necessary research and studies and coordinate and cooperate with all appropriate groups and agencies in order to develop, and adopt and revise when necessary, a district development plan or series of plans including but not limited to the following districtwide plan elements: goals and objectives; water and sewer; land use; and open space and recreation. The plans serve as a general guide for public and private actions and decisions to assure the development of public and private property in the most appropriate relationships. The districts are placed under the direction of regional planning councils.

One of an ADD's critical functions is to coordinate local hazard mitigation plans. ADDs will review and approve comprehensive plans from each local planning commission and will help develop regional hazard mitigation plans that incorporates local hazard mitigation plans for the Commonwealth's hazard mitigation plans. The plans use the best available data to identify risks and are used to inform land use decisions. At a minimum, hazard mitigation plans are updated every 5 years.

DLG will require local governments to demonstrate how their projects or activities fit into local or regional mitigation plans, the Commonwealth's mitigation plan, existing risk mapping, and connection to this Action Plan's mitigation assessment.

3.10.6 Increase Awareness of Hazards

Seeking input from stakeholders and communities around the Commonwealth is an important component of the planning process. DLG used a variety of methods to inform local officials and the public on the purpose and goals of mitigation; understanding risks, threats, and hazards in MID areas; and gathering feedback on how to craft programs that will meet the needs of communities as quickly as possible. In addition to gaining feedback, this process helped local stakeholders and members of the public understand what to expect from CDBG-DR funding and allowed them to play a key role in shaping the outcomes of this plan. The outreach methods, along with the feedback obtained, include webinars, a survey of community and citizens, and stakeholder meetings.

DLG is committed to ensuring environmental justice in minority, low-income, refugee,



and immigrant populations. Members of these populations are encouraged to participate in DLG's outreach efforts and provide valuable input on the needs and priorities of their communities. To ensure adequate public participation and access to information as required by Executive Order 12898, DLG will solicit public recommendations in developing and implementing environmental justice strategies, use public documents that are concise and understandable, and translate appropriate public documents for LEP persons.

DLG also will provide meaningful opportunities for public participation throughout the environmental review process, as required by guidance from the Council on Environmental Quality.

DLG's subrecipients receiving CDBG-DR funds are considered responsible entities and must complete an environmental review of all project activities under 24 CFR Part 58 prior to obligating any project funds. After subrecipients complete environmental review(s) pursuant to 24 CFR part 58 and receive from HUD an approved Request for Release of Funds and certification (as applicable) or adopts another Federal agency's environmental review and receives from HUD (or the state) an approved Request for Release of Funds and certification (as applicable), subrecipients may draw down funds for an activity. Subrecipients will be required to post on their website the environmental reviews for public comment.

3.10.7 Develop the Risk Assessment

This Action Plan details how this funding will be allocated to reduce the effects of natural disasters and eliminate long-term risks to Kentuckians. The purpose of the mitigation risk assessment is to detail a strategy that (1) reduces the risks and vulnerabilities of people in hazard-prone areas through current technology; (2) reduces the potential impact of natural disasters on new and existing properties, infrastructure, and local economies; and (3) promotes education, outreach, and research and development programs to improve knowledge and awareness among citizens and industry about the hazards they may face and mitigation alternatives that can reduce vulnerabilities.

The focus on mitigation can result in cost savings that can used to fund more resilient work in local communities. As per FEMA's analysis on mitigation, local communities can save \$6 on average for every \$1 spent on federal mitigation grants.⁵⁸ This cost savings can be attributed to paying for risk-reduction practices or technologies that can prevent damage and increased costs from future disasters.

DLG has completed this risked-based Mitigation Needs Assessment to identify and analyze all significant current and future disaster risks that provide a substantive basis for the activities proposed in Section 4. The assessment utilized the findings of Kentucky's State Hazard Mitigation Plan; data and research acquired from essential data

resources; and consultation with public, private, and nonprofit stakeholders to arrive at a

⁵⁸ FEMA: Natural Hazard Mitigation Saves Interim Report

thorough assessment of the hazards that pose substantial risk of loss of life, injury, damage, and loss of property, along with suffering and hardship.

KENTUCKY

3.10.8 Use the Hazard Mitigation Plan

The Commonwealth of Kentucky's 2018 Hazard Mitigation Plan (HMP) is the most recent risk assessment completed through the FEMA hazard mitigation planning process and is the starting point for the Action Plan's risk-based Mitigation Needs Assessment. The HMP was completed by the Kentucky Division of Emergency Management, which focuses on emergency management and the hazards faced by Kentuckians and provides a mitigation strategy for the Commonwealth. The purpose of the HMP is to reduce death, injuries, and property losses caused by natural hazards in Kentucky. The 2018 HMP identifies hazards based on the history of disasters within the Commonwealth and lists goals, objectives, strategies, and actions for reducing future losses.

This assessment utilizes the findings of Kentucky's HMP; data and research acquired from essential data resources; and consultation with public, private, and nonprofit stakeholders to arrive at a thorough assessment of the hazards that pose a substantial risk of loss of life, injury, damage, and loss of property, along with suffering and hardship.

3.10.9 Ensure Mitigation Efforts Are Cost-Reasonable

All rehabilitation, reconstruction, and new construction work will be designed to incorporate the principles of sustainability, including water and energy efficiency, resilience, and mitigation against the impact of future disasters. DLG will—and will encourage its applicants to—incorporate preparedness and mitigation measures for rebuilding activities. This helps to ensure that communities build back safer and stronger than before the disaster. Incorporation of these measures also reduces costs in recovering from future disasters. Mitigation measures that are not incorporated into those rebuilding activities must be a necessary expense related to disaster relief, long-term recovery, and the restoration of infrastructure.

3.10.10 Support Long-Term Recovery Planning

DLG has an excellent relationship with local governments and will coordinate with the local governments to promote sound, sustainable, long-term recovery planning that has been informed through the evaluation of natural hazards. In preparing this Action Plan, DLG met with local governments, regional districts, nonprofits, and agencies.

Through these consultation meetings, DLG was able to gather data, experiences, and community insight to develop an initial unmet needs assessment. All engagements were either conducted virtually or in-person, and surveys were submitted by each city and community organization. Table 61 shows the consultation events held to date.

3.11 Broadband Infrastructure in Housing

Per 24 CFR 570.202, any substantial rehabilitation or new construction of a building



with more than four rental units will include the installation of broadband infrastructure, except when:

- The location of the new construction or substantial rehabilitation makes the broadband infrastructure infeasible,
- The cost of installing broadband infrastructure would result in a fundamental alteration of its program or activity or an undue financial burden, or
- The structure of the housing to be substantially rehabilitated makes installation of broadband infrastructure infeasible.

3.12 Cost-Effectiveness

The Commonwealth will establish policies and procedures to assess the costeffectiveness of each proposed program or activity to assist a household under any residential rehabilitation or reconstruction program or activity funded with CDBG-DR funds. Policies and procedures also will establish the criteria for determining when the cost of rehabilitation or reconstruction of the unit will not be cost-effective relative to other means of assisting the property owner.

As mentioned above, the existing housing stock is not affordable for the residents who need housing the most. Rehabilitating old and damaged housing may not be the most cost-effective way to resolve this problem. Reconstruction and constructing new housing using updated technologies and better energy-efficient materials will ensure that residents can own a home that is resilient and addresses the risks faced by the community.

DLG will define "demonstrable hardship" as experiencing conditions such as continued financial hardships, impacts from COVID-19 on the affordability of the housing stock, or residing in unsafe or unsanitary living conditions as a result of the 2022 disasters.

DLG defines a residential property as "not suitable for rehabilitation" if any of these conditions apply:

- The property is declared a total loss.
- Repairs would exceed 50% of the cost of reconstruction.
- Homes cannot be rehabilitated under existing agency policies and award caps due to legal, engineering, or environmental constraints such as permitting, extraordinary site conditions, or historic preservation.

The Commonwealth may provide exceptions to award maximums on a case-by-case basis and will include procedures within program guidelines on how the Commonwealth or its subrecipients will analyze the circumstances under which an exception is needed, and the amount of assistance necessary and reasonable.

Further, DLG and its sub-recipients will adhere to the uniform administrative requirements (2 CFR 200), that costs will be determined to be necessary and reasonable as defined by 2 CFR 200.404.



3.13 Duplication of Benefits

Section 312 of the Robert T. Stafford Disaster Relief and Emergency Assistance Act, as amended, generally prohibits any person, business concern, or other entity from receiving financial assistance with respect to any part of a loss resulting from a major disaster for which such person, business concern, or other entity has received financial assistance under any other program or from insurance or any other source. To comply with Section 312, DLG shall ensure that each program and activity provides assistance to a person or entity only to the extent that the person or entity has a disaster recovery need that has not been fully met.

Additionally, DLG will require that all sources (federal, state, local, and private) and amounts of funding received or estimated to be received will be documented prior to awarding CDBG-DR funds to the applicant.

Program policies will outline a process for preventing duplication. Further, any additional funds paid to applicant awardees for the same purpose as the assistance awarded after the CDBG-DR funded project is completed must be returned to DLG.

As per the Duplication of Benefits Policy, DLG and its subrecipients are subject to the requirements in Federal Register Notices explaining the duplication of benefits requirement (84 FR 28836 and 84 FR 28848, published June 20, 2019, or other applicable notices).



4

Grantee Proposed Use of Funds



4 Grantee Proposed Use of Funds

4.1 Overview

DLG is the lead agency and responsible entity for administering \$297,994,000 in CDBG- DR funds for recovery from the storm events in 2022. DLG will implement programs either directly or through a unit of general local government (UGLG), tribal authority, or local non-profits, as well as in partnership with subrecipients. All programs have been designed in accordance with HUD-eligible activities to meet HUD National Objectives and the requirements of the Consolidated Notice. These programs, along with the funding allocated to each, are outlined below.

Owner-Occupied Housing Assistance

Single-Family New Housing Construction with Homebuyer Assistance Owner-Occupied Rehabilitation/Reconstruction

Rental Housing Assistance

Multifamily Rental New Construction Rental Rehabilitation/Reconstruction

FEMA Non-Federal Cost Share

Public Services

Housing Counseling and Legal Aid Assistance

Economic Revitalization

Small Business Grant Program

Infrastructure

Public Infrastructure Stormwater Management Broadband Roads and Bridges Debris Removal Watershed Restoration

Planning and Administration

Resilience Planning Administration



4.2 Program Budget

Table 81. Program Allocations

Program Category	Program	Budget	HUD- Identified MID Budget (%)	Grantee- Identified MID Budget (%)	Percentage of Allocation	Maximum Award
Housing	Single-Family New Housing Construction	\$ 90,000,000	80%	20%	30%	\$200,000 per housing unit
Housing	Owner- Occupied Rehabilitation/ Reconstruction	\$ 24,905,300	80%	20%	8%	\$50,000 grant and up to \$50,000 additional as a loan.
Housing	Multifamily Rental New Construction	\$10,000,000	80%	20%	3%	\$200,000 per new rental unit;
Housing	Rental Rehabilitation/Rec onstruction	\$5,000,000	80%	20%	2%	\$100,000 per rehabbed unit
Economic Revitalization	Small Business Grant Program	\$3,000,000	80%	20%	1%	\$200,000 for operating costs; \$20,000 per job
Infrastructure and Other Activities	Public Infrastructure, Stormwater Management, Watershed Restoration, Broadband, Debris Removal, Roads, and Bridges	\$ 134,389,000	80%	20%	45%	\$10,000,000 per project
FEMA Non- Federal Cost Share Buyout Program	Buyout of Properties Located in Flood Plain	\$11,300,000	80%	20%	4%	
Public Services	Housing Counseling and Legal Aid	\$3,000,000	80%	20%	1 %	N/A
Planning	Resilience Planning	\$1,500,000	80%	20%	1%	\$25,000 to \$100,000
Administration	Administration	\$14,899,700	N/A	N/A	5%	N/A
TOTAL		\$297,994,000	\$238,395,200	\$59,598,800	100%	



4.3 Connection to Unmet Needs

 Benefit to Low to Moderate Income (LMI) persons: At least 70%—or \$208,595,800— of the allocation (less planning and administration costs) must be used for activities that benefit LMI persons.

4.4 Leveraging Funds

The Commonwealth of Kentucky understands the importance of leveraging all available funds and resources to increase its ability to address and mitigate major disasters. As a component of this Action Plan, DLG has coordinated across federal, State, and local organizations to gather information about other resources available for recovering from the 2022 designated disasters. The Commonwealth anticipates leveraging CDBG-DR funds with other funding sources, such as FEMA grants, SBA loans, and other State and local funds. CDBG-DR funds will be used to address critical unmet needs that remain after all other federal sources have been committed and exhausted to prevent any duplication of benefits.

In addition, to ensure coordination in funding and activities, the Commonwealth will utilize its strong interagency partnerships to ensure that information, program updates, and data are shared when necessary and utilize methods to reach vulnerable

populations, protected classes, persons experiencing homelessness, and those who are historically underserved.

DLG is committed to using CDBG-DR funds to address critical unmet needs that remain following the infusion of funding from other funding sources detailed below. Existing State resources and other funds from the disaster appropriation will be further examined to ensure that all available and viable funding is used where it is most needed and will be leveraged appropriately.

4.4.1 Interchangeability of Disaster Funds

HUD has authorized grantees that receive an award in this Allocation Announcement Notice and under prior appropriations to use those funds interchangeably and without limitation for the same activities related to unmet recovery needs in the MID areas resulting from a major disaster in a prior or future appropriation acts when the MID areas overlap and when the use of the funds will address unmet recovery needs of prior or future major disasters. There are overlapping HUD and State MIDs for



the 2021 and 2022 disaster events, DLG will determine as the programs progress if interchangeability of Disaster Funds will be utilized.

4.4.2 Commonwealth Funding

After the 2022 disasters, the Commonwealth of Kentucky moved quickly to set up relief funds and a centralized <u>resource website</u> to help those affected. Resources include but are not limited to sheltering, food sources, financial, insurance, and mental health assistance.

State Aid Funding for Emergencies (SAFE) Fund from Kentucky Senate Bill 1

The Senate passed a bill that created a fund that allocated \$212 million to cities, counties, and nonprofits to offset the cost of recovery. Costs incurred for debris clean- up, infrastructure replacement, relief for businesses, and temporary housing are eligible.

Team Eastern Kentucky Flood Relief Fund

Governor Beshear has established the Team Eastern Kentucky Flood Relief Fund to assist those impacted by the flooding and the severe weather system overnight on July 26, 2022. As of August, 2023, 41,500 donations have been received, totaling

\$13,200,000. The funds that have been raised have gone to funeral assistance payments (\$440,000) and over \$4 million in \$500 checks have been sent to survivors that were approved for any amount of FEMA assistance. \$1.175 million has been committed for building new homes (\$975,000) and home repair (\$200,000) with nonprofit partners. The remainder of the funding is committed to build homes in new high-ground communities. Donations are still being collected.

Kentucky Housing Corporation (KHC)

Kentucky Housing Corporation invests in affordable housing solutions by offering programs and services designed to develop, preserve, and sustain affordable housing throughout the Commonwealth. The disaster recovery resources page on KHC's website:

https://www.kyhousing.org/Programs/Pages/Kentuckians-In-Need.aspx is there residents recovering from the disaster can access housing-specific resources, such as finding immediate shelter for rent, contacting FEMA, and connecting with SBA. The Kentucky Housing Corporation also helps with foreclosure relief and FHA insurance for mortgages and home rehabilitation.



4.4.3 Federal Assistance and Private Insurance

Additional funding sources that are important to document for the purposes of leveraging disaster recovery funds and ensuring compliance regarding duplication of benefits include FEMA, SBA, and private insurance. Data specific to these sources were provided above in the unmet needs assessments. Summary information is provided here to document Kentucky DLG's research as it relates to leveraging available funding sources.

Table 82. FEMA IA, PA, and HMGP Assistance

FEMA Program	Approved FEMA Assistance	Total Approved Applications
Individual Assistance (IA)	\$103,255,263	7,292
Public Assistance (PA)	\$81,529,993	684
Hazard Mitigation Grant Program (HMGP)	\$113,915,814	156

Table 83. SBA Residential and Business Loans

SBA Loan Type	Loan Amount Issued
Residential Loans Executed and Awarded	\$9,246,800
Business Loans Executed	\$8,336,200

4.5 Program Partners

DLG will engage program partners through formal agreements, interagency agreements, and informal partnerships. It is critical for DLG to engage a spectrum of program partners so that programs are more accessible, understandable, and tailored to equitably meet the unmet needs of disaster-impacted residents and communities. When engaging in formal agreements for the administration or implementation of programs, DLG will ensure that recipients of CDBG-DR funds have the capacity and expertise to carry out the program activities included in their scope of work. DLG may help expand recipient capacity and will provide technical assistance and training to recipients on program requirements, applicable federal cross-cutting requirements and Commonwealth overlays, and reporting and performance requirements, and may allocate administrative funding, as appropriate, to do so.

Kentucky DLG plans to fund UGLGs such as cities and counties as well as tribal authorities, other state agencies, non-profit organizations, and/or political



subdivisions who will then award grant funds to citizens and projects within their communities. DLG will provide extensive CDBG-DR training as well as descriptive guidelines that each UGLG and tribe will need to follow as they administer and award funding in their communities. Understanding that for many UGLGs the burden of administering a CDBG-DR grant might be too much for existing staff, DLG plans to award administrative funding in the form of project delivery funds for them to hire qualified grant administrators. There is a long tradition in Kentucky through the regular CDBG program of communities hiring ADDs or other certified administrators. Proper administration of the CDBG-DR funds is critical to Kentucky's recovery, and DLG will work with their partners to ensure that all regulatory rules are followed in the implementation of the CDBG-DR funds.

4.5.1 Area Development Districts

The concept of ADDs originated in Kentucky in the early 1960s with the establishment of Area Development Councils. These councils were organized in all counties and ultimately served as the precursor for Area Development authorization. Landmark federal acts, such as the Appalachian Regional Development Act, a product of visionary Kentuckian John Whisman, and the Public Works and Economic Development Act of 1965, were passed with the intention of utilizing the Area Development network to administer and deliver needed federal resources to communities across the United States. These acts resulted in the creation of two new federal agencies: The Appalachian Regional Commission and the Economic Development Administration. In the period between 1966 and 1972, Kentucky formally created 15 ADDs to serve every county and municipality in the Commonwealth.

As mentioned in the previous section, the ADDs will assist the UGLG administer their awarded CDBG-DR funds. They will not only assist with regulatory compliance but will also be available to facilitate conversations with other partners, such as nonprofit community organizations that can assist communities implement CDBG-DR programs.

Further, the ADDs are designed to be essential in a necessary federal-State-local partnership, "the three-legged stool," which provides for the optimum synergy to advance real improvement in the quality of life for Kentucky citizens. This concept has effectively eliminated debilitating parochialism and serves as a model for public/private collaboration, convening public officials to discuss common public service challenges, and to cost-effectively deliver competent public administration assistance to State and local governments. This service legacy has now operated for more than 5 decades.



Programs and activities conducted by ADDs include:

- Workforce development
- Economic development
- Water/wastewater planning
- Transportation and infrastructure planning
- Healthcare and aging services
- GIS mapping
- Agriculture planning
- Tourism
- Broadband planning
- Hazard mitigation and disaster preparedness planning

4.5.2 Kentucky Housing Corporation

Kentucky Housing Corporation (KHC) invests in affordable housing solutions by offering programs and services designed to develop, preserve, and sustain affordable housing throughout the Commonwealth.

Created by the 1972 General Assembly, KHC is a self-supporting, public corporation of the Commonwealth of Kentucky and is governed by a 15-member board of directors.

KHC is a quasi-government agency, which is administratively attached to the Kentucky Finance and Administration Cabinet, and a portion of KHC's funds are derived from the interest earned through the sale of tax-exempt mortgage revenue bonds. From these proceeds, KHC has made homeownership possible for more than 76,000 Kentucky families.

KHC also receives fee income for administering federal programs, including rental assistance that makes quality housing available to more than 27,500 low-income Kentuckians. Other programs offered by KHC include rental housing financing, including administering LIHTCs, homeownership education/counseling, housing rehabilitation, homeless programs, home energy and repair initiatives, and loan servicing. KHC's skills and focus areas make the organization a valuable resource for the CDBG-DR housing programs. DLG plans to partner with KHC on their housing programs, specifically in implementing their new construction multifamily program.

KHC works with many partners across the Commonwealth to invest in and create affordable housing opportunities.

4.5.3 Kentucky Energy and Environment Cabinet

The Kentucky Energy and Environment Cabinet (EEC) serves the



public by enforcing laws relating to natural resources and the environment. It keeps citizens safe and healthy while supporting a positive business climate. Within the EEC, there are two main departments and several offices, including:

- The Department for Environmental Protection protects and enhances Kentucky's environment through its Divisions of Air Quality, Waste Management, Water, Enforcement and Compliance Assistance.
- The Department for Natural Resources provides technical assistance, education, and funding to sustain Kentucky's natural resources. It is home to the Divisions of Abandoned Mine Lands, Forestry, Mine Permits, Conservation, Oil and Gas, Mine Safety, and Mine Reclamation.
- The Office of Energy Policy brings a common-sense approach that ensures the Commonwealth thrives amid rapid changes occurring in the production, delivery, and use of energy.
- The Office of Kentucky Nature Preserves works to protect the Commonwealth's natural heritage and educate Kentuckians about its importance.

Division of Water

The Division of Water is part of the EEC, and its mission is to manage, protect, and enhance the quality and quantity of the Commonwealth's water resources for present and future generations through voluntary, regulatory, and educational programs. It also assists in watershed management. Kentucky is divided into seven major river basins, each of which is staffed by a basin coordinator. The basin coordinators serve as facilitators for agency activities and as a point of contact for local organizations interested in addressing clean water issues and watershed planning.

DLG and the Division of Water are committed to partnering in the design and implementation of the infrastructure and planning CDBG-DR funds. The two agencies have had several meetings to discuss the most advantageous infrastructure project that will help mitigate future disasters. The Watershed Management Plans for the seven watershed basins are also in need of updating. Through this partnership, these plans can be updated to include the most recent flooding data as well as outline innovative future projects to mitigate flooding events.

4.5.4 Kentucky Association of Mitigation Managers

The Kentucky Association of Mitigation Managers (KAMM) was formed to promote natural hazard mitigation and management in Kentucky.



Current members represent local, State, and federal officials; floodplain coordinators; planning and zoning officials; engineers; surveyors; GIS specialists; hydrologists; and public safety and emergency managers. The purpose of KAMM is to:

- Provide a forum for floodplain coordinators, emergency and mitigation managers, engineers, code enforcement officials, and surveyors.
- Gain knowledge and network on issues pertinent to floodplain management, mitigation, and disaster recovery.
- Promote public awareness of floodplain and stormwater management and mitigation.
- Promote the professional status of floodplain, stormwater, and emergency management and mitigation and secure all resulting benefits.
- Enhance cooperation and exchange information among various private and nonprofit organizations, individuals, and local, State, and federal agencies.
- Inform individuals concerned with floodplain, stormwater, and emergency management and mitigation through educational and professional seminars and provide a method for dissemination of both general and technical information.
- Inform concerned individuals of pending floodplain, stormwater, and emergency management and mitigation legislation and other hazard-related matters.
- Study and support legislation pertinent and necessary to the effective implementation of floodplain and stormwater management and mitigation regulations.

DLG will coordinate with KAMM in association with the Division of Water and Kentucky Emergency Management to plan for and implement CDBG-DR infrastructure and planning projects.

4.6 Distribution of Funds

Each of the program descriptions below include information on how DLG will distribute CDBG-DR funds, including the eligible applicant, beneficiary, and partners. DLG plans to directly administer programs most of the funds. The remaining funds will be made available to the other eligible applicants. They will administer the CDBG-DR funds to complete infrastructure and planning projects and provide direct assistance to homeowners, landlords, and businesses. DLG anticipates an extensive training program for UGLGs and tribal authorities that will include the fundamentals in managing CDBG-DR funds. DLG will also hold informational application workshops in the disaster-affected regions for UGLGs and tribal authorities to advertise the availability of the CDBG-DR funds. DLG



will mandate that each entity hire a DLG- certified grant administrator.

Partnerships between local communities and community partners are strongly encouraged, and DLG will work with the ADDs to facilitate those conversations. These partnerships will not only assist in reaching potential direct beneficiaries in the communities for housing and business projects, but they can also assist in the implementation of the housing and business development programs.

Each program section includes the following subsections, as applicable for the different types of programs:

- Program Budget and Amount for LMI and HUD MIDs
- Program Description
- Program Tieback to Disaster/Unmet Needs
- How the Program Will Promote Housing for Vulnerable Populations
- Program Affordability Period (if applicable)
- Program Definition of Second Home/Eligibility (if applicable)
- Program National Objective(s)
- Program Eligibility
- Program Responsible Entity
- Program Maximum Assistance
- Program Estimated Begin and End Dates
- Other Program Details
- Program Competitive Application Overview (if applicable)
- Program Method of Distribution Description/Overview
- How Mitigation Set-Aside Activities Will Meet the Definition of Mitigation
- How Mitigation Set-Aside Activities Will Address Current and Future Risks
- How the Program Will Advance Long-Term Resilience (Infrastructure and Planning)
- How the Program Will Address Disaster-Related Storm Water Management/Other Systems (Infrastructure and Planning)

4.7 Program Income

The Commonwealth understands that certain activities funded with CDBG-DR funds could result in the generation of program income. DLG shall develop and adopt specific policies and procedures for each program that generates program income and will specify in those policies whether program income may be retained by local governments, if applicable. Up to 5% of the program income generated by CDBG-DR funds may be used for administrative costs by DLG, Units of General Local Government, or other subrecipients.

During the grant period: Should program income be generated by DLG, Units of General Local Government, or other subrecipients, program grant funds are not allowed to be drawn until all program income has been expended. Program



income will be treated as additional CDBG-DR funds subject to the requirements of the applicable Federal Register Notice and must be used in accordance with the disaster recovery Action Plan.

Once grant is closed: Should program income be generated by Units of General Local Government or other subrecipients, they will mail the program income payment to DLG with the contract and activity number in the memo line. The funds will be deposited by DLG and recorded as program income to be applied to the Commonwealth's annual CDBG program. Program income funds will be expended first for eligible annual CDBG

claims. Any remaining balance in CDBG-DR activities resulting from the use of program income will be de-obligated by DLG at activity closeout.

Unless otherwise specified, all program income shall be remitted to the Commonwealth. DLG shall treat program income as additional CDBG-DR funds subject to the requirements of the Consolidated Notice and shall use it in accordance with the Commonwealth's CDBG-DR Action Plan.

To the maximum extent feasible, program income shall be used or distributed before additional withdrawals from the U.S. Department of the Treasury are made.

4.8 Resale or Recapture

Resale or recapture requirements will vary by program and may not be applicable to all CDBG-DR programs. If applicable, the resale or recapture requirements are described within each of the program guidelines and will provide additional details on the terms of resale or recapture and the specific circumstances under which resale or recapture will be used. The resale and recapture provisions must clearly describe the terms of the resale and recapture provisions, the specific circumstances under which these provisions will be used, and how the provisions will be enforced (whether by recorded deed restrictions, covenants, or other similar mechanisms). The affordability restrictions, including the affordability period requirements, do not apply to housing units newly constructed or reconstructed for an owner-occupant to replace the owner-occupant's home that was damaged by the disaster.

4.9 Promoting Equity in Recovery and Housing for Vulnerable Populations

KHC and DLG are recipients of HUD funding that is administered throughout Kentucky; however, other State agencies also have a role in Kentucky's efforts to affirmatively further fair housing. To ensure that there is a concerted level across State agencies, DLG will focus on implementing the following recommendations:

 Collaborate with other State agencies and community partners (e.g., local nonprofit organizations) to affirmatively further fair housing. By working with partners like KHC, DLG will align policies and funding to expand affordable



housing opportunities and explore avenues for practical fair housing solutions. A few of the strategies will include utilizing scoring evaluations that encourage equity, providing guidance and training to subrecipients, analyzing program activity data, and conducting regular monitoring. DLG will coordinate with community partners to ensure that impacted and vulnerable populations are aware of and can access assistance. DLG will also work with nonprofit organizations that provide housing services and have equity as part of their mission.

Kentucky's municipalities and counties play a central role in ensuring that residents have access to housing.

As discussed previously, in 2019 Kentucky Housing Corporation and DLG developed an Analysis of Impediments to Fair Housing Choice. The document includes (1) a review of demographic housing data and analysis of public and private sector policies and programs that impact housing decisions across the Commonwealth, (2) a list of impediments that restrict fair housing choice for Kentuckians, and (3) a series of recommended actions to remove the identified impediments. The report recommends the following initiatives that would affirmatively further fair housing through local administrative decisions, planning documents, and municipal ordinances:

- Expand affordable housing in a variety of locations
- Identify developable land within the municipality for developers of affordable housing
- Participate in regional planning efforts to ensure that there is affordable housing in a variety of locations
- Support funding applications, zoning decisions, and other administrative functions to expand the inventory of affordable housing options for protected classes
- Support fair housing education and outreach efforts

Engage the Kentucky Commission on Human Rights and/or Lexington Fair Housing Council, Inc., to provide fair housing education and outreach at the local or regional level with topics appropriate for residents, landlords, appointed boards and commissions, elected officials, real estate professionals, architects, etc.





4.10 Program Details

4.10.1 Single-Family New Housing Construction

Program	Budget	HUD-Identified MID Budget	Grantee-Identified MID Budget
Single-Family New Housing Construction	\$ 90,000,000	\$ 72,000,000	\$ 18,000,000

Program Description:

The Single-Family New Housing Construction program will provide resilient and affordable housing to impacted Kentucky residents by funding developer-constructed new housing units. The program will offer developer incentives to construct new single-family houses on vacant lots within existing neighborhoods or the development of new neighborhoods for residential purposes. DLG will offer homebuyer assistance to potential buyers who meet income requirements to make the homes affordable. Program details and eligible activities will be further detailed in the program guidelines.

All new units must be constructed outside of the SFHA and follow State and local floodplain ordinances and laws. Based on the disaster impact and post-disaster unmet needs assessment included in this document, it is understood that a variety of housing sizes and types are needed to respond to the needs of all residents. DLG will make awards to projects that offer a variety of housing sizes to best serve families with children, disabled persons, and seniors. Single family homeownership opportunities are a valuable tool to build wealth and reduce poverty, particularly for LMI households.

Only costs incurred after an award will be eligible for reimbursement. Reimbursement of pre-award costs is not allowed.

DLG anticipates that the majority of the funding will be utilized to develop single family housing on "high ground" sites and carry out these activities directly. If funding is still available, DLG will open applications to other eligible applicants.

Program Tieback to Disaster:

Through this program, the Commonwealth will address unmet housing recovery needs by financing the replacement of damaged or destroyed affordable housing stock. The construction of new, single-family housing units will allow for households impacted and/or displaced by the flood of 2022 to find safe and affordable housing options. This program will also provide direct financial assistance to homebuyers to occupy the newly constructed single-family homes.

How the Program Will Promote Housing for Vulnerable Populations:

The Commonwealth of Kentucky aims to lead an equitable recovery from the flood of 2022, which will require an examination of systemic policies and practices that may marginalize some populations and perpetuate disparities.



In 2019, Kentucky Housing Corporation and DLG developed an Analysis of Impediments to Fair Housing Choice. The document includes (1) a review of demographic housing data and analysis of public and private sector policies and programs that impact housing decisions across the Commonwealth, (2) a list of impediments that restrict fair housing choice for Kentuckians, and (3) a series of recommended actions to remove the identified impediments.

DLG's Single-Family New Housing Construction program will help impacted residents, vulnerable populations, and members of underserved communities expedite their recovery by:

- Performing outreach and engagement to understand the needs of impacted participants and facilitating connections with vulnerable populations.
- Coordinating with local organizations to ensure that refugee and immigrant populations are aware of and can access assistance.
- Coordinating with local nonprofit organizations that provide services to people with disabilities and historically underserved populations to ensure the promotion of the program and help remove barriers to assistance.

Program Affordability Period:

Affordability periods will be documented through a restricted use covenant, mortgage, or other legal and financial mechanism for the buyer of the single-family housing unit (defined as four units or less). Affordability periods will be based on the amount of homeownership assistance provided to homebuyer at the time of closing:

Homeownership Assistance Per Unit	Minimum Period of Affordability in Years	
Less than \$15,000	5	
\$15,000 to \$40,000	10	
More than \$40,000	15	

Sale to Initial Occupant:

DLG will support the construction of single-family homes for LMI homebuyers. Developers can build homes within the development for non-LMI homebuyers, but those homes would not be supported with CDBG-DR funds.

All LMI buyer applicants can utilize CDBG-DR assistance for down payment and closing costs as a benefit to buyers, providing up to 100% of the minimum required down payment that will be recorded as a forgivable loan.

Each year of occupancy in the unit will result in a percentage of the CDBG-DR assistance taken off the amount due if the home should be sold prior to meeting the entire affordability period. The percentage forgiven each year will be outlined in the program policies. The buyer will be asked to sign a subrogation agreement stating that any funds later received from any other source will be identified and subject to review to determine if a duplication of benefit exists.



If the initial occupant sells their home prior to the end of the affordability period described above, DLG will recapture the remaining balance of the CDBG-DR assistance. The amount recaptured cannot exceed the net proceeds of the sale. The recapture approach will be documented in the same legal mechanism used to record the affordability period and will be communicated to the buyer.

Program Definition of Second Home/Eligibility:

Per the requirements in the Consolidated Notice, properties that served as second homes at the time of or following the disaster are not eligible for assistance for rehabilitation, reconstruction, new construction, or replacement. A "second home" is defined as a home that is not the primary residence of the owner, a tenant, or any occupant at the time of the disaster or at the time of application for CDBG-DR assistance.

The primary residence of the applicant will be verified at the time of application and prior to awarding funding to the applicant. The primary residence will be verified using a variety of documentation including, but not limited to, voter registration cards, tax returns, homestead exemptions, and driver's licenses. The detailed process of verification will be outlined in the program policies.

Program National Objective(s):

Assistance provided under this program will meet the national objective of benefiting LMI persons or households.

Program Eligibility:

New construction, acquisition, clearance, and homeownership assistance; HCDA Section 105(a)1, 4, 5, 11, 14, 15, and 24; applicable waivers identified in the Allocation Announcement Notice and Consolidated Notice.

Other Program Details:

The program will fund incentives for developers to build new construction housing. The funding incentives will be in the form of a lien secured with the property at the time of the award and can be drawn down during construction, with 10% retainage held until an LMI buyer assumes ownership of the home. Eligible developer costs include acquisition, demolition and clearance, soft and hard construction costs, resilience, energy efficiency, and other costs related to development. Developers are responsible for establishing their project cost estimates. Cost reasonableness will be determined by competitive comparison of projects. Additionally, DLG may use details regarding cost of materials using industry-standard, cost-estimating software, comparative and market analysis of price per square foot, and/or the comparison of multiple competitive bids. Applications will include specific details about the number, location, size, and design of the units, as well as the identified developer who will construct all units. Through the review of submitted applications, DLG will document that no other funds have been provided for the same development, ensuring no duplication of benefits. Development agreements



will be required between the jurisdiction and the developer. All eligible costs incurred by the developer will be claimed by the jurisdiction who will act as a pass-through for funding. Specific activities will be detailed in the program guidelines.

Assistance will be provided to LMI homebuyers, as needed, to purchase the home and make the home affordable. Down payment and closing cost assistance awards will be determined based on need and a duplication of benefits review. Program guidelines will document how a down payment award will be determined. Assistance will be provided in the form of a forgivable loan to the buyer at the time of closing.

Geographic Eligibility:

HUD has identified the following MID areas:

- Breathitt County
- Knott County
- Lecher County
- Perry County
- Pike County (41572)

Kentucky has decided to expand the HUD-identified MID areas in ZIP code 41572 to include the entire county of Pike.

In addition to HUD's identified MIDs, Kentucky has identified the following counties as eligible for CDBG-DR funding.

Casey County, Clay County, Cumberland County, Floyd County, Harlan County, Johnson County, Lee County, Leslie County, Lincoln County, Magoffin County, Martin County, Owsley County, Powell County, Whitley County, and Wolfe County

Program Responsible Entity or Administering Entity:

For any projects administered directly by the State, DLG will serve as Responsible Entity. Program guidelines will outline who will implement projects under this program.

Other eligible applicants may include City, county, and tribal governments will apply to DLG and assume the role of the responsible entity. Eligible applicants may work with qualified organizations or partners to help implement the projects. Subrecipients such as non-profit organizations, other state agencies, or non-federally recognized tribes, may apply for funding, but DLG will act as Responsible Entity.

Applicants must work with a certified grant administrator to assist with application development, grant administration, and activity delivery.

Eligible Developers: Approved developers must be identified under the eligible
applicant's request for funding, or selected directly by DLG or their subrecipient.
They must be experienced and in good standing with the Commonwealth. The



- developers or partnerships may be for-profit or nonprofit entities. Additional eligibility requirements will be described in the program guidelines.
- Eligible Beneficiaries: The program's beneficiaries are the homebuyers who will
 purchase and occupy the newly constructed housing units. DLG will prioritize and
 market to LMI disaster-impacted households for the first 4 months of the program,
 after which all eligible LMI homebuyers will be prioritized. Cities and counties will
 conduct advertising to ensure that impacted households are informed and can
 participate in the program.

Program Maximum Assistance:

DLG is setting a maximum award of \$200,000 per housing unit. The maximum award will cover, per housing unit, reimbursement to developers for construction, funds for developers to use towards building materials that can better withstand storm events and mitigate against future natural disaster damage, and funds for down payment assistance and closing costs for LMI households. Program guidelines will include details regarding how jurisdictions will manage the maximum award to ensure sufficient down payment assistance funds are available after the housing units are completed. Policies will also specify the process by which applications can be reviewed to identify situations where exceeding the maximum award amount may be necessary. For example, the program will consider cases where design will need to accommodate persons living with disabilities under the Fair Housing Act, Section 504, and/or the ADA.

How the Program Promotes Long-Term Resilience:

The Single-Family New Housing Construction program will invest in new owner-occupied housing with housing stock that is more energy efficient; resilient to the hazards in the impacted communities (including flood, wind, extreme heat/winter, drought, and other applicable high-risk hazards based on housing location); and can mitigate the projected impacts of climate change. In addition, the new housing will be built to accessibility and visibility standards that will allow impacted residents to age in place and increase the housing stock available to individuals living with disabilities.

By building in a manner that achieves higher energy efficiency, resilience, and more accommodating construction standards, the Commonwealth will mitigate future loss of life and property. This will reduce short- and long-term interruptions caused by future disasters.

Program Application Overview and Selection:

Application review, approval and associated funding decisions will be made through evaluation of threshold criteria related to the grant application and subject to funding availability. The application must show that the project will:

- Respond to a demonstrated need
- Impact vulnerable communities
- Qualify as a CDBG-DR-eligible activity



- Meet a national objective
- Be located in a declared disaster-affected area

DLG may establish a minimum threshold scoring rubric based on the following criteria:

- Project is located in one of the HUD- or grantee-identified MIDs (priority given to HUD-identified MID areas)
- Evidence of developer capacity
 - All sources of funding are identified
 - Experience with federal grants
 - o Project management team members are identified
- Ability to get projects to construction start
 - o Preliminary designs are complete
 - Cost estimates are complete
 - Housing sites have been identified and site control is in place (either the developer already owns the sites or has an executed option to purchase)
 - o An implementation plan with milestones included
- The budget is comprehensive and reasonable for the project scope
 - Hard costs are detailed per house (labor and materials)
 - Soft costs are identified (A/E fees, inspection, financing and legal fees, equipment rentals)
- Amount of additional funds leveraged
- The degree to which the designs and plans mitigate future hazards and meet a green building standard
 - The project scope takes into consideration the specific location of the unit(s) and will plan accordingly for the specific hazards and natural features that would affect or be affected by the project
 - Project site is NOT located in an SFHA
 - o Energy-efficient appliances will be included in the units
 - Green building standards as outlined in the program guidelines have been acknowledged and will be followed during the construction process
- An outreach and marketing plan for disaster-impacted and vulnerable populations has been submitted

The minimum scoring threshold will allow DLG to review and approve projects on a rolling basis rather than wait for multiple competitive applications to be submitted at the same time.

Project beneficiaries do not need to be identified in the application. Beneficiaries will apply through the local jurisdiction for eligibility to purchase a constructed housing unit.

Program Method of Distribution:

DLG will post program guidelines and open an application. DLG will receive the applications and make funding decisions based on completeness of the application, compliance with threshold items, review of minimum score, justification for funding, and



feasibility of the project. A city, county, or tribal authority will apply in conjunction with an eligible developer who is committed to the project and completing the work in a timely manner.

DLG recognizes that the maximum award per-unit will not cover all development costs, and requires applicants to look for financing options to fully fund projects and document all other funds.

Program Timeline:

This program will begin in the Summer of 2024. The program will end when all funds have been expended and all eligible participants have completed closeout, or 6 years after execution of the grant agreement with HUD.



4.10.2 Owner-Occupied Rehabilitation and Reconstruction

Program	Budget	HUD-Identified	Grantee-Identified
		MID Budget	MID Budget
Owner-Occupied	\$24,905,300	\$ 19,924,240	\$ 4,981,060
Rehabilitation and			
Reconstruction			

Program Description:

The Owner-Occupied Rehabilitation and Reconstruction program is intended to assist homeowners repair their homes, support rehabilitation of older and existing housing stock, and provide safe and decent housing opportunities for residents. The program will provide assistance in the form of grants up to \$50,000 and forgivable loans if costs run over \$50,000 for each home rehabilitated or reconstructed. The program beneficiaries will be eligible homeowners who experienced damage to their homes from the 2022 flood events and have remaining recovery needs after accounting for other benefits received. Because the program will benefit homeowners impacted by the 2022 flood events, the applicant must own the property as their principal place of residence and have damages resulting from the declared eligible disaster. Program guidelines will document how DLG will work with applicants to ensure sufficient documentation of ownership and damage.

The program will fund rehabilitation and reconstruction including additional costs to comply with federal, State, and local construction standards, such as replacing onsite residential infrastructure, complying with green building standards, and ensuring that homes are accessible for individuals living with disabilities, senior residents, and individuals and families at risk of homelessness. Eligible costs also include elevation, flood- and wind-resistant structures, and other program-required mitigation costs that will help protect homes from natural hazards faced in the disaster-impacted communities.

Program Tieback to Disaster:

Through this program, the Commonwealth will address unmet housing recovery needs by addressing needed repairs or reconstruction to homes impacted by the 2022 flood events.

How the Program Will Promote Housing for Vulnerable Populations:

The Commonwealth of Kentucky aims to lead an equitable recovery from the 2022 flood events, which will require an examination of systemic policies and practices that may marginalize some populations and perpetuate disparities. The 2019 Analysis of Impediments to Fair Housing conducted by DLG and the Kentucky Housing Corporation provided recommendations that will serve as a guide for implementing the programs.



DLG's Owner-Occupied Rehabilitation and Reconstruction program will help impacted residents, vulnerable populations, and members of underserved communities expedite their recovery by:

- Performing outreach and engagement to understand the needs of impacted participants and facilitating connections with vulnerable populations.
- Coordinating with local organizations to ensure that refugee and immigrant populations are aware of and can access assistance.
- Coordinating with local nonprofit organizations that provide services to people with disabilities and historically underserved populations to ensure the promotion of the program and help remove barriers to assistance.
- During the application process, ensuring that eligible applicants to DLG have the tools to market the program to potential beneficiaries.

Program Definition of Second Home/Eligibility:

Per the requirements in the Consolidated Notice, properties that served as second homes at the time of or following the disaster are not eligible for assistance for rehabilitation, reconstruction, new construction, or replacement. A "second home" is defined as a home that was not the primary residence of the owner, a tenant, or any occupant at the time of the disaster or at the time of application for CDBG-DR assistance.

The primary residence of the applicant will be verified at the time of application and prior to awarding funding to the applicant. The primary residence will be verified using a variety of documentation including, but not limited to, voter registration cards, tax returns, homestead exemptions, and driver's licenses. The detailed process of verification will be outlined in the program policies.

Program National Objective(s):

Assistance provided under this program will meet the national objectives of benefiting LMI persons or households or addressing an urgent need. The program may use the Urgent Need national objective to assist eligible disaster-impacted applicants with incomes greater than 80% AMI. The national objective will be met based on applicant's household income verified at the time of award by the jurisdiction to the beneficiary.

Program Eligibility:

Rehabilitation, reconstruction, elevation; HCDA Section 105(a)1, 4, 5, 11, and 14; applicable waivers identified in the Allocation Announcement Notice and Consolidated Notice (87 FR 6326).

Only costs incurred after an award will be eligible for reimbursement. Reimbursement of pre-award costs is not allowed.



Other Program Details:

Applicants will complete an initial reconnaissance of homes and beneficiaries in their jurisdiction eligible for rehabilitation and reconstruction prior to submitting an application to DLG. After the award, potential beneficiaries will apply to the awarded jurisdiction or their implementation partner(s) running the rehabilitation program. If eligible, the jurisdiction or their implementation partner(s) will complete an inspection of the applicant's property to document structural damage and develop a cost estimate for repairs or reconstruction. Based on this cost estimate, the jurisdiction or its implementation partner(s) will conduct a duplication of benefits review with the applicant to ensure no other funds were provided for the same repairs. The results of the duplication of benefits review will determine the maximum award amount that will be verified by DLG. Program guidelines will outline the details of a maximum award, including how change orders or unanticipated scope increases will be addressed. Program guidelines will further detail eligible construction activities, including but not limited to exterior repairs, interior repairs, electrical, plumbing, mechanical, resilient mitigation, and lead abatement (when required by federal regulations). The jurisdiction or its implementation partner(s) will develop a detailed scope of work and bid the project. The jurisdiction or its implementation partner(s) will follow federal procurement requirements, verify contractor eligibility, select the contractor, and directly fund the contractor for completed work. The amount of the grant, or grant and loan depending on total award, will be secured through a lien with covenants and restrictions filed on the property. The beneficiary will not select or fund the contractor directly.

Geographic Eligibility:

HUD has identified the following MID areas:

- Breathitt County
- Knott County
- Lecher County
- Perry County
- Pike County (41572)

Kentucky has decided to expand the HUD-identified MID areas in ZIP code 41572 to include the entire county of Pike.

In addition to HUD's identified MIDs, Kentucky has identified the following counties as eligible for CDBG-DR funding.

Casey County, Clay County, Cumberland County, Floyd County, Harlan County, Johnson County, Lee County, Leslie County, Lincoln County, Magoffin County, Martin County, Owsley County, Powell County, Whitley County, and Wolfe County



Special Flood Hazard Area Development:

Rehabilitation and reconstruction are eligible activities in the SFHA. If properties are assisted in this area, the scope of work will be required to minimize harm to or within the floodplain. Rehabilitation activities in the SFHA that include rehabilitation of substantial damage properties or rehabilitation resulting in substantial improvement of the structure as defined in the program guidelines will also be required to meet elevation standards, when feasible. Flood insurance requirements will be required for any use of CDBG-DR funding in the SFHA and will also be recorded as a permanent restrictive covenant on the property to ensure that future owners understand the flood insurance requirements.

As part of the homeowner-occupied rehabilitation/reconstruction application process, it will also need to be determined if the home ever received other federal disaster recovery benefits that required the maintenance of flood insurance. If flood insurance was not obtained or maintained, then the applicant will not be eligible for CDBG-DR funding.

Program Responsible Entity or Administering Entity:

City, county, and tribal governments will apply to DLG and assume the role of the responsible entity to operate an owner-occupied housing rehabilitation and reconstruction program. Eligible applicants may work with qualified organizations or partners to help implement the projects.

Applicants must work with a certified grant administrator to assist with application development, grant administration, and activity delivery.

If DLG, another state agency, or a qualified non-profit organization is identified to operate this program, DLG will serve as responsible entity, and will enter into a subrecipient agreement with any other organization supporting this program.

Beneficiaries will then apply to the entity jurisdiction or their implementation partner for participation in the program.

Eligible Beneficiaries:

To be eligible for the program, homeowners must meet the following criteria:

- The damaged property must have been the applicant's primary residence at the time of the disaster.
- The damaged property must have sustained damage because of the 2022 flood events.
- The damaged property must be an eligible structure as defined in the program guidelines, including but not limited to single-family residences, manufactured homes, and prefabricated homes.

Program Maximum Assistance:

Applicants will apply to serve multiple beneficiaries within a jurisdiction. Each rehabilitated or reconstructed home is eligible for a maximum award of \$100,000 per



property in the form of a grant for costs less than \$50,000 and a forgivable loan for costs above \$50,000. Policies will also specify the process by which applications can be reviewed to identify situations where exceeding the maximum award amount may be necessary.

How the Program Promotes Long-Term Resilience:

The Owner-Occupied Rehabilitation and Reconstruction program will rehabilitate or reconstruct existing owner-occupied housing to be more energy efficient and resilient to the hazards in the impacted area. By rehabilitating and reconstructing in a manner that achieves higher energy efficiency, resilience, and more accommodating construction standards, the Commonwealth will mitigate future loss of life and property. This will reduce short- and long-term interruptions caused by future disasters.

Program Application Overview:

Application approval and associated funding decisions will be made through evaluation of threshold criteria related to the grant application and subject to funding availability.

For applications to be eligible, applicants must show that the project will:

- Respond to a demonstrated need
- Impact vulnerable communities
- Meet a national objective
- Qualify as a CDBG-DR-eligible activity
- · Be located in a declared disaster-affected area

DLG may establish a minimum threshold scoring rubric for applications that will be based on the following criteria:

- Project is located in one of the HUD- or grantee-identified MIDs (preference will be given to HUD-identified MID areas)
- Project readiness is demonstrated by an implementation plan including program milestones that will be met
- Potential homes and eligible LMI homeowners are preliminarily identified
- All sources of funds are identified
- Anticipated budget that is provided is cost-reasonable
- The degree by which proposed designs and plans will mitigate future hazards and meet a green building standard is appropriate
 - The project scope takes into consideration the specific location of the unit(s) and will plan accordingly for the specific hazards and natural features that would affect or be affected by the project, as feasible
 - Energy-efficient appliances will be included in the units, if replaced
 - Green building standards as outlined in the program guidelines have been acknowledged and will be followed during the construction process



The minimum scoring threshold will allow DLG to review and approve projects on a rolling basis rather than wait for multiple competitive applications to be submitted at the same time.

Project beneficiaries do not need to be identified in the application. Beneficiaries will apply through the local jurisdiction for eligibility for rehabilitation or reconstruction.

Program Method of Distribution:

DLG will post program guidelines and open an application. DLG will receive the applications and make funding decisions based on completeness of the application, compliance with threshold items, review of minimum score, and justification for funding. City, county, and tribal governments will apply to DLG to develop programs that will fund eligible homeowners. DLG will encourage applicants to consider leveraging other funds or look for financing options to fully fund the projects.

Program Timeline:

This program will begin in the summer of 2024. The program will end when all funds have been expended and all eligible participants have completed closeout, or 6 years after execution of the grant agreement with HUD.



4.10.3 Multifamily New Construction

Program	Budget	HUD-Identified	Grantee-Identified
		MID Budget	MID Budget
Multifamily New	\$10,000,000	\$8,000,000	\$2,000,000
Construction			

Program Description:

The Multifamily New Construction program will offer funding subsidies for the construction of multifamily structures (five or more units) on vacant lots within existing neighborhoods. The program will offer incentives to encourage builders and developers to build new rental units in the disaster-impacted areas. The new units will incorporate green and resilient building practices to mitigate future risks of hazards.

Program Tieback to Disaster:

Through this program, the Commonwealth will address unmet housing recovery needs by increasing the availability of safe, sanitary, and affordable housing to replace units lost as a result of the 2022 flood events.

How the Program Will Promote Housing for Vulnerable Populations:

The Commonwealth of Kentucky aims to lead an equitable recovery from the 2022 flood events, which will require an examination of systemic policies and practices that may marginalize some populations and perpetuate disparities. The 2019 Analysis of Impediments to Fair Housing Choice conducted by DLG and the Kentucky Housing Corporation provided some recommendations that will serve as a guide for implementing the programs.

DLG's Multifamily New Construction program will help impacted residents, vulnerable populations, and members of underserved communities expedite their recovery by:

- Performing outreach and engagement to understand the needs of impacted participants and facilitating connections with vulnerable populations.
- Coordinating with local organizations to ensure that refugee and immigrant populations are aware of and can access the assistance.
- Coordinating with local nonprofit organizations that provide services to people with disabilities and historically underserved populations to ensure the promotion of the program and help remove barriers to assistance.

Program Affordability Period:

For multifamily projects (containing five or more units), the affordability period for new construction will be 20 years.



Affordable Rents:

Units that are intended to meet an LMI national objective in a project must be rented to persons of verified LMI income and subject to the 65% HOME rent limits (published annually by HUD) for the affordability period.

Restrictive Covenants:

To ensure that projects are completed per program requirements, applicants must agree to a restrictive covenant being recorded on the property through the affordability terms. The affordability period will be documented through a personally guaranteed loan and restricted use covenant. Both will be in place until the end of the affordability period or until the loan is paid in full.

Program Definition of Second Home/Eligibility:

A "second home" is defined as a home that was not the primary residence of the owner, a tenant, or any occupant at the time of the disaster or at the time of application for CDBG-DR assistance. Because the Multifamily New Construction program is constructing new rental housing, second homes are not eligible for assistance.

The primary residence of the applicant will be verified at the time of application and prior to awarding funding to the applicant. The primary residence will be verified using a variety of documentation including, but not limited to, voter registration cards, tax returns, homestead exemptions, rental agreement, and driver's licenses. The detailed process of verification will be outlined in the program policies.

Program National Objective(s):

Low- to Moderate-Income Housing (LMH) or Urgent Need will be used to meet a national objective for this program. To meet the LMH national objective, 51% of units must be occupied by LMI households. CDBG-DR funds can pay for multifamily rental new construction when less than 51% of the units will be occupied by LMI households; however, a minimum of 20% of all occupants must be LMI households. Where LMI occupancy is between 20% and 50%, the CDBG-DR funds must not exceed the percent of LMI households to occupy the units. Meaning that even if a project qualified for the maximum award amount, if they only propose to offer 30% LMI units in the development, the CDBG-DR award cannot exceed 30% of the total project costs, based on the application budget. CDBG-DR funds that provide assistance to the LMI units will meet the LMH national objective. If less than 20% LMI occupancy is achieved, Urgent Need will be the determined national objective.

Program Eligibility:

New construction, acquisition, clearance; HCDA Section 105(a)1, 4, 11, 14, and 15; applicable waivers identified in the Allocation Announcement Notice and Consolidated Notice (87 FR 6364).



Only costs incurred after an award will be eligible for reimbursement. Reimbursement of pre-award costs is not allowed.

Other Program Details:

Eligible activities include constructing new rental units necessary to replace those that were lost from the 2022 flood event and increasing available affordable housing for residents displaced by the flood. DLG will make awards up to \$10,000,000 per project. Awards will be made in the form of either a grant or a loan, and financing details will be outlined in program guidelines. In conjunction with awards for new construction, applicants may identify mitigation measures to be incorporated into the new multifamily housing project. These mitigation measures include but are not limited to structural and utility design modifications to make the building more resistant to floods, grading and slope stabilization, and drainage improvements. New construction of multifamily properties will meet resilient green building standards and include the installation of broadband infrastructure, where feasible. Developers are responsible for establishing their project cost estimates. Cost reasonableness will be determined by details regarding cost of materials using industry-standard, cost-estimating software; comparative and market analysis of price per square foot; and/or the comparison of multiple competitive bids. Applications will include specific details about the number, location, size, and design of the units, as well as the identified developer who will construct all units. Through the review of submitted applications, DLG will document that no other funds have been provided for the same development, ensuring no duplication of benefits. Development agreements will be required between the jurisdiction and the developer. All eligible costs incurred by the developer will be claimed by the jurisdiction who will act as a pass-through for funding. Specific eligible activities will be detailed in the program guidelines.

DLG understands that KHC has existing programs, procedures, and knowledge of the multi-family landscape in Kentucky to assist DLG meet the rental needs of the disaster impacted areas of the state. Through collaboration on the multi-family housing policy as well as frequent meetings, DLG will work with KHC to implement its multi-family housing program. Program guidelines may outline how this program can align with or complement existing KHC programs.

Special Flood Hazard Area Development:

DLG will discourage development in the SFHA. However, if that location is the only suitable building location in the community based on topography, construction in the SFHA can be considered. If properties are constructed in this area, the development will be required to meet the elevation standards as described in the program guidelines. Property owners will also be required to obtain and maintain flood insurance. This requirement will be recorded as a permanent restrictive covenant on the property to ensure that future owners understand the flood insurance requirements.



Geographic Eligibility:

HUD has identified the following MID areas:

- Breathitt County
- Knott County
- Lecher County
- Perry County
- Pike County (41572)

Kentucky has decided to expand the HUD-identified MID areas in ZIP code 41572 to include the entire county of Pike.

In addition to HUD's identified MIDs, Kentucky has identified the following counties as eligible for CDBG-DR funding.

Casey County, Clay County, Cumberland County, Floyd County, Harlan County, Johnson County, Lee County, Leslie County, Lincoln County, Magoffin County, Martin County, Owsley County, Powell County, Whitley County, and Wolfe County

Program Responsible Entity or Administering Entity:

- Eligible Applicants: City, county, and tribal governments, in coordination with
 eligible developers, will apply to DLG. The local jurisdiction will assume the role of
 the responsible entity. If a city, county, or tribal government applies, it must work with
 a certified grant administrator to assist with application development, grant
 administration, and activity delivery.
 - For-profit and nonprofit housing developers may apply directly to DLG. Developers, non-profit subrecipients, or other state agencies cannot assume the role of responsible entity; as such, DLG will remain the responsible entity for direct awards to developers, non-profit subrecipients, or other state agencies.
- Eligible Developers: If the developer is not applying directly, approved developers must be identified in the city, county, or tribal authority's request for funding. The developer must be experienced and in good standing with the Commonwealth. The developers or partnerships may be for-profit or nonprofit entities. Developers and any future owner of the property will be required to comply with the term of affordability and any other covenants and restrictions placed on the property. Additional eligibility requirements will be described in the program guidelines.
- Eligible Beneficiaries: The program's beneficiaries will be the renters who meet the
 income eligibility. The owner/developer of the multifamily development will be required
 to ensure that priority will be given to—and advertisement will be targeted to—disasterimpacted LMI households. The property owner/developer will be responsible for
 ensuring the ratio of LMI units is maintained for the affordability period.



Program Maximum Assistance:

The maximum award is \$10,000,000 for any new construction project. This award will include incentives for construction, incentives for applicable mitigation measures, and the cost of compliance such as additional costs incurred paying Davis Bacon wages. Policies will also specify the process by which applications can be reviewed to identify situations where exceeding the maximum award amount may be necessary.

How the Program Promotes Long-Term Resilience:

The Multifamily New Construction program will invest in new multifamily housing that is more energy efficient; resilient to the hazards in the impacted communities (including flood, wind, extreme heat/winter, drought, and other applicable high-risk hazards based on the location of the housing); and can mitigate the projected impacts of climate change. In addition, the new housing will be built to accessibility and visibility standards that will allow impacted residents to age in place and increase the housing stock available to individuals living with disabilities.

Program Application Overview:

Application review, approval and associated funding decisions will be made through evaluation of threshold criteria related to the grant application and subject to funding availability.

For applications to be eligible, applicants must show that the project will:

- Respond to a demonstrated need
- Impact vulnerable communities
- Meet a national objective
- Qualify as a CDBG-DR-eligible activity
- Be located in a declared disaster-affected area

DLG may establish minimum threshold scoring rubric for applications based on the following criteria:

- Project is located in one of the HUD- or grantee-identified MIDs (priority will be given to projects located in the HUD-identified MID areas)
- Evidence of developer capacity
 - All sources of funding are identified
 - Documentation of experience
 - Project management team members are identified
- Demonstrated construction readiness
 - Preliminary designs are complete
 - Cost estimates are complete
 - Developer has site control (either already own the site or has an executed option to purchase)



- An implementation plan with milestones is included
- Budget is comprehensive and reasonable for the project scope
 - Hard costs are detailed per house (labor and materials)
 - Soft costs are identified (A/E fees, inspection, financing and legal fees, equipment rentals)
- The degree to which the designs and plans mitigate future hazards and meet a green building standard
 - The project scope takes into consideration the specific location of the unit(s) and will plan accordingly for the specific hazards and natural features that would affect or be affected by the project as feasible
 - o Energy-efficient appliances will be included in the units
 - Green building standards as outlined in the program guidelines have been acknowledged and will be followed during the construction process
- A rental outreach and marketing plan for disaster impacted and vulnerable populations has been submitted

The minimum scoring threshold will allow DLG to review and approve projects on a rolling basis rather than wait for multiple competitive applications to be submitted at the same time.

Project beneficiaries do not need to be identified in the application.

Program Method of Distribution:

DLG will post program guidelines and open an application. DLG will receive the applications and make funding decisions based on completeness of the application, compliance with threshold items, review of minimum score, justification for funding, and feasibility of the project. A city, county, or tribal authority will apply in conjunction with an eligible developer/owner who is committed to the project and completing the work in a timely manner.

DLG recognizes that the maximum award amount will not cover all development costs, and requires applicants to look for financing options to fully fund projects and document all other funds.

Program Timeline:

This program will begin in the summer of 2024. The program will end when all funds have been expended and all eligible participants have completed closeout, or 6 years after execution of the grant agreement with HUD.



4.10.4 Rental Rehabilitation/Reconstruction

Program	Budget	HUD-Identified MID Budget	Grantee-Identified MID Budget
Small Rental Rehabilitation/Reconstruction	\$5,000,000	\$4,000,000	\$1,000,000

Program Description:

The program is intended to assist eligible owners of rental properties with seven units or fewer to rehabilitate or reconstruct rental housing to provide safe, clean, and affordable rental housing to LMI households. The program will restore or reconstruct affordable rental units in disaster-impacted areas with the goal of ensuring that impacted counties do not lose the remaining rental units. It will work to alleviate blight in some of the areas that were hit hardest by the storm.

The program will provide assistance for activities necessary to restore storm-damaged rental units, including rehabilitation, reconstruction, elevation, and/or other mitigation activities. Mitigation activities include but are not limited to structural and utility retrofits or design modifications/retrofits to make the building more resistant to flood and wind damage such as, grading and slope stabilization, drainage improvements, and structural enhancements. Assistance may also be provided to make housing accessible for individuals living with disabilities. Substantial rehabilitation and reconstruction of properties with more than four rental units will include the installation of broadband infrastructure, where feasible.

Program Tieback to Disaster:

Through this program, the Commonwealth will address unmet housing recovery needs by providing rehabilitation/reconstruction assistance to landlords to ensure the availability of safe, affordable housing for those impacted by the 2022 flood event.

How the Program Will Promote Housing for Vulnerable Populations:

The Commonwealth of Kentucky aims to lead an equitable recovery from the 2022 flood, which will require an examination of systemic policies and practices that may marginalize some populations and perpetuate disparities. The 2019 Analysis of Impediments to Fair Housing Choice conducted by DLG and the Kentucky Housing Corporation provided some recommendations that will serve as a guide for implementing the programs.

DLG's Multifamily and Small Rental Rehabilitation/Reconstruction program will help impacted residents, vulnerable populations, and members of underserved communities expedite their recovery by:

 Performing outreach and engagement to understand the needs of impacted participants and facilitating connections with vulnerable populations.



- Coordinating with local organizations to ensure that refugee and immigrant populations are aware of and can access the assistance.
- Coordinating with local nonprofit organizations that provide services to people with disabilities and historically underserved populations to ensure the promotion of the program and help remove barriers to assistance.

Program Affordability Period:

The program must maintain affordability periods in accordance with HOME program standards at 24 CFR 92.252(e)(4). The following affordability time frames apply to the units that will be occupied by LMI households.

Rental Housing Activity of Existing Housing Per Unit Amount of CDBG-DR Funds	Minimum Period of Affordability in Years
Less than \$15,000	5
\$15,000–\$40,000	10
More than \$40,000 or rehabilitation involving refinancing	15
New construction or acquisition of newly constructed housing	20

Affordable Rents:

Units that are intended to meet the LMI national objective in a project must be rented to persons of verified LMI income and subject to the 65% HOME rent limits for the affordability period.

Restrictive Covenants:

To ensure that projects are completed per program requirements, applicants must agree to a restrictive covenant being recorded on the property through the affordability terms. The affordability period will be documented through a personally guaranteed loan and restricted use covenant. Both will be in place until the end of the affordability period or until the loan is paid in full.

Required Number of Affordable Units by Property Size:

Number of Total Units in Property	Number of Units That Must Be Affordable to LMI Households
1	1
2	1
3	2
4	3
5	3
6	4
7	4



Program Definition of Second Home/Eligibility:

Per the requirements in the Consolidated Notice, properties that served as second homes at the time of or following the disaster are not eligible for assistance for rehabilitation, reconstruction, new construction, or replacement. A "second home" is defined as a home that was not the primary residence of the owner, a tenant, or any occupant at the time of the disaster or at the time of application for CDBG-DR assistance.

The primary residence of the applicant will be verified at the time of application and prior to awarding funding to the applicant. The primary residence will be verified using a variety of documentation including, but not limited to, voter registration cards, tax returns, homestead exemptions, rental agreement, and driver's licenses. The detailed process of verification will be outlined in the program policies.

Program National Objective(s):

Assistance provided under this program will meet the national objectives of benefiting LMI persons or households.

Program Eligibility:

Rehabilitation, reconstruction, elevation, and lead-based paint and clearance; HCDA Section 105(a) 2, 4, 5, 11, 14, and 24; applicable waivers identified in the Allocation Announcement Notice and Consolidated Notice (87 FR 6326); other applicable waivers or alternative requirements.

Only costs incurred after an award will be eligible for reimbursement. Reimbursement of pre-award costs is not allowed.

Other Program Details:

Landlords at the time of this disaster event whose rental properties sustained damage and who have been unable to fully recover may apply through their local jurisdiction for assistance to rehabilitate or reconstruct damaged rental units. An awarded jurisdiction or its implementation partner(s) running the rehabilitation program will establish local applications and program guidelines. If eligible, the jurisdiction will complete an inspection of the rental property to document structural damage and develop a cost estimate for repairs or reconstruction. Based on this cost estimate, the jurisdiction will conduct a duplication of benefits review with the owner applicant to ensure that no other funds were provided for the same repairs, including insurance or other federal assistance. The results of the duplication of benefits review will determine the maximum award amount.

Program guidelines will outline the details of a maximum award, including how change orders or unanticipated scope increases will be addressed. Program guidelines will further detail eligible construction activities including but not limited to exterior repairs, interior repairs, electrical, plumbing, mechanical, resilient mitigation, and lead abatement (when required by federal regulations). The jurisdiction will develop a detailed scope of



work and bid the project. The jurisdiction will follow federal procurement requirements, verify contractor eligibility, select the contractor, and directly fund the contractor for completed work. The amount of the loan will be based on the total award and will be secured through a lien with covenants and restrictions filed on the property.

Other Requirements and Enforceability:

Tenants displaced by the rehabilitation or reconstruction activities are eligible for assistance under the Uniform Relocation Act (URA). The program guidelines will define situations where tenants have been displaced and what procedures are in place to address the cost of permanent or temporary relocation.

Special Flood Hazard Area Development:

Rental units located in the SFHA are eligible for rehabilitation and reconstruction activities. If properties are assisted in the SFHA, the scope of work will be required to minimize harm to or within the floodplain, as described in the program guidelines. Rehabilitation activities in the SFHA that include rehabilitation of substantial damage properties or rehabilitation resulting in substantial improvement of the structure as defined in the program guidelines will also be required to meet elevation standards, where feasible. Flood insurance requirements will be required for any use of CDBG-DR funding in the SFHA and will also be recorded as a permanent restrictive covenant on the property to ensure that future owners understand the flood insurance requirements.

As part of the Rental Rehabilitation/Reconstruction program application process, it will also need to be determined if the property has ever received other federal disaster recovery benefits that required the maintenance of flood insurance. If flood insurance was not obtained or maintained, then the applicant will not be eligible for CDBG-DR funding.

Geographic Eligibility:

HUD has identified the following MID areas:

- Breathitt County
- Knott County
- Lecher County
- Perry County
- Pike County (41572)

Kentucky has decided to expand the HUD-identified MID areas in ZIP code 41572 to include the entire county of Pike.

In addition to HUD's identified MIDs, Kentucky has identified the following counties as eligible for CDBG-DR funding.

Casey County, Clay County, Cumberland County, Floyd County, Harlan County, Johnson County, Lee County, Leslie County, Lincoln County, Magoffin County,



Martin County, Owsley County, Powell County, Whitley County, and Wolfe County

Program Responsible Entity or Administering Entity:

City, county, and tribal governments will apply to DLG and assume the role of the responsible entity to operate the Rental Rehabilitation/Reconstruction program. DLG will allow local entities to submit applications for rental housing projects with up to seven units. Existing landlords will apply to the awarded jurisdiction to participate in the rehabilitation and reconstruction program. Beneficiaries will be documented as the existing or initial renters occupying the rehabilitated units.

Applicants must work with a certified grant administrator to assist with application development, grant administration, and activity delivery.

Eligible Property Owners (landlords): Current property owners of rental units must apply to the local jurisdiction for funding. They must be in good standing with the Commonwealth. The property owners may be individuals, for-profit entities, or nonprofit entities. Additional eligibility requirements will be described in the program guidelines.

Eligible Beneficiaries:

The program's beneficiaries are renters who meet the income eligibility or disaster impact criteria including current residents of the project. The buildings once renovated must maintain the required ratio of LMI to non-LMI units for the affordability period.

Program Maximum Assistance:

The maximum award is \$100,000 per unit as a forgivable loan for any rehabilitation or reconstruction project. Program guidelines will stipulate a process for applications to identify situations where exceeding the maximum award amount may be necessary. For example, increased costs of compliance associated with accessibility concerns, environmental mitigation, and other extenuating circumstances may warrant exceeding the maximum award amount. Such requests will be reviewed by DLG on a case-by-case basis.

Program Timeline:

This program will begin in the summer of 2024. The program will end when all funds have been expended and all eligible participants have completed closeout, or 6 years after execution of the grant agreement with HUD.

Program Application Overview:

Application review, approval, and associated funding decisions will be made through evaluation of threshold criteria related to the grant application and subject to funding availability.

For applications to be eligible, applicants must show that the project will:



- Respond to a demonstrated need
- Impact vulnerable communities
- Meet a national objective
- Qualify as a CDBG-DR-eligible activity
- Be located in a declared disaster-affected area

DLG may establish minimum threshold scoring rubric for applications based on the following criteria:

- The project is located in one of the HUD- or grantee-identified MIDs (priority will be given to projects located in the HUD-identified MID areas)
- The budget is comprehensive and reasonable for how many units they plan to assist
- The proposed review of landlord designs and plans will include consideration of mitigation of future hazards and meet a green building standard
 - The project scope takes into consideration the specific location of the unit(s) and will plan accordingly for the specific hazards and natural features that would affect or be affected by the project as feasible
 - Energy-efficient appliances will be included in the units, if replaced
 - Green building standards as outlined in the program guidelines have been acknowledged and will be followed during the construction process
- A potential outreach and marketing plan that landlords will use to advertise the units to disaster-impacted and vulnerable populations has been submitted
- Process is outlined by which the rental unit owners will be evaluated to ensure they
 are in good standing with the Commonwealth and have experience managing rental
 properties
- A proposed relocation plan outline has been submitted, including how the program responsible entity or administering entity will implement the plan once rental units are identified to ensure the plan meets URA requirements

The minimum scoring threshold will allow DLG to review and approve projects on a rolling basis rather than wait for multiple competitive applications to be submitted at the same time.

Program Method of Distribution:

There will be an open application window with deadlines and a competitive review process. DLG will receive the applications and make funding decisions based on the competitiveness and completeness of the application, justification for funding, and feasibility of the program.

DLG will encourage applicants to consider leveraging other funds or look for financing options to fully fund the projects.



Once awarded program funds from DLG, awarded jurisdictions will receive and review applications form landlords. Local jurisdictions must have clear and consistent program guidelines consistent with the State's program.



4.10.5 Housing Counseling and Legal Aid

Program	Budget	HUD-Identified MID Budget	Grantee-Identified MID Budget
Housing Counseling and Legal Aid	\$3,000,000	\$2,400,000	\$600,000

Program Description:

DLG will provide grants to subrecipients to deliver critical support services, the need for which has increased because of the 2022 flood event. This Housing Counseling and Legal Aid program was developed by DLG to provide a wide range of counseling services to renters and homeowners impacted by the 2022 flood.

The program is a collaboration of HUD-certified, nonprofit, community-based organizations that provide a wide range of counseling services. Counselors provide support services, such as foreclosure prevention, relocation services, title transfers and title searches, and debt management. Counselors also assist with application intake for CDBG-DR-funded programs. Housing counselors may provide information to renters participating in the other rental housing programs as well.

This program also will fund legal services needed to help impacted residents transition to more permanent housing.

Program Tieback to Disaster/Unmet Needs:

The program provides services to individuals and households living in the impacted communities or who were impacted by the 2022 flood.

How the Program Will Promote Housing for Vulnerable Populations:

In the aftermath of a disaster, housing counseling and legal services are a critical component of comprehensive disaster relief. Legal resources are often confusing, unattainable, and/or unaffordable to LEP individuals, HUD-defined vulnerable populations, and LMI households as they work through the challenges of recovery that require legal representation, support, and analysis. Failure to resolve these legal issues often results in the denial of recovery resources and/or delays to recovery.

Housing counseling and legal services providers will help impacted residents, vulnerable populations, and members of underserved communities expedite their recovery by:

- Providing access to fair housing information for participants
- Providing guidance and counseling services to LEP households
- Assessing housing needs and financial resources and addressing other concerns about short- and long-term housing
- Discussing the unique assistance needs and resources that are available



- Connecting with State and local recovery resources
- Communicating with lenders, insurance companies, and government agencies
- Supporting application intake and assisting with the necessary paperwork for recovery programs, thereby reducing barriers of entry into recovery and other funding programs
- Reviewing income, expenses, credit, and debt and helping to develop ways to improve a participant's financial situation
- Providing other housing navigation services, as needed

Program National Objective(s):

LMI persons or households and/or Urgent Need.

The program may use the Urgent Need national objective to provide assistance to eligible disaster-impacted applicants with incomes greater than 80% of AMI.

Program Eligibility:

Public Services; HCDA Section 105(a)8; applicable waivers identified in the Allocation Announcement Notice and Consolidated Notice; other applicable waivers or alternative requirements.

Other Program Details:

Housing counseling organizations may provide supportive services, including but not limited to foreclosure prevention, homebuyer financial counseling, relocation advisory services, debt management, and assistance with application intake for CDBG-DR-funded programs. The services also may provide support to navigate insurance requirements, State programs, application submittal, and any technology gaps.

Assistance will be provided to eligible subrecipient legal services providers to deliver recovery-related assistance, such as working through insurance claims; clearing property titles; working through heirship and probate; fighting unlawful evictions and foreclosures; combating contractor scams, disputes, and fraud; assistance with school transfers; and other legal services needed for applicants to complete their recovery.

Financial counseling services will be provided to owners of rental properties who will rent housing at affordable rates to income-qualified tenants. They will receive training on fair housing requirements and compliance requirements for participating in affordable rental programs.

Geographic Eligibility:

HUD has identified the following MID areas:

- Breathitt County
- Knott County
- Lecher County



- Perry County
- Pike County (41572)

Kentucky has decided to expand the HUD-identified MID areas in ZIP code 41572 to include the entire county of Perry.

In addition to HUD's identified MIDs, Kentucky has identified the following counties as eligible for CDBG-DR funding.

Casey County, Clay County, Cumberland County, Floyd County, Harlan County, Johnson County, Lee County, Leslie County, Lincoln County, Magoffin County, Martin County, Owsley County, Powell County, Whitley County, and Wolfe County

Program Responsible Entity or Administering Entity:

Eligible subrecipients include HUD-certified housing counseling agencies, nonprofit organizations, and community-based organizations.

These entities may apply directly to DLG for funding. However, subrecipients cannot assume the role of responsible entity; as such, DLG will remain the responsible entity for direct awards to subrecipients.

Program Maximum Assistance:

The maximum amount allocated to subrecipients will be detailed in the program guidelines and applicable Notice of Funding Availability(NOFA) and will be determined based on such factors as the subrecipient's capacity, the scope of work, the types of services provided, and/or the communities served by the organization.

Method of Distribution:

The Commonwealth will implement this program through subrecipients.

Program Application Overview:

The program policies and public funding announcements will provide information on how qualified organizations are selected as subrecipients, to include all scoring criteria, relative weighting, and minimum requirements. Subrecipients will be selected competitively through a NOFA, competitive procurement, or other process described in the program guidelines.

The program is not competitive for residents seeking housing or legal services.

Program Timeline:

This program will begin in the summer of 2024. The program will end when all funds have been expended and all eligible participants have completed closeout, or 6 years after execution of the grant agreement with HUD.



4.10.6 FEMA Non-Federal Cost Share Buyout Program

Program	Budget	HUD-Identified MID Budget	Grantee-Identified MID Budget
FEMA Non-Federal Cost Share Buyout Program	\$11,300,000	\$9,040,000	\$2,260,000

Program Description:

The CDBG-DR FEMA Non-Federal Cost Share Buyout Program is being limited to the non-Federal cost-share to leverage FEMA programs or activities in areas that are defined in the 2022 Kentucky Action Plan for Disaster Recovery to be high risk for future disasters. Homes and eligible structures will be identified through the application for FEMA Hazard Mitigation Grant Program (HMGP). The identified structures will be purchased and demolished. The program is voluntary and eligible residents will be prioritized based on funding availability and by local planning.

All properties eligible for acquisition and demolition of residential structures must be located within the Disaster Risk Reduction Area (DRRA) and are subject to repetitive damage. As such, low-income properties that are demolished are exempt from Section 104(d) of the HCDA and 24 CFR 42.375. The acquisition of real property is exclusively on a voluntary basis and the unit(s) of local government will not exercise their power of eminent domain to acquire properties or any other involuntary acquisition process.

The CDBG-DR FEMA Non-Federal Cost Share Buyout Program will improve the resiliency of impacted communities by transforming the high-risk disaster-affected areas and parcels of land into local government-owned green space, storm water management systems, or creating a natural buffer to safeguard against future disasters. Because this program seeks to create a natural green space in areas where properties are acquired, the program will not consider properties for rehabilitation/reconstruction activities.

Tie-Back and Damage Requirements:

The property owner must have sustained damage and have qualified for FEMA buyout assistance as a direct result of the 2021 and/or 2022 flooding disaster events and located within a floodplain (any land area susceptible to being inundated by floodwaters from any source), a floodway (type of floodplain where the channel is built to take the residual floodwaters), or other identified Disaster Risk Reduction Area that is intended to reduce risk from future hazards.

How the Program Will Promote Housing for Vulnerable Populations:

The program will move vulnerable populations from harms way by purchasing properties and creating green space. The program will include a Safe Housing Incentive that will



further assist vulnerable populations move into safe long-term housing outside of highrisk, disaster-affected areas.

Program Definition of Second Home/Eligibility:

Per the requirements in the Consolidated Notice, properties that served as second homes at the time of or following the disaster are not eligible for assistance for rehabilitation, reconstruction, new construction, or replacement. A "second home" is defined as a home that is not the primary residence of the owner, a tenant, or any occupant at the time of the disaster or at the time of application for CDBG-DR assistance. This prohibition does not apply to acquisitions that meet the definition of a buyout.

CDBG-DR National Objective:

Assistance provided under this program will either meet the national objectives of benefiting LMI persons or households (LMH), providing housing incentives to low to moderate income households (LMHI), benefiting low to moderate income area (LMA) benefit, or addressing an urgent need.

The program may use the Urgent Need national objective to assist eligible disaster-impacted applicants with incomes greater than 80% AMI. The national objective will be met based on applicant's household income verified at the time of award by the jurisdiction to the beneficiary.

Program Eligible Activities:

Acquisition and clearance; safe housing incentives; HCDA Section 105(a)1, 4, 5, 9, 11, and 14; applicable waivers identified in the Allocation Announcement Notice and Consolidated Notice (87 FR 31636), other applicable waivers or alternative requirements.

<u>Buyout</u> is the acquisition of a property owner's real property located in the floodplain, floodway, and/or other disaster-affected area for the specific purpose of reducing the risk of property damage from future hazards. The acquisition must immediately provide a benefit to damaged property owners located in the Disaster Risk Reduction Area (DRRA), providing them with a pre-disaster fair-market value of their damaged property.

The FEMA Non-Federal Cost Share Buyout Program is limited exclusively to those property owners who have been affected property affected by the 2021 and/or 2022 flooding disaster events in the HUD Identified MID areas and any property affected by the 2022 flooding disaster event in a State-Identified MID area . All property owners must have been approved for buyout assistance by FEMA. All funds will be disbursed by the subrecipient to all property owners and all relocation-eligible tenants.



Relocation Assistance for Owners' Tenants refers to property owners renting a unit to tenants who would be eligible for this assistance. If any property owner of a residential home or unit participates in the FEMA Non-Federal Cost Share Buyout Program and that home or unit contains tenants that will are required to be relocated, the tenants are considered to be displaced persons who are eligible for relocation benefits under the Uniform Relocation Act (URA).

<u>A safe housing incentive</u> is any incentive provided to encourage households to relocate to suitable housing in a lower risk area. The payment is in addition to the agreed upon purchase price of the property and will be determined on a case-by-case bases. Funds will not be provided to a homeowner to compensate them for an estimated or actual amount of loss from the declared disaster.

Ineligible Activities for the FEMA Non-Federal Cost Share Buyout Program include:

- Second homes,
- Sold homes.
- Vacant lots/land,
- Agricultural land,
- Commercial structures,
- Travel trailers/RVs, and
- Boats.

Geographic Eligibility:

All properties participating in this program must be located in a floodway or other highrisk, disaster-affected areas known as a Disaster Risk Reduction Area (DRRA).

The DRRA will be determined after consultation with FEMA and will mirror the FEMA designated buyout areas. They will be a high risk for flooding. They will be described in the program policies.

Geographic eligible areas are defined as any property affected by the 2021 and/or 2022 flooding disaster events in the HUD Identified MID areas and any property affected by the 2022 flooding disaster event in a State-Identified MID area. properties must be located in a Federally determined floodplain or floodway or DRRA.

Program Responsible Entity or Administering Entity:

The Kentucky Emergency Management (KYEM) will be the administering entity for this program. DLG will enter into a subrecipient agreement with KYEM to outline the roles and responsibilities for this program. DLG will remain the Responsible Entity for environmental compliance and oversight of the program to ensure it meets all CDBG-DR requirements.



Eligible Beneficiaries:

Eligible property owners include those who have also qualified for FEMA buyout assistance:

- Owner-Occupants Damaged single-family structures located in a HUD-Identified MID and/or State-Identified MID.
- Owner-Occupants on Non-Owned Land
- Rental Property Owners Damaged rental single-family or duplex units located in a HUD-Identified MID and/or State-Identified MID.

Clear Title

All property owners must transfer their interests in the property or grant the floodplain easement required by the FEMA Non-Federal Cost Share Buyout Program in order for the property to be eligible under the program.

Tenants

If the property that is purchased under the FEMA Non-Federal Cost Share Buyout Program contains a tenant(s) that will be required to be located as a result of the program, the tenants are considered displaced persons who are eligible for relocation benefits under the Uniform Relocation Act (URA). Because all acquisitions are considered to be voluntary under this program, property owners are not eligible for additional assistance under the URA and Real Property Acquisition Policies Act.

Other Program Details:

All program funded projects will be undertaken as a voluntary acquisition activity. Neither the State, nor any of its subrecipients, shall expropriate land, nor shall the state or its designee exercise its power of eminent domain, if applicable.

The FEMA HMGP program will apply a restrictive covenant on the property in perpetuity meaning that the property will be dedicated and maintained in perpetuity for a use that is compatible with open space, recreational, floodplain and wetlands management practices, or other disaster-risk reduction practices. No new structure will be erected on property acquired or accepted under the program other than those approved by KYEM.

DLG will work with KYEM to establish an open space management plan or equivalent before implementation. The plan will be fully transparent about the planned use of acquired properties post buyout, or the process by which the planned use will be determined and enforced.



Program Maximum Assistance:

All acquisition awards are limited to the pre-disaster fair market value of the property, which is determined at the time of the appraisal of the property. All awards are subject to the Robert T Stafford Act, requiring that all fund funds used for the same purpose as the CDBG-DR funds be deducted as a duplication of benefit. The maximum total CDBG-DR assistance for which an applicant is eligible for acquisition assistance is 13% of FEMA assessed Fair Market Value and any applicable relocation incentives.

How the Program Promotes Long-Term Resilience:

The program promotes long-term resilience by relocating people out of harms way and by creating an open space in high-risk, disaster-affected areas. In future flood events, structures and people will not be as affected in the buyout areas because they will not be inhabited.

Program Method of Distribution:

The program will be administered by KYEM and follow their process for awarding HMGP funding. This program will be the non-federal cost share for that program.

Program Timeline:

This program will begin after approval of this Action Plan, which is anticipated to be within the first half of 2024. The program will end when all funds have been expended and all eligible participants have completed closeout, or 6 years after execution of the grant agreement with HUD.



4.10.7 Small Business Grant Program

Program	Budget	HUD-Identified MID Budget	Grantee-Identified MID Budget
Small Business Grant Program	\$3,000,000	\$2,400,000	\$600,000

Program Description:

CDBG-DR funds can be used for CDBG-DR-eligible activities related to economic revitalization. The attraction, retention, and return of businesses and jobs to a disaster-impacted area is critical to long-term recovery. For CDBG-DR purposes, economic revitalization may include any CDBG-DR-eligible activity that demonstrably restores and improves the local economy through job creation and retention or by expanding access to goods and services.

DLG will prioritize economic revitalization funding in LMI and socially vulnerable communities that include members of protected classes, HUD-identified vulnerable populations, and historically underserved communities. Economic revitalization recipients will also be required to advertise and promote funding for Section 3 businesses and workers.

The Small Business Grant program is designed to allow for a flexible range of eligible activities to help local entities meet the economic recovery or mitigation needs of their disaster-impacted communities. Each activity must clearly have a tie to revitalizing disaster-impacted communities. This program is designed to promote sustainable long-term recovery by implementing projects that account for the unique hazards, opportunities, land use restrictions, underserved communities, and disaster impacts within Kentucky's impacted communities. Subrecipients will be required to describe the data and/or planning analysis they used in their project prioritization process, including how their projects address the following opportunities, as applicable:

- How the project supports members of protected classes, historically underserved communities, and/or vulnerable populations.
- How the project spurs economic growth and retains or creates jobs to replace those that were lost.

Program Tieback to Disaster and Unmet Needs:

This program addresses unmet recovery and mitigation economic revitalization needs in HUD-identified and grantee-identified MIDs after deducting any duplication of benefits from other federal, State, or private sources.

Program National Objective(s):

The program will meet the national objective of LMI job creation or retention (LMJ). HUD has provided a waiver allowing economic revitalization programs to identify the LMI jobs benefit by documenting, for each person employed, the name of the business, type of



job, and the annual wages or salary of the job. HUD will consider the person incomequalified if the person's annual wages or salary of the job is at or under the HUD-established income limit for a one-person family. This method replaces the standard CDBG requirement in which grantees must review the annual wages or salary of a job compared to the person's total household income and size (87 FR 31636 II.D.2.).

Program Eligible Activities:

Economic Revitalization and Development; HCDA Section 105(a)15, 17 and 19; applicable waivers identified in the Allocation Announcement Notice and Consolidated Notice; other applicable waivers or alternative requirements.

Other Program Details:

DLG will provide funding for the following activities:

- Working capital
- Purchase of equipment
- Job retention or job creation if recipient can prove the job replacement is for jobs that were lost as a result of the declared disaster.

Program Responsible Entity or Administering Entity:

City, county, and tribal governments will apply to DLG and assume the role of the responsible entity. Applications will include information about the business entity they will be assisting with funds.

Applicants must work with a certified grant administrator to assist with application development, grant administration, and activity delivery.

Eligible Beneficiaries:

Eligible applicants will provide funding to business entities that will provide jobs for LMI individuals. These LMI individuals hired or retained are the program beneficiaries. Fiftyone percent of the jobs created or retained as a result of CDBG-DR funding will be for LMI individuals.

Program Underwriting:

DLG will review all applications, focusing on the following criteria for each proposed business project:

- Reasonable project costs
- Commitment of all project sources of financing
- Substitution of CDBG-DR funds for nonfederal financial support has been avoided
- Financial feasibility of the project
- Assurance that CDBG-DR funds will be disbursed on a pro rata basis

Geographic Eligibility:



HUD has identified the following MID areas:

- Breathitt County
- Knott County
- Lecher County
- Perry County
- Pike County (41572)

Kentucky has decided to expand the HUD-identified MID areas in ZIP code 41572 to include the entire county of Pike.

In addition to HUD's identified MIDs, Kentucky has identified the following counties as eligible for CDBG-DR funding.

Casey County, Clay County, Cumberland County, Floyd County, Harlan County, Johnson County, Lee County, Leslie County, Lincoln County, Magoffin County, Martin County, Owsley County, Powell County, Whitley County, and Wolfe County

Program Maximum Assistance:

The grant assistance for the Small Business Grant program will be tiered and on a perassisted-business basis:

- \$200,000 max assistance for operating capital for qualified businesses
- \$20,000 per LMI job retained or replaced, up to \$200,000

The Federal Register Notice waived the public benefit standard that sets the maximum per job grant limit. Each applicant must maintain documentation of the creation and retention of total jobs, number of jobs within appropriate salary ranges, and the average amount of assistance per job.

Program Method of Distribution:

There will be an open application window and review process. DLG will receive the applications and make funding decisions based on the completeness of the application, justification for funding, and feasibility of the project.

Program Application Overview:

Application approval and associated funding allocations will be made through evaluation of threshold criteria related to the grant application and subject to funding availability. DLG will assess each application based on the response to the following criteria. The project must:

- Be an eligible activity under CDBG-DR
- Meet a CDBG-DR national objective
- Be located in one of the HUD- or grantee-identified MIDs
- Demonstrate how the project will address a disaster-related impact
- State how many LMI and non-LMI jobs will be retained or created with the funding



- Be cost-reasonable
- List other leveraged funds
- If operating capital is used, show the ability of the applicant to operate and maintain the project beyond the life of the CDBG-DR grant
- Demonstrate how the project positively impacts members of protected classes, HUDdefined vulnerable populations, and/or historically underserved communities from the risks in each of the respective impacted communities
- State other benefits of the project

Program Timeline:

This program will begin in the spring of 2024. The program will end when all funds have been expended and all eligible participants have completed closeout, or 6 years after execution of the grant agreement with HUD.



4.10.8 Infrastructure

Program	Budget	HUD-Identified MID Budget	Grantee-Identified MID Budget
Public Infrastructure, Stormwater Management, Debris Removal, Broadband, Watershed Restoration, Roads, and Bridges	\$134,389,000	\$ 107,511,200	\$ 26,877,800

Program Description:

This program provides funding for infrastructure projects that will help impacted communities recover from the 2022 storm events and become more resilient to current and future natural hazards. Under this program, DLG will seek to fund recovery activities including improvements to community water and sewer systems and mitigation activities such as stormwater management systems, both engineered and nature based. DLG developed this program to not only support communities in replacing and rebuilding what was damaged or lost in the disaster event but also to implement mitigation measures. The goal of the Public Infrastructure and Stormwater Management program is to provide a resilient recovery by:

- Reducing or eliminating the long-term risk of loss of life, injury, and damage from future disaster events
- · Recovering from the disaster impacts
- Protecting publicly funded recovery investments in impacted communities

DLG will prioritize projects that provide the essential public infrastructure in LMI and socially vulnerable communities, protect life and property, and address the needs of members of protected classes, HUD-identified vulnerable populations, and historically underserved communities. Public infrastructure projects will be selected through DLG's competitive application process.

DLG anticipates that the majority of the funding will be utilized to develop infrastructure on "high ground" sites and carry out these activities directly. If funding is still available, DLG will open applications to other eligible applicants.

How the Program Will Advance Long-Term Resilience:

This program is designed to promote sound, sustainable long-term recovery and projects that account for the unique hazards, opportunities, land use restrictions, underserved communities, and disaster impacts within Kentucky's impacted communities.

Applicants will be required to describe the data and/or planning analysis they will use in their evaluation of hazard risk, including climate-related natural hazards. Applicants will also be required to demonstrate how the projects will be operated and maintained beyond the life of the CDBG-DR grant, including incorporating technologies to prevent



early failures of the project.

Eligible projects may consider how to mitigate, eliminate, or reduce loss of life or property with respect to the natural hazards identified in the <u>Mitigation Needs Assessment</u>. Applicants seeking to incorporate mitigation should evaluate whether their project:

- Mitigates the risk to public infrastructure
- Mitigates the risk to one or more of FEMA's community lifelines, including safety and security; food, water, and shelter; health and medical; energy; communications; transportation; and hazardous materials
- Incorporates nature-based solutions
- Protects and benefits disadvantaged communities
- Promotes resiliency through ancillary or triple bottom line benefits (social, environmental, and economic benefits)
- Considers climate change and future conditions
- Leverages federal, State, and local partnerships

Program Tieback to Disaster and Unmet Needs:

This program addresses unmet recovery and mitigation needs for public infrastructure in HUD-identified and grantee-identified MIDS. Disaster-related impacts also will be part of the competitive application review criteria.

Program National Objective(s):

Low to moderate income area (LMA) benefit and Urgent Need (UN) national objectives

Assistance provided under this program will meet the national objectives of benefiting LMI areas or addressing an Urgent Need.

The Urgent Need national objective will only be used when an LMI national objective cannot be achieved through the project, but the project has demonstrable recovery or mitigation benefits within the HUD- or grantee-identified MID. Each approved application will describe the urgency, type, scale, and location of the disaster-related impact that will be addressed through the project.

Program Eligible Activities:

Acquisition, construction, reconstruction, or installation of public works, facilities, and site or other improvements; HCDA Section 105(a)1, 2, 4, 9 and 14; applicable waivers identified in the Allocation Announcement Notice and Consolidated Notice (88 FR 6393); other applicable waivers or alternative requirements. Activities may include acquisition, planning, engineering, and construction. Infrastructure improvements can also include improvements intended for flood protection, drainage improvement, and hazard mitigation. Types of eligible projects include:

Improvement or rehabilitation of existing infrastructure such as



community water and sewer systems

- New or enhanced stormwater management practices
- Expand Broadband Access
- Repair Damaged Roads and Bridges
- Watershed Restoration
- Debris Removal

Funds cannot be used to cover the costs for maintenance and operation, purchase of construction equipment, or buildings used for general use by government entities.

Private utilities can be funded with CDBG-DR funds.

Geographic Eligibility:

HUD-identified MID areas:

- Breathitt County
- Knott County
- Letcher County
- Perry County
- Pike County (41572)

Kentucky has decided to expand the HUD-identified MID area in ZIP codes 41572 to include the entire county of Pike.

In addition to HUD's identified MIDs, Kentucky has identified the following counties as eligible for CDBG-DR funding.

Casey County, Clay County, Cumberland County, Floyd County, Harlan County, Johnson County, Lee County, Leslie County, Lincoln County, Magoffin County, Martin County, Owsley County, Powell County, Whitley County, and Wolfe County

Program Responsible Entity or Administering Entity:

State government agencies, city, county, and tribal governments will apply to DLG and assume the role of the responsible entity to implement public infrastructure projects. Eligible applicants may work with qualified organizations or partners to help implement the projects.

Applicants must work with a certified grant administrator to assist with application development, grant administration, and activity delivery.

Eligible Beneficiaries:

Beneficiaries of public infrastructure projects will be those residents located within the defined service area of the public facility. If the service area in which the infrastructure is located contains 51% or more LMI residents, then the service area can be considered to meet the LMI national objective. If the service area serves less than 51% LMI, it will be considered an Urgent Need project.



Program Maximum Assistance:

The maximum assistance available is \$10 million per project. Funding is allocated for each project based on the eligibility criteria below. Each project will be evaluated related to the costs and benefits of the infrastructure project. These benefits will not only include recovery but also consider the long-term benefits of protection against future risks.

Program Method of Distribution:

There will be an open application window with deadlines and a competitive review process. DLG will receive the applications and make funding decisions based on the competitiveness and completeness of the application, justification for funding, and feasibility of the project. DLG may coordinate with other State partners, such as the Kentucky Division of Water and KAMM, to provide technical assistance to communities in developing applications and assist in evaluating and scoring applications based on the criteria described in this plan.

Program Application Overview:

Application approval and associated funding allocations will be made through evaluation of threshold criteria related to the grant application and subject to funding availability. DLG will assess each application based on the response to the following criteria: For applications to be eligible, applicants must show the project:

- Is an eligible activity under CDBG-DR
- Meets a CDBG-DR national objective
- Mitigates risk to critical public infrastructure
- Is located in the disaster impacted area

DLG will establish weighted scoring that will assess such factors as the following:

- Whether the project is located in one of the HUD- or grantee-identified MIDs
- How the project will address a disaster-related impact
- Whether the project can be implemented successfully as designed
- How effective the proposed project is in protecting the public, including members of protected classes, HUD-defined vulnerable populations, and historically underserved communities, from the risks in each of the respective impacted communities
- How the project will mitigate natural hazard risk to critical structures, facilities, and systems
- Whether the project considers future conditions
- Whether the project incorporates nature-based solutions such as gradestabilization structures, wetland development, riparian buffers or filter strips, or Karst stormwater best management practices
- The outreach and engagement plan and efforts carried out by the applicant
- The cost-reasonableness of the project (applications must include an



engineer's estimate or equivalent)

- Other funds leveraged
- The ability of the applicant to operate and maintain the project beyond the life of the CDBG-DR grant
- · Other benefits of the project

Program Timeline:

This program will begin in the spring of 2024. The program will end when all funds have been expended and all eligible participants have completed closeout, or 6 years after execution of the grant agreement with HUD.

Broadband Infrastructure in Housing

Broadband Infrastructure in Housing Any substantial rehabilitation or new construction of a building with more than four (4) rental units will include installation of broadband infrastructure, except when:

- The location of the new construction or substantial rehabilitation makes the broadband infrastructure infeasible:
- The cost of installing broadband infrastructure would result in a fundamental alteration in the nature of its program or activity or in an undue financial burden; or
- The structure of the housing to be substantially rehabilitated makes installation of broadband infrastructure infeasible.

Any new construction or substantial rehabilitation of a building with more than four rental units must include installation of broadband infrastructure, with the following exceptions:

- The location of the new construction or substantial rehabilitation makes installation of broadband infrastructure infeasible:
- The cost of installing broadband infrastructure would result in a fundamental alteration in the nature of a program or activity or in an undue financial burden; or
- The structure of the housing to be substantially rehabilitated makes installation of broadband infrastructure infeasible.

The state will require the review for the feasibility of implementing the requisite broadband infrastructure in the plans and specifications approval process and will perform on-site inspections during construction and post construction to ensure compliance, where applicable.



ROADS AND BRIDGES

The 2022 flooding disaster devastated roads and bridges throughout the Commonwealth of Kentucky. The Kentucky Transportation Cabinet estimate state highways in Breathitt and Perry counties have \$13-\$15 million in damages. Local, state, and federal roads and bridges were all impacted with closures. After inspecting almost 1,100 bridges across the disaster area, KYTC determined over 170 bridges were in need of repair and almost 100 of those would be full replacement or replacement of the bridge's superstructure. In the aftermath of the disaster, the Kentucky Transportation Cabinet and local governments moved quickly to provide emergency and temporary repairs to enable roads to reopen. However, over a year after the flooding began, work still remains to fully restore roads throughout the state.

Due to closures on many of the roadways, other local roads that were not rated for heavy use were more heavily used, causing additional wear and tear. These indirect impacts on local roads and privately-owned roads made recovery efforts even more difficult. The local roads are used for personal travel for Kentucky's individuals and families and for the transportation of agricultural equipment, livestock, feed, and coal trucks, making these roads critical to the state economy. These indirect impacts may not be covered by federal disaster recovery assistance, with responsibility potentially falling on the local and state governments.



4.10.9 Planning

Program	Budget	HUD-Identified MID Budget	Grantee-Identified MID Budget
Resilience Planning	\$1,500,000	\$1,200,000	\$300,000

Program Description:

The Resilience Planning program will make awards to UGLGs and contracted partner organizations to support local resilience and watershed planning. The program will build on the existing efforts of State, local, and regional hazard mitigation, watershed, and resiliency planning. Resilience is defined as a community's ability to minimize damage and recover quickly from extreme events and changing conditions, including natural hazard risks.

Depending on funding availability, types of activities could include but are not limited to:

Updating or creating watershed plans by partnering with appropriate water basin coordinators.

DLG will provide funding for city, county, and tribal governments to work with the seven watershed planning areas to update or create watershed plans. Each of the seven watershed areas have a basin coordinator whose planning efforts are supported by the Kentucky Energy and Environment Cabinet. Together, the applicant and the basin coordinators will create a strategic watershed plan that will include projects to improve the water quality and reduce flood risk within the geographic watershed. Recommended actions could be constructing natural structures like wetland development, riparian buffers/filter strips, and stream back restoration. The planning processes should follow the Watershed Planning Guidebook for Kentucky Communities. There are HUD- and grantee-identified MID counties located in all seven basin districts. Most of the counties do not have a current watershed plan.

Developing local plans that focus on mitigation and resiliency.

Kentucky's planning allocation of CDBG-DR funds may also be used to create or update local comprehensive plans that emphasis resiliency and mitigation activities as they relate to housing development, public land use, and infrastructure. Plans can involve the development of updated local codes and standards to improve resilience, including using FEMA's Building Codes Toolkit or current IBC codes. Funding may also be used to develop floodplain ordinances with higher regulatory standards or other planning efforts designed for mitigation and resiliency. Applicants can work with the Kentucky Association of Mitigation Managers (KAMM) to provide information and best practices. KAMM membership includes local, State, and federal officials; floodplain coordinators; planning and zoning officials; engineers; surveyors; GIS specialists; hydrologists; and public safety and emergency managers.



How the Program Promotes Equity in Recovery and Housing for Vulnerable Populations:

DLG will ensure to prioritize planning work focused on mitigation in LMI and socially vulnerable communities, including for members of protected classes, HUD-identified vulnerable populations, and historically underserved communities.

How the Program Will Advance Long-Term Resilience:

This program meets the definition of long-term resilience through the creation of comprehensive, local, and watershed plans that promote resilient land use, redevelopment, and long-term recovery as well as considering future risk conditions. The plans will enhance the value and integrity of the social, ecological, and economic resources in the region; improve public access and recreational opportunities; and reach underserved and socially vulnerable populations.

Program Tieback to Disaster and Unmet Needs:

This program addresses unmet recovery and mitigation needs for planning in HUDidentified and grantee-identified MIDs. How the project addresses disaster-related impacts, underserved communities, and localities with outdated or stale plans will also be part of the application review criteria.

Program National Objective(s):

Planning activities are presumed to meet a national objective under the requirements at 24 CFR 570.208(d)(4).

Program Eligible Activities:

Planning; HCDA Section 105(a)12 and 16; applicable waivers identified in the Allocation Announcement Notice and Consolidated Notice (87 FR 31636); other applicable waivers or alternative requirements.

Eligible Applicants:

Eligible applicants are UGLGs that include cities, counties, and tribal governments. Eligible applicants can work with nonprofit planning organizations.

Applicants must work with a certified grant administrator to assist with project development, application, and activity delivery. Applicants who lack the capacity to produce planning documents internally should also contract with another qualified entity to lead the planning activity.

Geographic Eligibility:

HUD-identified MID areas:

- Breathitt County
- Knott County



- Letcher County
- Perry County
- Pike County (41572)

Kentucky has decided to expand the HUD-identified MID area in ZIP codes 41572 to include the entire county of Pike.

In addition to HUD's identified MIDs, Kentucky has identified the following counties as eligible for CDBG-DR funding.

Casey County, Clay County, Cumberland County, Floyd County, Harlan County, Johnson County, Lee County, Leslie County, Lincoln County, Magoffin County, Martin County, Owsley County, Powell County, Whitley County, and Wolfe County

Program Maximum Assistance:

The assistance that eligible applicants may receive per plan is between \$25,000 and \$100,000. The amount will depend on the scope and type of plan.

Program Method of Distribution:

There will be an open application window with deadlines and a competitive review process. DLG will receive the applications and make funding decisions based on the competitiveness and completeness of the application and justification for funding. DLG may coordinate with other State partners, such as Kentucky Division of Water and KAMM, to provide technical assistance to communities in developing applications and assist with evaluating and scoring applications based on the criteria described in this plan.

Program Application Overview:

Application approval and associated funding allocations will be made through evaluation of threshold criteria related to the grant application and subject to funding availability. DLG will assess each application based on the response to the following criteria. For

applications to be eligible, the project must:

- Be an eligible activity under CDBG-DR
- Have a proposed plan that will mitigate risk
- Be located in the disaster-impacted area
- DLG will establish weighted scoring that will assess such factors as the following:
- Proposed project is located in one of the HUD- or grantee-identified MIDs (priority will be given to areas in the HUD-identified MID areas)
- Proposed plan is in alignment with meeting the CDBG-DR goal of helping mitigate future disaster risks
- Degree to which the proposed plan will consider and mitigate risks to members of protected classes, HUD-defined vulnerable populations, and historically underserved communities
- Proposed plan will include a path for adopting and implementing the plan



Program Timeline:

This program will begin in the spring of 2024. The program will end when all funds have been expended and all eligible participants have completed closeout, or 6 years after execution of the grant agreement with HUD.

192



4.10.10 Administrative

Program	Budget	HUD-Identified MID Budget	Grantee-Identified MID Budget
Administrative	\$14,899,700	\$11,919,760	\$2,979,940

Program Description:

Administration costs are necessary to support expenses related to administrative activities and include contract development, overall grant management, compliance and monitoring, and other costs specified as eligible administrative expenses in 24 CFR 570.206. Up to 5% of the overall grant and any program income may be used for administration of the grant, inclusive of administrative costs incurred by DLG.

Program Eligible Activities:

Program administrative costs, defined at 24 CFR 570.205 and 570.206, and any applicable waivers or alternative requirements are eligible.



5 Appendix



5 Appendix

5.1 Certifications

- a. The grantee certifies that it has in effect and is following a residential anti displacement and relocation assistance plan (RARAP) in connection with any activity assisted with CDBG–DR grant funds that fulfills the requirements of Section 104(d), 24 CFR part 42, and 24 CFR part 570, as amended by waivers and alternative requirements.
- b. The grantee certifies its compliance with restrictions on lobbying required by 24 CFR part 87, together with disclosure forms, if required by part 87.
- c. The grantee certifies that the action plan for disaster recovery is authorized under state and local law (as applicable) and that the grantee, and any entity or entities designated by the grantee, and any contractor, subrecipient, or designated public agency carrying out an activity with CDBG–DR funds, possess(es) the legal authority to carry out the program for which it is seeking funding, in accordance with applicable HUD regulations as modified by waivers and alternative requirements.
- d. The grantee certifies that activities to be undertaken with CDBG–DR funds are consistent with its action plan.
- e. The grantee certifies that it will comply with the acquisition and relocation requirements of the URA, as amended, and implementing regulations at 49 CFR part 24, as such requirements may be modified by waivers or alternative requirements.
- f. The grantee certifies that it will comply with section 3 of the Housing and Urban Development Act of 1968 (12 U.S.C. 1701u) and implementing regulations at 24 CFR part 75.
- g. The grantee certifies that it is following a detailed citizen participation plan that satisfies the requirements of 24 CFR 91.115 or 91.105 (except as provided for in waivers and alternative requirements). Also, each local government receiving assistance from a state grantee must follow a detailed citizen participation plan that satisfies the requirements of 24 CFR 570.486 (except as provided for in waivers and alternative requirements).
- h. State grantee certifies that it has consulted with all disaster-affected local governments (including any CDBG-entitlement grantees), Indian tribes, and any local public housing authorities in determining the use of funds, including the method of distribution of funding, or activities carried out directly by the state.
- i. The grantee certifies that it is complying with each of the following criteria:
 - (1) Funds will be used solely for necessary expenses related to disaster relief, long-term recovery, restoration of infrastructure and housing, economic revitalization, and mitigation in the most impacted and distressed areas for which the President



- declared a major disaster pursuant to the Robert T. Stafford Disaster Relief and Emergency Assistance Act of 1974 (42 U.S.C. 5121 et seq.).
- (2) With respect to activities expected to be assisted with CDBG–DR funds, the action plan has been developed so as to give the maximum feasible priority to activities that will benefit low- and moderate-income families.
- (3) The aggregate use of CDBG–DR funds shall principally benefit low- and moderate income families in a manner that ensures that at least 70 percent (or another percentage permitted by HUD in a waiver) of the grant amount is expended for activities that benefit such persons.
- (4) The grantee will not attempt to recover any capital costs of public improvements assisted with CDBG–DR grant funds, by assessing any amount against properties owned and occupied by persons of low- and moderate-income, including any fee charged or assessment made as a condition of obtaining access to such public improvements, unless:
 - (a) Disaster recovery grant funds are used to pay the proportion of such fee or assessment that relates to the capital costs of such public improvements that are financed from revenue sources other than under this title; or
 - (b) for purposes of assessing any amount against properties owned and occupied by persons of moderate income, the grantee certifies to the Secretary that it lacks sufficient CDBG funds (in any form) to comply with the requirements of clause (a).
- j. State and local government grantees certify that the grant will be conducted and administered in conformity with title VI of the Civil Rights Act of 1964 (42 U.S.C. 2000d), the Fair Housing Act (42 U.S.C. 3601–3619), and implementing regulations, and that it will affirmatively further fair housing. An Indian tribe grantee certifies that the grant will be conducted and administered in conformity with the Indian Civil Rights Act.
- k. The grantee certifies that it has adopted and is enforcing the following policies, and, in addition, state grantees must certify that they will require local governments that receive their grant funds to certify that they have adopted and are enforcing:
 - A policy prohibiting the use of excessive force by law enforcement agencies within its jurisdiction against any individuals engaged in nonviolent civil rights demonstrations; and
 - (2) A policy of enforcing applicable state and local laws against physically barring entrance to or exit from a facility or location that is the subject of such nonviolent civil rights demonstrations within its jurisdiction.
- I. The grantee certifies that it (and any subrecipient or administering entity) currently has or will develop and maintain the capacity to carry out disaster recovery activities in a timely manner and that the grantee has reviewed the requirements applicable to the use of grant funds.
- The grantee certifies to the accuracy of its Financial Management and Grant Compliance Certification Requirements, or other recent certification submission, if



- approved by HUD, and related supporting documentation as provided in section III.A.1. of the Consolidated Notice and the grantee's implementation plan and related submissions to HUD as provided in section III.A.2. of the Consolidated Notice.
- n. The grantee certifies that it will not use CDBG–DR funds for any activity in an area identified as flood prone for land use or hazard mitigation planning purposes by the state, local, or tribal government or delineated as a Special Flood Hazard Area (or 100-year floodplain) in FEMA's most current flood advisory maps, unless it also ensures that the action is designed or modified to minimize harm to or within the floodplain, in accordance with Executive Order 11988 and 24 CFR part 55. The relevant data source for this provision is the state, local, and tribal government land use regulations and hazard mitigation plans and the latest-issued FEMA data or guidance, which includes advisory data (such as Advisory Base Flood Elevations) or preliminary and final Flood Insurance Rate Maps.
- o. The grantee certifies that its activities concerning lead-based paint will comply with the requirements of 24 CFR part 35, subparts A, B, J, K, and R.
- p. The grantee certifies that it will comply with environmental requirements at 24 CFR part 58.
- q. The grantee certifies that it will comply with the provisions of title I of the HCDA and with other applicable laws.



5.2 Waivers

New housing construction waiver and alternative requirement. 42 U.S.C. 5305(a) and 24 CFR 570.207(b)(3) are waived to the extent necessary to permit new housing construction, subject to the following alternative requirement. When a CDBG-DR grantee carries out a new housing construction activity, 24 CFR 570.202 shall apply and shall be read to extend to new construction in addition to rehabilitation assistance. Private individuals and entities must remain compliant with federal accessibility requirements as well as with the applicable site selection requirements of 24 CFR 1.4(b)(3) and 8.4(b)(5).

Construction standards for new construction, reconstruction, and rehabilitation. HUD is adopting an alternative requirement to require grantees to adhere to the applicable construction standards in II.B.2.a. through II.B.2.d. when carrying out activities to construct, reconstruct, or rehabilitate residential structures with CDBG–DR funds as part of activities eligible under 42 U.S.C. 5305(a) (including activities authorized by waiver and alternative requirement). For purposes of the Consolidated Notice, the terms "substantial damage" and "substantial improvement" shall be as defined in 44 CFR 59.1 unless otherwise noted.

Green and resilient building standard for new construction and reconstruction of housing. Grantees must meet the Green and Resilient Building Standard, as defined in this subparagraph, for: (i) all new construction and reconstruction (i.e., demolishing a housing unit and rebuilding it on the same lot in substantially the same manner) of residential buildings and (ii) all rehabilitation activities of substantially damaged residential buildings, including changes to structural elements such as flooring systems, columns, or load-bearing interior or exterior walls. The Green and Resilient Building Standard requires that all construction covered by the paragraph above and assisted with CDBG-DR funds meet an industry-recognized standard that has achieved certification under (i) Enterprise Green Communities; (ii) LEED (New Construction, Homes, Midrise, Existing Buildings Operations and Maintenance, or Neighborhood Development); (iii) ICC-700 National Green Building Standard Green+ Resilience; (iv) Living Building Challenge; or (v) any other equivalent comprehensive green building program acceptable to HUD. Additionally, all such covered construction must achieve a minimum energy efficiency standard, such as (i) ENERGY STAR (Certified Homes or Multifamily High-Rise); (ii) DOE Zero Energy Ready Home; (iii) EarthCraft House, EarthCraft Multifamily; (iv) Passive House Institute Passive Building or EnerPHit certification from the Passive House Institute US (PHIUS), International Passive House Association; (v) Greenpoint Rated New Home, Greenpoint Rated Existing Home (Whole House or Whole Building label); (vi) Earth Advantage New Homes; or (vii) any other equivalent energy efficiency standard acceptable to HUD. Grantees must identify, in each project file, which of these Green and Resilient Building Standards will be used for any building subject to this paragraph. However, grantees are not required to use the same standards for each project or building.



Standards for rehabilitation of non substantially damaged residential buildings.

For rehabilitation other than the rehabilitation of substantially damaged residential buildings described in section II.B.2.a. above, grantees must follow the guidelines specified in the HUD CPD Green Building Retrofit Checklist. Grantees must apply these guidelines to the extent applicable for the rehabilitation work undertaken, for example, the use of mold resistant products when replacing surfaces such as drywall. Products and appliances replaced as part of the rehabilitation work, must be ENERGY STARlabeled, WaterSense-labeled, or Federal Energy Management Program (FEMP)-designated products or appliances.

Elevation standards for new construction, reconstruction, and rehabilitation of substantial damage, or rehabilitation resulting in substantial improvements. The following elevation standards apply to new construction, rehabilitation of substantial damage, or rehabilitation resulting in substantial improvement of residential structures located in an area delineated as a special flood hazard area or equivalent in FEMA's data sources. 24 CFR 55.2(b)(1) provides additional information on data sources, which apply to all floodplain designations. All structures, defined at 44 CFR 59.1, designed principally for residential use, and located in the one percent annual chance (or 100year) floodplain, that receive assistance for new construction, reconstruction, rehabilitation of substantial damage, or rehabilitation that results in substantial improvement, as defined at 24 CFR 55.2(b)(10), must be elevated with the lowest floor, including the basement, at least two feet above the one percent annual chance floodplain elevation (base flood elevation). Mixed-use structures with no dwelling units and no residents below two feet above base flood elevation, must be elevated or floodproofed, in accordance with FEMA floodproofing standards at 44 CFR 60.3(c)(3)(ii) or successor standard, up to at least two feet above base flood elevation. All Critical Actions, as defined at 24 CFR 55.2(b)(3), within the 500-year (or 0.2 percent annual chance) floodplain must be elevated or floodproofed (in accordance with FEMA floodproofing standards at 44 CFR 60.3(c)(2)- (3) or successor standard) to the higher of the 500-year floodplain elevation or three feet above the 100-year floodplain elevation. If the 500-year floodplain is unavailable, and the Critical Action is in the 100-year floodplain, then the structure must be elevated or floodproofed (in accordance with FEMA floodproofing standards at 44 CFR 60.3(c)(2)–(3) or successor standard) at least three feet above the 100-year floodplain elevation. Critical Actions are defined as "any activity for which even a slight chance of flooding would be too great, because such flooding might result in loss of life, injury to persons or damage to property." For example, Critical Actions include hospitals, nursing homes, emergency shelters, police stations, fire stations, and principal utility lines. In addition to other requirements in this section, grantees must comply with applicable state, local, and tribal codes and standards for floodplain management, including elevation, setbacks, and cumulative substantial damage requirements. Grantees using CDBG-DR funds as the nonFederal match in a FEMA-funded project may apply the alternative requirement for the elevation of structures described in section III.F.6. Structures that are elevated must meet federal accessibility standards.



Broadband infrastructure in housing. Any substantial rehabilitation, as defined by 24 CFR 5.100, reconstruction, or new construction of a building with more than four rental units must include installation of broadband infrastructure, except where the grantee documents that: (i) the location of the new construction or substantial rehabilitation makes installation of broadband infrastructure infeasible; (ii) the cost of installing broadband infrastructure would result in a fundamental alteration in the nature of its program or activity, or in an undue financial burden; or (iii) the structure of the housing to be substantially rehabilitated makes installation of broadband infrastructure infeasible.

Applicable affordability periods for new construction of affordable rental housing.

To meet the low- and moderate income housing national objective, rental housing

assisted with CDBG-DR funds must be rented to low- and moderate-income (LMI) households at affordable rents, and a grantee must define "affordable rents" in its action plan. Because the waiver and alternative requirement in II.B.1. authorizes the use of grant funds for new housing construction, HUD is imposing the following alternative requirement to modify the low- and moderate-income housing national objective criteria in 24 CFR 570.208(a)(3) and 570.483(b)(3) for activities involving the new construction of affordable rental housing of five or more units. For activities that will construct five or more units, in addition to other applicable criteria in 24 CFR 570.208(a)(3) and 570.483(b)(3), in its action plan, a grantee must define the affordability standards, including "affordable rents," the enforcement mechanisms, and applicable timeframes, that will apply to the new construction of affordable rental housing, i.e., when the activity will result in construction of five or more units, the affordability requirements described in the action plan apply to the units that will be occupied by LMI households. The minimum timeframes and other related requirements acceptable for compliance with this alternative requirement are the HOME Investment Partnerships Program (HOME) requirements at 24 CFR 92.252(e), including the table listing the affordability periods at the end of 24 CFR 92.252(e). Therefore, the grantee must adopt and implement enforceable affordability standards that comply with or exceed requirements at 24 CFR 92.252(e)(1) for the new construction of affordable rental housing in structures containing five or more units.

Affordability period for new construction of homes built for LMI households. In addition to alternative requirements in II.B.1., the following alternative requirement applies to activities to construct new single-family units for homeownership that will meet the LMI housing national objective criteria. Grantees must establish affordability restrictions on all newly constructed single-family housing (for purposes of the Consolidated Notice, single family housing is defined as four units or less), that, upon completion, will be purchased and occupied by LMI homeowners. The minimum affordability period acceptable for compliance are the HOME requirements at 24 CFR 92.254(a)(4). If a grantee applies other standards, the periods of affordability applied by a grantee must meet or exceed the applicable HOME requirements in 24 CFR 92.254(a)(4) and the table of affordability periods directly following that provision. Grantees shall establish resale or recapture requirements for housing funded pursuant to this paragraph and shall describe those requirements in the action plan or substantial



amendment in which the activity is proposed. The resale or recapture requirements must clearly describe the terms of resale or recapture and the specific circumstances under which resale or recapture will be used. Affordability restrictions must be enforceable and imposed by recorded deed restrictions, covenants, or other similar mechanisms. The affordability restrictions, including the affordability period requirements in this paragraph do not apply to housing units newly constructed or reconstructed for an owner-occupant to replace the owner-occupant's home that was damaged by the disaster.

Homeownership assistance waiver and alternative requirement. 42 U.S.C. 5305(a)(24) is waived and replaced with the following alternative requirement: "Provision of direct assistance to facilitate and expand homeownership among persons at or below 120 percent of area median income (except that such assistance shall not be considered a public service for purposes of 42 U.S.C. 5305(a)(8)) by using such assistance to— (A) subsidize interest rates and mortgage principal amounts for homebuyers with incomes at or below 120 percent of area median income; (B) finance the acquisition of housing by homebuyers with incomes at or below 120 percent of area median income that is occupied by the homebuyers; (C) acquire guarantees for mortgage financing obtained by homebuyers with incomes at or below 120 percent of area median income from private lenders, meaning that if a private lender selected by the homebuyer offers a guarantee of the mortgage financing, the grantee may purchase the guarantee to ensure repayment in case of default by the homebuyer. This subparagraph allows the purchase of mortgage insurance by the household but not the direct issuance of mortgage insurance by the grantee; (D) provide up to 100 percent of any down payment required from homebuyers with incomes at or below 120 percent of area median income; or (E) pay reasonable closing costs (normally associated with the purchase of a home) incurred by homebuyers with incomes at or below 120 percent of area median income." While homeownership assistance, as described above, may be provided to households with incomes at or below 120 percent of the area median income, HUD will only consider those funds used for households with incomes at or below 80 percent of the area median income to qualify as meeting the LMI person benefit national objective.

Limitation on emergency grant payments—interim mortgage assistance. 42 U.S.C. 5305(a)(8), 24 CFR 570.201(e), 24 CFR 570.207(b)(4), and 24 CFR 1003.207(b)(4) are modified to extend interim mortgage assistance (IMA) to qualified individuals from three months to up to twenty months. IMA must be used in conjunction with a buyout program, or the rehabilitation or reconstruction of single-family housing, during which mortgage payments may be due but the home is not habitable. A grantee using this alternative requirement must document, in its policies and procedures, how it will determine that the amount of assistance to be provided is necessary and reasonable.

Buyout activities. CDBG–DR grantees may carry out property acquisition for a variety of purposes, but buyouts are a type of acquisition for the specific purpose of reducing the risk of property damage. HUD has determined that creating a new activity and alternative requirement for buyouts is necessary for consistency with the application of other Federal resources commonly used for this type of activity. Therefore, HUD is waiving 42 U.S.C. 5305(a) and establishing an alternative requirement only to the extent



necessary to create a new eligible activity for buyouts. The term "buyouts" means the acquisition of properties located in a floodway, floodplain, or other Disaster Risk Reduction Area that is intended to reduce risk from future hazards. Grantees can designate a Disaster Risk Reduction Area, as defined below. Grantees carrying out buyout activities must establish an open space management plan or equivalent, if one has not already been established, before implementation. The plan must establish full transparency about the planned use of acquired properties postbuyout, or the process by which the planned use will be determined and enforced. Buyout activities are subject to all requirements that apply to acquisition activities generally including but not limited to, the Uniform Relocation Assistance and Real Property Acquisition Policies Act of 1970 (URA) (42 U.S.C. 4601, et seg.) and its implementing regulations at 49 CFR part 24, subpart B, unless waived or modified by alternative requirements. Only acquisitions that meet the definition of a "buyout" are subject to the post-acquisition land use restrictions imposed by the alternative requirement (II.B.7.a. below). The key factor in determining whether the acquisition is a buyout is whether the intent of the purchase is to reduce risk of property damage from future flooding or other hazards in a floodway, floodplain, or a Disaster Risk Reduction Area. A grantee that will buyout properties in a Disaster Risk Reduction Area must establish criteria in its policies and procedures to designate an area as a Disaster Risk Reduction Area for the buyout, pursuant to the following requirements: (1) the area has been impacted by the hazard that has been caused or exacerbated by the disaster for which the grantee received its CDBG-DR allocation; (2) the hazard identified must be a predictable environmental threat to the safety and wellbeing of program beneficiaries, including members of protected classes, vulnerable populations, and underserved communities, as evidenced by the best available data (e.g., FEMA Repetitive Loss Data, EPA's Environmental Justice Screening and Mapping Tool, HHS's climate change related guidance and data, etc.) and science (such as engineering and structural solutions propounded by FEMA, USACE, other federal agencies, etc.); and (3) the area must be clearly delineated so that HUD and the public may easily determine which properties are located within the designated area. Grantees may only redevelop an acquired property if the property is not acquired through a buyout program (i.e., the purpose of acquisition was something other than risk reduction). When acquisitions are not acquired through a buyout program, the purchase price must be consistent with 2 CFR part 200, subpart E—Cost Principles("cost principles") and the pre-disaster fair market value may not be used. II.B.7.a. Buyout requirements: (i) Property to be acquired or accepted must be located within a floodway, floodplain, or Disaster Risk Reduction Area. (ii) Any property acquired or accepted must be dedicated and maintained in perpetuity for a use that is compatible with open space, recreational, floodplain and wetlands management practices, or other disaster-risk reduction practices. (iii) No new structure will be erected on property acquired or accepted under the buyout program other than: (a) a public facility that is open on all sides and functionally related to a designated open space (e.g., a park, campground, or outdoor recreation area); (b) a restroom; or (c) a flood control structure, provided that: (1) the structure does not reduce valley storage, increase erosive velocities, or increase flood heights on the opposite bank, upstream, or downstream; and (2) the local floodplain



manager approves the structure, in writing, before commencement of construction of the structure. (iv) After the purchase of a buyout property with CDBG-DR funds, the owner of the buyout property (including subsequent owners) is prohibited from making any applications to any Federal entity in perpetuity for additional disaster assistance for any purpose related to the property acquired through the CDBG-DR funded buyout, unless the assistance is for an allowed use as described in paragraph (ii) above. The entity acquiring the property may lease or sell it to adjacent property owners or other parties for compatible uses that comply with buyout requirements in return for a maintenance agreement. (v) A deed restriction or covenant running with the property must require that the buyout property be dedicated and maintained for compatible uses that comply with buyout requirements in perpetuity. (vi) Grantees must choose from one of two valuation methods (pre-disaster value or post-disaster value) for a buyout program (or a single buyout activity). The grantee must apply its valuation method for all buyouts carried out under the program. If the grantee determines the post-disaster value of a property is higher than the pre-disaster value, a grantee may provide exceptions to its established valuation method on a case-by case basis. The grantee must describe the process for such exceptions and how it will analyze the circumstances to permit an exception in its buyout policies and procedures. Each grantee must adopt policies and procedures on how it will demonstrate that the amount of assistance for a buyout is necessary and reasonable. (vii) All buyout activities must be classified using the "buyout" activity type in the Disaster Recovery and Grant Reporting (DRGR) system. (viii) Any state grantee implementing a buyout program or activity must consult with local or tribal governments within the areas in which buyouts will occur.

Safe housing incentives in disaster affected communities. The limitation on eligible activities in section 42 U.S.C. 5305(a) is waived and HUD is establishing the following alternative requirement to establish safe housing incentives as an eligible activity. A safe housing incentive is any incentive provided to encourage households to relocate to suitable housing in a lower risk area or in an area promoted by the community's comprehensive recovery plan. Displaced persons must receive any relocation assistance to which they are entitled under other legal authorities, such as the URA, section 104(d) of the HCDA, or those described in the Consolidated Notice. The grantee may offer safe housing incentives in addition to the relocation assistance that is legally required. Grantees must maintain documentation, at least at a programmatic level, describing how the grantee determined the amount of assistance for the incentive was necessary and reasonable, how the incentive meets a national objective, and that the incentives are in accordance with the grantee's approved action plan and published program design(s). A grantee may require the safe housing incentive to be used for a particular purpose by the household receiving the assistance. However, this waiver does not permit a compensation program meaning that funds may not be provided to a beneficiary to compensate the beneficiary for an estimated or actual amount of loss from the declared disaster. Grantees are prohibited from offering housing incentives to a homeowner as an incentive to induce the homeowner to sell a second home, consistent with the prohibition and definition of second home in section II.B.12.



National objectives for buyouts and safe housing incentives. Activities that assist LMI persons and meet the criteria for the national objectives described below, including in II.B.10., will be considered to benefit LMI persons unless there is substantial evidence to the contrary and will count towards the calculation of a grantee's overall LMI benefit requirement as described in section III.F.2. The grantee shall appropriately ensure that activities that meet the criteria for any of the national objectives below do not benefit moderate-income persons to the exclusion of low-income persons. When undertaking buyout activities, to demonstrate that a buyout meets the low- and moderate-income housing (LMH) national objective, grantees must meet all requirements of the HCDA, and applicable regulatory criteria described below. 42 U.S.C. 5305(c)(3) provides that any assisted activity that involves the acquisition of property to provide housing shall be considered to benefit LMI persons only to the extent such housing will, upon completion, be occupied by such persons. In addition, 24 CFR 570.483(b)(3), 24 CFR 570.208(a)(3), and 24 CFR 1003.208(c) apply the LMH national objective to an eligible activity carried out for the purpose of providing or improving permanent residential structures that, upon completion, will be occupied by LMI households. A buyout program that merely pays homeowners to leave their existing homes does not guarantee that those homeowners will occupy a new residential structure. Therefore, acquisition-only buyout programs cannot satisfy the LMH national objective criteria. To meet a national objective that benefits a LMI person, buyout programs can be structured in one of the following ways: (1) The buyout activity combines the acquisition of properties with another direct benefit—LMI housing activity, such as down payment assistance—that results in occupancy and otherwise meets the applicable LMH national objective criteria; (2) The activity meets the low- and moderate-income area (LMA) benefit criteria and documents that the acquired properties will have a use that benefits all the residents in a particular area that is primarily residential, where at least 51 percent of the residents are LMI persons. Grantees covered by the "exception criteria" as described in section IV.C. of the Consolidated Notice may apply it to these activities. To satisfy LMA criteria, grantees must define the service area based on the end use of the buyout properties; or (3) The program meets the criteria for the low- and moderate-income limited clientele (LMC) national objective by restricting buyout program eligibility to exclusively LMI persons and benefiting LMI sellers by acquiring their properties for more than current fair market value (in accordance with the valuation requirements in section II.B.7.a.(vi)).

For LMI Safe Housing Incentive (LMHI). The following alternative requirement establishes new LMI national objective criteria that apply to safe housing incentive (LMHI) activities that benefit LMI households. HUD has determined that providing CDBG–DR grantees with an additional method to demonstrate how safe housing incentive activities benefit LMI households will ensure that grantees and HUD can account for and assess the benefit that CDBG–DR assistance for these activities has on LMI households. The LMHI national objective may be used when a grantee uses CDBG–DR funds to carry out a safe housing incentive activity that benefits one or more LMI persons. To meet the LMHI national objective, the incentive must be (a.) tied to the voluntary acquisition of housing (including buyouts) owned by a qualifying LMI household and made to induce a move outside of the affected floodplain or disaster risk



reduction area to a lower-risk area or structure; or (b.) for the purpose of providing or improving residential structures that, upon completion, will be occupied by a qualifying LMI household and will be in a lower risk area.

Alternative requirement for housing rehabilitation—assistance for second homes. HUD is instituting an alternative requirement to the rehabilitation provisions at 42 U.S.C. 5305(a)(4) as follows: properties that served as second homes at the time of the disaster, or following the disaster, are not eligible for rehabilitation assistance or safe housing incentives. This prohibition does not apply to acquisitions that meet the definition of a buyout. A second home is defined for purposes of the Consolidated Notice as a home that is not the primary residence of the owner, a tenant, or any occupant at the time of the disaster or at the time of application for CDBG–DR assistance. Grantees can verify a primary residence using a variety of documentation including, but not limited to, voter registration cards, tax returns, homestead exemptions, driver's licenses, and rental agreements. Acquisition of second homes at post-disaster fair market value is not prohibited.

Infrastructure (Public Facilities, Public Improvements), Match, and Elevation of Nonresidential Structures HUD is adopting an alternative requirement to require grantees to adhere to the applicable construction standards and requirements in II.C.1., II.C.2. and II.C.4., which apply only to those eligible activities described in those paragraphs.

Infrastructure planning and design. All newly constructed infrastructure that is assisted with CDBG-DR funds must be designed and constructed to withstand extreme weather events and the impacts of climate change. To satisfy this requirement, the grantee must identify and implement resilience performance metrics as described in section II.A.2. For purposes of this requirement, an infrastructure activity includes any activity or group of activities (including acquisition or site or other improvements). whether carried out on public or private land, that assists the development of the physical assets that are designed to provide or support services to the general public in the following sectors: Surface transportation, including roadways, bridges, railroads, and transit; aviation; ports, including navigational channels; water resources projects; energy production and generation, including from renewable, nuclear, and hydro sources; electricity transmission; broadband; pipelines; stormwater and sewer infrastructure; drinking water infrastructure; schools, hospitals, and housing shelters; and other sectors as may be determined by the Federal Permitting Improvement Steering Council. For purposes of this requirement, an activity that falls within this definition is an infrastructure activity regardless of whether it is carried out under sections 105(a)(2), 105(a)(4), 105(a)(14), another section of the HCDA, or a waiver or alternative requirement established by HUD. Action plan requirements related to infrastructure activities are found in section III.C.1.e. of the Consolidated Notice.

Elevation of nonresidential structure. Nonresidential structures, including infrastructure, assisted with CDBG–DR funds must be elevated to the standards described in this paragraph or floodproofed, in accordance with FEMA floodproofing standards at 44 CFR 60.3(c)(3)(ii) or successor standard, up to at least two feet above the 100-year (or one percent annual chance) floodplain. All Critical Actions, as defined at



24 CFR 55.2(b)(3), within the 500-year (or 0.2 percent annual chance) floodplain must be elevated or floodproofed (in accordance with FEMA floodproofing standards at 44 CFR 60.3(c)(2)– (3) or successor standard) to the higher of the 500-year floodplain elevation or three feet above the 100-year floodplain elevation. If the 500-year floodplain or elevation is unavailable, and the Critical Action is in the 100-year floodplain, then the structure must be elevated or floodproofed at least three feet above the 100-year floodplain elevation. Activities subject to elevation requirements must comply with applicable federal accessibility mandates. In addition to the other requirements in this section, the grantee must comply with applicable state, local, and tribal codes and standards for floodplain management, including elevation, setbacks, and cumulative substantial damage requirements. Grantees using CDBG–DR funds as the nonFederal match in a FEMA-funded project may apply the alternative requirement for the elevation of structures described in section IV.D.5.

CDBG-DR funds as match. As provided by the HCDA, grant funds may be used to satisfy a match requirement, share, or contribution for any other Federal program when used to carry out an eligible CDBG-DR activity. This includes programs or activities administered by the FEMA or the U.S. Army Corps of Engineers (USACE). By law, (codified in the HCDA as a note to section 105(a)) only \$250,000 or less of CDBG-DR funds may be used for the non-Federal costshare of any project funded by USACE. Appropriations acts prohibit the use of CDBG-DR funds for any activity reimbursable by, or for which funds are also made available by FEMA or USACE. In response to a disaster, FEMA may implement, and grantees may elect to follow, alternative procedures for FEMA's Public Assistance Program, as authorized pursuant to section 428 of the Robert T. Stafford Disaster Relief and Emergency Assistance Act ("Stafford Act"). Like other projects, grantees may use CDBG-DR funds as a matching requirement, share, or contribution for section 428 Public Assistance Projects. For all match activities, grantees must document that CDBG-DR funds have been used for the actual costs incurred for the assisted project and for costs that are eligible, meet a national objective, and meet other applicable CDBG requirements.

Requirements for flood control structures. Grantees that use CDBG–DR funds to assist flood control structures (i.e., dams and levees) are prohibited from using CDBG–DR funds to enlarge a dam or levee beyond the original footprint of the structure that existed before the disaster event, without obtaining pre-approval from HUD and any Federal agencies that HUD determines are necessary based on their involvement or potential involvement with the levee or dam. Grantees that use CDBG–DR funds for levees and dams are required to: (1) register and maintain entries regarding such structures with the USACE National Levee Database or National Inventory of Dams; (2) ensure that the structure is admitted in the USACE PL 84–99 Program (Levee Rehabilitation and Inspection Program); (3) ensure the structure is accredited under the FEMA National Flood Insurance Program; (4) enter the exact location of the structure and the area served and protected by the structure into the DRGR system; and (5) maintain file documentation demonstrating that the grantee has conducted a risk assessment before funding the flood control structure and documentation that the investment includes risk reduction measures.

Economic Revitalization and Section 3 Requirements on Economic Opportunities



CDBG-DR funds can be used for CDBG-DR eligible activities related to economic revitalization. The attraction, retention, and return of businesses and jobs to a disaster impacted area is critical to long-term recovery. Accordingly, for CDBG-DR purposes, economic revitalization may include any CDBG-DR eligible activity that demonstrably restores and improves the local economy through job creation and retention or by expanding access to goods and services. The most common CDBG-DR eligible activities to support economic revitalization are outlined in 24 CFR 570.203 and 570.204 and sections 105(a)(14), (15), and (17) of the HCDA. Based on the U.S. Change Research Program's Fourth National Climate Assessment, climate-related natural hazards, extreme events, and natural disasters disproportionately affect LMI individuals who belong to underserved communities because they are less able to prepare for, respond to, and recover from the impacts of extreme events and natural hazards, or are members of communities that have experienced significant disinvestment and historic discrimination. Therefore, HUD is imposing the following alternative requirement: When funding activities under section 105(a) of the HCDA that support economic revitalization, grantees must prioritize those underserved communities that have been impacted by the disaster and that were economically distressed before the disaster, as described further below in II.D.1.

The term "underserved communities" refers to populations sharing a particular characteristic, as well as geographic communities, that have been systematically denied a full opportunity to participate in aspects of economic, social, and civic life. Underserved communities that were economically distressed before the disaster include, but are not limited to, those areas that were designated as a Promise Zone, Opportunity Zone, a Neighborhood Revitalization Strategy Area, a tribal area, or those areas that meet at least one of the distress criteria established for the designation of an investment area of Community Development Financial Institution at 12 CFR 1805.201(b)(3)(ii)(D). Grantees undertaking an economic revitalization activity must maintain supporting documentation to demonstrate how the grantee has prioritized underserved communities for purposes of its activities that support economic revitalization, as described below in II.D.1.

Prioritizing economic revitalization assistance—alternative requirement. When funding activities outlined in 24 CFR 570.203 and 570.204 and sections 105(a)(14), (15), and (17) of the HCDA, HUD is instituting an alternative requirement in addition to the other requirements in these provisions to require grantees to prioritize assistance to disaster-impacted businesses that serve underserved communities and spur economic opportunity for underserved communities that were economically distressed before the disaster.

National objective documentation for activities that support economic revitalization. 24 CFR 570.208(a)(4)(i)&(ii), 24 CFR 570.483(b)(4)(i)&(ii), 24 CFR 570.506(b)(5)&(6), and 24 CFR 1003.208(d) are waived to allow the grantees under the Consolidated Notice to identify the LMI jobs benefit by documenting, for each person employed, the name of the business, type of job, and the annual wages or salary of the job. HUD will consider the person income qualified if the annual wages or salary of the job is at or under the HUD-established income limit for a one-person family. This method replaces the standard CDBG requirement—in which grantees must review the annual wages or salary of a job in comparison to the person's total household income and size



(i.e., the number of persons). Thus, this method streamlines the documentation process by allowing the collection of wage data for each position created or retained from the assisted businesses, rather than from each individual household.

Public benefit for activities that support economic revitalization. When applicable, the public benefit provisions set standards for individual economic development activities (such as a single loan to a business) and for the aggregate of all economic development activities. Economic development activities support economic revitalization. Currently, public benefit standards limit the amount of CDBG assistance per job retained or created, or the amount of CDBG assistance per LMI person to whom goods or services are provided by the activity. These dollar thresholds can impede recovery by limiting the amount of assistance the grantee may provide to a critical activity. HUD waives the public benefit standards at 42 U.S.C. 5305(e)(3), 24 CFR 570.482(f)(1), (2), (3), (4)(i), (5), and (6), and 570.209(b)(1), (2), (3)(i), (4), and 24 CFR 1003.302(c) for all economic development activities. Paragraph (g) of 24 CFR 570.482 and paragraph (c) and (d) under 570.209 are also waived to the extent these provisions are related to public benefit. However, grantees that choose to take advantage of this waiver in lieu of complying with public benefit standards under the existing regulatory requirements shall be subject to the following condition: grantees shall collect and maintain documentation in the project file on the creation and retention of total jobs: the number of jobs within appropriate salary ranges, as determined by the grantee; the average amount of assistance provided per job, by activity or program; and the types of jobs. Additionally, grantees shall report the total number of jobs created and retained and the applicable national objective in the DRGR system.

Clarifying note on Section 3 worker eligibility and documentation requirements. Section 3 of the Housing and Urban Development Act of 1968 (12 U.S.C. 1701u) (section 3) applies to CDBG–DR activities that are section 3 projects, as defined at 24 CFR 75.3(a)(2). The purpose of section 3 is to ensure that economic opportunities, most importantly employment, generated by certain HUD financial assistance shall be directed to low- and very low-income persons, particularly those who are recipients of government assistance for housing or residents of the community in which the Federal assistance is spent. CDBG–DR grantees are directed to HUD's guidance published in CPD Notice 2021–09, "Section 3 of the Housing and Urban Development Act of 1968, as amended by the Housing and Community Development Act of 1992, final rule requirements for CDBG, CDBG–CV, CDBG–DR, CDBG-Mitigation (CDBG–MIT), NSP, section 108, and RHP projects," as amended (https://www.hud.gov/sites/dfiles/OCHCO/documents/2021-09cpdn.pdf). All direct recipients of CDBG–DR funding must report section 3 information through the DRGR system.

Waiver and modification of the job relocation clause to permit assistance to help a business return. CDBG requirements prevent program participants from providing assistance to a business to relocate from one labor market area to another if the relocation is likely to result in a significant loss of jobs in the labor market from which the business moved. This prohibition can be a critical barrier to reestablishing and rebuilding a displaced employment base after a major disaster. Therefore, 42 U.S.C. 5305(h), 24 CFR 570.210, 24 CFR 570.482(h), and 24 CFR 1003.209, are waived to allow a grantee to provide assistance to any business that was operating in the disaster-declared labor



market area before the incident date of the applicable disaster and has since moved, in whole or in part, from the affected area to another state or to another labor market area within the same state to continue business.

Underwriting. Notwithstanding section 105(e)(1) of the HCDA, no CDBG–DR funds may be provided to a for-profit entity for an economic development project under section 105(a)(17) of the HCDA unless such project has been evaluated and selected in accordance with guidelines developed by HUD pursuant to section 105(e)(2) of the HCDA for evaluating and selecting economic development projects. Grantees and their subrecipients are required to comply with the underwriting guidelines in Appendix A to 24 CFR part 570 if they are using grant funds to provide assistance to a for-profit entity for an economic development project under section 105(a)(17) of the HCDA. The underwriting guidelines are found at Appendix A of 24 CFR part 570.

HUD is waiving the requirements at 24 CFR 570.483(b)(5) and (c)(3), which limit the circumstances under which the planning activity can meet an LMI or slum-and-blight national objective. Instead, as an alternative requirement, 24 CFR 570.208(d)(4) applies to states when funding disaster recovery-assisted, planning-only grants, or when directly administering planning activities that guide disaster recovery. In addition, 42 U.S.C. 5305(a)(12) is waived to the extent necessary so the types of planning activities that states may fund or undertake are expanded to be consistent with those of CDBG entitlement grantees identified at 24 CFR 570.205.

Waiver of Section 414 of the Stafford Act. Section 414 of the Stafford Act (42 U.S.C. 5181) provides that, "Notwithstanding any other provision of law, no person otherwise eligible for any kind of replacement housing payment under the Uniform Relocation Assistance and Real Property Acquisition Policies Act of 1970 (Pub. L. 91–646) [42] U.S.C. 4601 et seq.] ["URA"] shall be denied such eligibility as a result of his being unable, because of a major disaster as determined by the President, to meet the occupancy requirements set by [the URA]." Accordingly, homeowner occupants and tenants displaced from their homes as a result of the identified disasters and who would have otherwise been displaced as a direct result of any acquisition, rehabilitation, or demolition of real property for a federally funded program or project may become eligible for a replacement housing payment notwithstanding their inability to meet occupancy requirements prescribed in the URA. Section 414 of the Stafford Act and its implementing regulation at 49 CFR 24.403(d)(1) are waived to the extent that they would apply to real property acquisition, rehabilitation, or demolition of real property for a CDBG-DR-funded project commencing more than 1 year after the date of the latest applicable presidentially declared disaster undertaken by the grantees, or subrecipients, provided that the project was not planned, approved, or otherwise underway before the disaster. For purposes of this waiver, a CDBG-DR funded project shall be determined to have commenced on the earliest of: (1) the date of an approved Request for Release of Funds and certification; (2) the date of completion of the site-specific review when a program utilizes tiering; or (3) the date of sign-off by the approving official when a project converts to exempt under 24 CFR 58.34(a)(12). The waiver will simplify the administration of the disaster recovery process and reduce the administrative burden



associated with the implementation of Stafford Act Section 414 requirements for projects commencing more than 1 year after the date of the presidentially declared disaster, considering most of such persons displaced by the disaster will have returned to their dwellings or found another place of permanent residence. This waiver does not apply with respect to persons who meet the occupancy requirements to receive a replacement housing payment under the URA nor does it apply to persons displaced or relocated temporarily by other HUD-funded programs or projects. Such persons' eligibility for relocation assistance and payments under the URA is not impacted by this waiver.



5.3 Summary and Response of Public Comments

- 1. Please work with Kentucky Housing Corporation to provide availability for Project Based Section 8 vouchers for a least part of the rental housing that will be built. Unless we can keep the rents very low (much lower than the HOME standards), it will be difficult for the target population to afford to be renters. This is going to be a huge concern as projects without some rental assistance struggle in EKY.
- a. Thank you for taking the time to review the Commonwealth of Kentucky Draft 2022 Public Action Plan for Disaster Recovery and to comment. The Department for Local Government (DLG) aims to lead an equitable recovery from the storms of 2022 and understands that it will take working with multiple partners including the Kentucky Housing Corporation (KHC). DLG will continue these conversations with KHC as implementation begins to determine if it will be possible to utilize Project Based Section 8 vouchers with CDBG-DR assisted units.

2. No comment

I am concerned about the limited extent of the Unmet Needs Assessment community survey - only reaching 308 people out of the thousands directly impacted. I know the Foundation for Appalachian Kentucky also conducted listening sessions and has an accompanying report from which you may be able to glean additional information to supplement your knowledge and context, kristin@appalachianky.org can supply that report. I have also seen reports from the Cleveland Fed and Ohio River Valley institute whose data and findings should be considered as well. I would be encouraged to see DLG use and cite all the existing resources available to fully grasp the situation. https://ohiorivervalleyinstitute.org/housing-damage-2022-ky-flood/ and https://www.clevelandfed.org/publications/cd-reports/2023/20230927-resilience-and-recovery. This has been a problem for decades, but it is particularly problematic in this moment: Eastern Kentucky's low-income qualification is so low that many people who would be very much low income anywhere else in the country do not qualify for assistance in many programs. Using this outdated/unrealistic measure of wealth will actually result in many people having to spend their assets on issues that folks making just \$.50/hour less than them wouldn't have to - depleting the assets of the "middle" class of EKY to poverty levels. If the argument is that the cost of living in EKY is cheaper than other places, I encourage you to look at what has to be spent to access quality healthcare, transportation costs to access healthy foods and employment, and, now, housing costs in a place where there literally isn't enough housing. I do not see details on how Administrative funds are used. Do these administrative funds stay with the DLG, do they support local governments in hiring new staff and/or consultants to handle applications, do they support local nonprofits in administering their awards, etc? I am also very concerned about the onus on local municipal governments to apply for and manage funds. They are all overworked and overwhelmed and, frankly, do not have the expertise or systems to do what is expected of them efficiently. I am concerned that better-resourced governments such as Pike County will be able to better and more quickly obtain funding, which will diminish the funds available for higher needs and lower-resourced communities. What are the mechanisms to ensure each county/sector gets a proportionate amount of funding relative to how impacted it was? E.g. if Pike County has their systems together better than Breathitt, what prevents Pike from absorbing



all the funds while Breathitt attempts to pull together their grant writers and administrators? A note on Kentucky Emergency Management - KY-EM doesn't show up in our other community development spaces (likely due to very limited capacity). When we think about critical community facility spaces that can be used for response, recovery, and resiliency, spaces like churches and farmers market pavilions come up - but often non-profit community development efforts are the ones moving those forward, not local government. How will KY-EM's mitigation measures be incentivized or held accountable to incorporating ongoing community development efforts and not operate in a silo? It's also worth noting that KY-EM was pretty unprepared for dealing with communications in the EKY mountains where cell service is limited (at least in how they engaged with our team who was responsible for public information distribution). Are there incentives for KY-EM to review lessons learned and adopt and distribute better practices for engaging in response in terrain that is challenging to their default systems and in better collaboration with the other entities that are engaged in disaster response, recovery, and prevention?

- Thank you for taking the time to review the Commonwealth of Kentucky's Draft 2022 a. Public Action Plan for Disaster Recovery and to comment. Early in the disaster recovery process DLG set up a registration system through its website to allow citizens to sign up for disaster recovery updates as they became available. The unmet needs survey was sent out several times to these registered individuals as well as the County Judges & Mayors of the affected areas. The survey was also placed on the website for a significant period of time as well as being advertised on all of DLG's social network channels. The 2022 survey was modeled on the survey we did for 2021 Action Plan. DLG tried to contact The Foundation for Appalachian Kentucky during our initial data gathering phase. DLG used the best data available to them to compile the unmet needs section of the action plan. DLG will assist local governments administer the CDBG-DR funds they apply for to assist their communities. DLG also allocates program delivery administration dollars to help them hire a certified CDBG-DR program administrative entity. DLG will also work with the affected communities that have lesser capacity to make sure they are fully utilizing CDBG-DR funding to help their communities recover. DLG will collaborate with KY-EM during recovery. HUD encourages grantees to utilize hazard mitigation plans as they develop programs for recovery to make sure they understand the mitigation as well as recovery needs of the affected areas. Mitigation projects are eligible for CDBG-DR funding with certain parameters.
- 4. My largest concern with the current action plan is that it uses an approach where UGLGs have to apply to DLG for funds for all of the housing programs. This will make the process unnecessarily inefficient. The UGLGs are not prepared to take on this immense burden under their current capacity, and even with additional capacity added, this system would still be woefully inefficient compared to alternatives. We have an incredible network of non-profit housing partners in Eastern Kentucky. This network has already done over a year's worth of legwork in identifying and assessing hundreds of households that need flood-related assistance. We have an existing system in place in Kentucky where KHC already administrates housing dollars. It would be an injustice to the flood survivors of Eastern Kentucky NOT to use this system. They have already waited long enough for assistance why delay the help YEARS longer by forcing local governments to reinvent the wheel? If the action plan is published as is, flood survivors will spend YEARS longer than necessary living in substandard housing, exposed to mold, and in unsafe conditions. People will have lifelong adverse health effects due to this, and some will likely perish. We KNOW how to get them help more quickly and effectively.



Please take the time to edit the action plan to allow for a more effective regional approach, with an organization like KHC administering the housing funds. To further illustrate this point, we have seen that the system of having UGLGs apply directly for housing programs has NOT proven to be effective in the 2021 allocation in Breathitt County. None of this funding for housing is even close to hitting the ground in Breathitt County, and the applications have been out now for over a year. Albert Einstein said that the definition of insanity is doing the same thing over and over again and expecting different results. Why repeat this system if we know it will make recovery exponentially slower for so many who need housing now? Other concerns I have regard the single-family new construction program specifically. HUD guidelines state that 70% of all CDBG-DR funds must benefit LMI households. I understand that this ratio will not apply to every program, but it seems unnecessary to limit the single-family new construction program to 100% LMI households, as the plan is currently written. This will exclude MANY households that need assistance, especially if we don't use the state-wide AMI definitions. The state has also said that they are envisioning the "high-ground communities" to be mixed income. If the plan is to largely use CDBG-DR funds to build these communities, then this is a contradiction. This leads me to my last point, which is the vague language surrounding the prioritization of singlefamily new construction AND infrastructure funds for the "high-ground" sites. First of all, if "highground" sites are defined as those identified by the state, this will completely exclude Breathitt County, one of the counties hardest hit by the floods. Second, this will exclude many other places on which it would be possible and advantageous to build new homes for flood survivors, such as the higher ground land by the airport in Perry County, which is NOT designated by the state as a "high-ground site". My suggestion would be to adjust the language in one of two ways: 1) Define high ground as any site that is out of the floodplain, or 2) Remove the language stating that funds will have to go to high ground sites FIRST. Allow applications for other sites alongside the high ground sites.

Thank you for taking the time to review the Commonwealth of Kentucky Draft 2022 Public Action Plan for Disaster Recovery and to comment. The Department for Local Government (DLG) aims to lead an equitable recovery from the storms of 2022 and understands that it will take working with multiple partners including the Kentucky Housing Corporation (KHC). The owner-occupied rehabilitation and reconstruction allow for "Subrecipients such as non-profit organizations, other state agencies, or non-federally recognized tribes, may apply for funding, but DLG will act as Responsible Entity." HUD requires funds to be used for costs related to unmet needs in the Most Impacted and Distressed (MID) areas resulting from qualifying disasters. Kentucky is required to spend at least 80% of all CDBG-DR funds, or \$238,395,200, to benefit the HUD-identified MID areas. HUD provided Kentucky with a list of several HUD-identified MID areas in the Allocation Announcement Notice and Breathitt County has been identified as a MID along with several other counties. DLG anticipates that the majority of the funding will be utilized to develop single family housing on "high ground" sites and carry out these activities directly. Please note: if funding is still available, DLG will open applications to other eligible applicants. High ground sites include the announced high-ground sites with the possibility of additional high ground sites to be included. DLG is committed to providing safe and affordable homes for low to moderate households in the commonwealth. For that reason, DLG will provide homes built in the single-family new construction program "to LMI disaster-impacted households for the first 4 months of the program, after which all eligible LMI homebuyers will be prioritized."



- I am glad to see so many resources put toward housing. I would like to see more in 5. economic revitalization. Most of the affected communities are already disadvantaged economically and a large amount of technical assistance is needed. I would love to see local non-state TA providers (like Mountain Association, FAKY, and Vision Granted, for example) receive funding to assist county administrators. I believe that having community members with expertise, who are rooted in the community, being paid to provide the TA would result in an excellent product and be an investment in the affected areas. Yes, I think it is outrageous that the Wayland zip code does not qualify as a MID, especially when the MID has been expanded to include all of Pike. Floyd County has a greater percentage LMI population and was affected more heavily than Pike in just about every metric provided on this report, including occupancy, property damage, and SBA loans, with most of the damage being on Left & Right Beaver Creek. I appreciate the efforts for citizen participation and the highlighting of principles on p. 111. I participated in many of the 2022/2023 DLG Zoom calls referenced. Moving forward, I am hoping for further engagement to be done by county officials on a grassroots level. I am hopeful that DLG will hold the counties accountable to actively engage and listen to their community members in the rebuilding process. I would also like to see publicly-available, county-wide disaster preparation plans that are clear, actionable, and revisited yearly. I hope those plans prioritize local resilience hubs and partnerships with local non-profits. I also appreciate that the report names sustainability and efficiency as principles for building back. I believe that investing in these priorities through home construction strategies, EVEN when it costs more than the home re-sale value, will pay off for the affected families and all Eastern Kentuckians in the long run. These rebuilt communities are the perfect place to introduce community-based solar, which is currently illegal in Kentucky. That is wrong and should be corrected, as it would be a great benefit to the new home communities and the residents. I appreciate the funding for counselors and legal aid. These are incredibly important and the more money spent here, the better off the survivors and the providers will be. As someone who has been deeply involved in a case management program, I can say that there are never enough case managers to go around. The \$200k maximum award per household is quite generous, given the home values here in Eastern Kentucky. I am proud of my state for offering this benefit. I am glad that green building and broadband are covered in this section--these are both very important to me as a Kentucky resident. I fear that the exceptions in the broadband clause may be taken advantage of, although funding from DLG could make those infeasible installations feasible. I also think it's worth noting that I didn't see anything in the plan (I may have missed it) about the buy-out process or the land that must be demo-ed and reclaimed. Having that land cleared and then well-purposed, hopefully in a way that serves the community as green space, is another issue that is very important to me. Thank you to all who put this plan together. There is a lot of good work here, and I'm grateful for your efforts.
- a. Thank you for taking the time to review the Commonwealth of Kentucky Draft 2022 Public Action Plan for Disaster Recovery and to comment. The Department for Local Government (DLG) aims to lead a sustainable recovery from the storms of 2022. DLG also plans to continue seeking public comments throughout the disaster recovery process. DLG is required by HUD to seek public comment on any substantial amendments to the Action Plan. Unfortunately, HUD determined the HUD MID counties where 80% of the funding must be spent.
- 6. Yes, my home was surrounded by flood waters. It destroyed my underpinning, my heat pump. I am requesting a mitigation hearing for my home. I sit in the flood plane and the last



flood need only 8 inches of flooding my home. There has been too much land filling in in my area. I do not have the funds to raise my home. Please consider me for this. I'm sorry I can't read the sections you are referring to on the questionnaire. Thank you.

- a. Thank you for taking the time to review the Commonwealth of Kentucky Draft 2022 Public Action Plan for Disaster Recovery and to comment. Even though DLG does not administer mitigation hearings, the CDBG-DR Owner-Occupied Rehabilitation and Reconstruction program can assist raising a home that is in the floodplain. You are located in a Commonwealth designated Most Impacted and Distressed area and would qualify for funding. You should contact your local government in order to submit an application.
- My name is Key, K-E-Y, last name Douthitt, D-O-U-T-H-I-T-T, I'm with the Breathitt 7. County Long-term Recovery team. So I'll speak quickly. So I got a few things to talk about. The verbiage in the action plan says DLG anticipates that the majority of the funding will be utilized to develop single family housing on high ground sites. And carry out these activities directly. If funding is still available, DLG will open applications to other eligible applicants. Same verbiage is for the infrastructure money says that it should be preferentially go to high ground properties. Breathitt County is a mid, so theoretically we're supposed to be eligible for you know, between the five counties, 20% or so ish of the mid money. Yet we do not have a high ground project. So the way the verbiage currently reads is that Breathitt County will not receive any benefit from either new housing or infrastructure money based on the current action plan. The second comment is that in the 2021Action plan there was \$200,000 appropriated for reconstruction. So people, they could build houses on land that they already owned. Yet it's 50 million plus or \$50,000 plus \$50,000 forgivable loan for this action plan, which is not enough money to build a new home on somebody's property. [presenter] And that was under, what was the 50/50 debt split? [Key Douthitt] It was under the reconstruction fund. [presenter] Okay, thank you. [audience] Can I use the rest of his three minutes? [presenter]Yeah, you're okay. [Key Douthitt]I thought I heard a ding. I thought maybe it was on there. [presenter]I think I think that this up here. [Key Douthitt] Okay. I don't know if it's people coming in going out. So with 54 million appropriated to MIDs, that comes out to 200, I don't know when I wrote it down, 220 something I think was the number I came up with for new homes. If you, \$200,000 per home, that's 270 new homes just on what's promised for the high grounds. That's not enough money to even fund the high ground. So once again, my thought is that that will leave Breathitt County out of the mix.
- a. Thank you for taking the time to review the Commonwealth if Kentucky's Draft 2022 Public Action Plan for Disaster Recovery and to comment. Breathitt County is designated as a HUD MID and 80% of the CDBG-DR dollars must be spent in the 5 designated counties. High ground sites include the announced high-ground sites with the possibility of additional high ground sites to be included. In both the 2021 and the 2022 Action Plan the amount for Owner-Occupied Rehabilitation and Reconstruction program was a \$50,000 grant and a \$50,0000 loan. Since a few counties overlap between the two disasters DLG is trying to keep the programs consistent.
- 8. The Mayor spoke at the public hearing and also sent a letter with similar comments. These are her comments from the public hearing. DLG responded to the letter as well, but did not reproduce that response here: I'm Mayor Laura Thomas. I'm the Mayor in Jackson (Ky) And when I read the plan, and I can't say that I read every page of it because it was very lengthy. But my first initial response is I don't see Breathitt County in this. And we were as you can see by the numbers, one of the most impacted in both 2021 and 3022, the number of people and



homes that were affected. So, I want to know if if the interpretation is literal in the mega sites that the state is sponsoring, if that is what you're referring to as higher ground sites? Or do you just mean, we're all going to build out of the flood plain because we're smarter now and we've learned? And, you know, our side in Breathitt County that might only have 10 homes is out of the floodplain and thus on high ground. So that's my question is, what are you referring to? As high ground sites, and it, it seems very I don't know if unfair is educated enough to use, but it just seems very unfair that when you look at the MID counties, and then you look at the high, even the high ground projects are not even all the mid counties. So I'm very confused. I have to say the action plan was not at all what I was expecting. Not that I don't appreciate all that you guys are doing. I know you're overwhelmed and overworked, just like all of us in this room. So I don't know, you know what's changed. We appreciate your help and Breathitt County. I know you've tried to help us. You know, we just have problems that are different. And so, you know, there's not going to be a cookie cutter solution for all of the counties and cities represented here. And I just hope that this is not right and you know, it's gonna change. [presenter] You have a minute. [Mayor Thomas] Okay. My last minute is my last minute is I just I'm very also confused by how you and it helps a little that you say you can decide whether to include all of Pike County. But if you look at the number of individuals in Pike County, I mean, really, even you could look at Floyd. Not that I want you to add a bunch of people to the MID because it will continue to hurt our county. But I think That is also unfair that you would all of a sudden consider all of Pike County that would have access to these funds. And if I have 30 seconds left, I will say that I have, you know, I think everybody in here spoke to our congressional, our federal delegation and then they have looked me in the eye and said, we are setting aside, you know, we are saying this money is to help you all in Breathitt County. And I'm sure they've told all of you all the same thing. Thank you.

- a. Thank you for taking the time to review the Commonwealth if Kentucky's Draft 2022 Public Action Plan for Disaster Recovery and to comment. Breathitt County is designated as a HUD MID and 80% of the CDBG-DR dollar must be spent in the 5 designated counties. High ground sites include the announced high-ground sites with the possibility of additional high ground sites to be included. HUD gave DLG a choice to expand the HUD designated Pike Co. zip code of 41572 to include the entire county. Expanding the HUD MID to the County does not guarantee funding for all parts of Pike Co. Each applicant would need to meet the specific programmatic requirements as well as tie-back to the storm or mitigation benefits for their projects.
- 9. Okay. So my name is Millie Blight what I work with crisis and prevention (inaudible). Plus, I'm on a long term recovery and all that and I'm a two time survivor. So uh, yes. So you said, HUD went to Perry County. You said, they went to sky view and there did they come to Breathitt County? [presenter] Yes, they have been here. Yes. [Millie Blight] Where did they go? [audience]Actually, yeah, Secretary Fudge. I mean, the federal director was in Breathitt County and understands our situation. [Millie Blight] Okay, so then we're going with HUD. You said lower income. Am I being punished because that I do not fall in that lower income? [audience]Thank you, sister. [Millie Blight] I so, I was flooded, my daughter was flooded, my brother was flooded, and my two nieces were flooded. And we're not in that, we're not in the same little area, but we don't fall in that low income. My husband's last day of work before his retirement was that day of the flood. So he's been punished. Because we had to take our savings because we didn't qualify for anything else. We didn't qualify for FEMA, my family didn't, none of my family qualified for FEMA. So we're being punished because we do not fall in that



lower income and we work. So, I don't think that's right for the ones that have worked all their life, used our life savings to fix our home because we had to go back to work. I had to go back to work. So now I get no help. And they told me that if I didn't move, I would never get no help from FEMA. So where do I fall in this plan? Where does my family fall in this plan? Has anybody got an answer for that? [audience]No, they won't answer you today. This is like for us to tell them what you're telling them so we can review this plan and try to get the changes that you're talking about. [Millie Blight]But every place that I've went, it's for lower income. I've been punished. I feel like I'm being punished. Discriminated against.

- a. Thank you for taking the time to review the Commonwealth of Kentucky's Draft 2022 Public Action Plan for Disaster Recovery and to comment. Breathitt County is designated as a HUD MID and 80% of the CDBG-DR dollar must be spent in the 5 designated counties. HUD also mandates that 70% of the funding be spent on Low to Moderate Income households (LMI). The definition of LMI is 80% of the median income in the area. It is not a poverty program, and many people can qualify for assistance. However, the Owner-Occupied Rehabilitation and Reconstruction program also allows DLG to fund over income households affected by the disaster. I would urge you to have your community apply or contact DLG to see if a qualified non-profit organization can also be identified to operate the program.
- 10. I'm Pamela Sampson. I'm the co-chair of the Breathitt County Long Term Recovery team and that is kind of, I'll piggyback on Millie's comment, is when we're talking about distributing funds equitably, I think there's a barrier and some things that a lot of people don't understand when they come to our culture in our area and we have people in that aging population who has no concept of a mortgage. But yet they've worked their life away. They were, they were middle America that built this country, but because they retire. And have they worked all their life to retire, they are not going to fall within these zones of health. How is that equitable? How are they not part of a vulnerable population? Being in Eastern Kentucky and in a rural area is oftentimes, in and of itself, being a vulnerable population. So how are we truly being equitable and culturally competent to our area when we completely omit someone simply because they've worked their life away to invest in the American dream and then just be left to hold it all. Especially those that flooded two years back-to-back. In the first year I got \$154.13. Oh, that's all I can think of right now. Okay, take it Drew.
- a. Thank you for taking the time to review the Commonwealth of Kentucky Draft 2022 Public Action Plan for Disaster Recovery and to comment. Breathitt County is designated as a HUD MID and 80% of the CDBG-DR dollar must be spent in the 5 designated counties. HUD also mandates that 70% of the funding be spent on Low to Moderate Income households (LMI). The definition of LMI is 80% of the median income in the area. It is not a poverty program, and many people can qualify for assistance. However, the Owner-Occupied Rehabilitation and Reconstruction program also allows DLG to fund over income households affected by the disaster. The Rental Rehabilitation/Reconstruction program requires a mix of affordable and market rate units which depends on the number of units in the property. Therefore, this program allows for a mix of LM and non-LMI households to occupy the rehabilitated units. The primary focus of the housing recovery program is to provide relief for those affected by disasters while complying with all CDBG-DR requirements and addressing recognized impediments to fair housing choice as required under the Fair Housing Act. All housing activities should consider the following objectives: Provide high-quality, durable, resilient, mold-resistant, energy-efficient, decent, safe, and sanitary housing that meets Green Building Standards and mitigates the



impact from future disasters. Resilient measures may include elevating the first floor of habitable area, breakaway ground floor walls, reinforced roofs, storm shutters, and debris impact-resistant windows, as well as other measures. Rental units also will follow safe, decent, and sanitary requirements in the impacted areas identified in the HUD-approved Action Plan.

- Okay, I'm just going to kind of echo what the mayor had said and, uh, or it said after reviewing this, I mean, I, I was floored really. I mean as everybody knows, pretty much that Breathitt County got hit harder than, than any other counties, pretty much, or I think so, because what Perry County end up getting and Knott County end up giving, getting dumped in on top of us, we already got, but I'd like to really know what the, what you define higher ground land for housing is? That's one thing, and then another, should land out of the flood zone qualify as higher ground and be a potential for higher ground communities? You know, it's and I mean, my heart broke for our county for what we're dealing with. We're, we're kind of, seemed like to me, the way it's written, we're actually getting penalized, just because we don't have ground that we can just go out here and start working on how the flood plain. And build a community to you know, and, and I, and I'm not against anybody getting help I know, I know other people needs it, but Pike County being added on to get the whole county included in it which I have not been the Pike County and seen what damage they they've got. So maybe it's not fair for me to even comment on that, but you know, it's just kind of, it's just kind of heart wrenching to, to read this and maybe I'm, might be, excuse me, might be misunderstanding something here, but I mean this is this is devastating and I know people's going to start coming in more and and I ain't got a clue how to answer your question just just to be honest the way the way it's written up. You know that that's pretty much it. I'll just you know, I'll let somebody else speak, but I, I, I hope this is looked at and, and we, we are included in, in it. I know 2021, we got slammed. Then we ended up getting damage that other counties down here didn't. And then, you know, then 2022, the way it's been, and even while the flooding was flooding, we were getting another flood. I mean it's just, you know, it's just tough and, and I'll, and I'll guit at that.
- 12. Thank you for taking the time to review the Commonwealth of Kentucky Draft 2022 Public Action Plan for Disaster Recovery and to comment. Breathitt County is designated as a HUD MID and 80% of the CDBG-DR dollar must be spent in the 5 designated counties. HUD gave DLG a choice to expand the HUD designated Pike Co. zip code of 41572 to include the entire county. Expanding the HUD MID to the County does not guarantee funding for all parts of Pike Co. Each applicant would need to meet the specific programmatic requirements as well as tie-back to the storm or mitigation benefits for their projects. High ground sites include the announced high-ground sites with the possibility of additional high ground sites to be included.
- 13. My names Jeff Dobson and I'm the Knott County Judge Executive. Just kind of echoing on some the other folks have already touched on. First of all, I don't want to sound biased just to my county because we know several counties were, were hit very hard. Knott County, Perry County, Letcher County, and Breathitt County, I feel, was probably heavily impacted. And you know, when it comes time for the Commonwealth Housing and, you know, In Knott County, we had people come from other counties. We were there to give them a hand. Same as Breathitt County, Perry County, and Letcher County. Some of our folks ended up in their uh, Commonwealth housing areas to, to house our folks in a warm, dry place, just a secure place to stay. But we do feel that the it's, it's a major disadvantage to targeted hit counties that that Pike County being added as a whole, you know, and not just a targeted area because probably Brethitt or Floyd County, I feel was probably hit as hard as there is at Pike County. And we just



do feel like that first of all, is a major disadvantage to the four targeted areas. Second the CBDG-DR funds verbiage says that all the building funds will be utilized first for higher ground communities. There's funds left over that will be used for single and multi-use homes. This is a big disadvantage for our counties such as Knott, Perry, Breathitt, and Letcher as a cost to build from the higher ground communities will absorb the funding really fast. But some of the higher ground communities I think Judge Noble spoke, I don't think what we classify as a higher ground community, I don't think Breathitt County has really has a higher ground community such as, you know, we have Chestnut Ridge and Olive Branch, Skyview in Perry County. So what I mean that the excess funding, if there is any, will be available to folks that, the folks that are, living in an area that is out of the flood zone that choose to rebuild. Will that money be available to them or how long is it going to be? So I think that's going to be a disadvantage to, to our folks and not only in Knot County, but these other counties. So that's really all I want to touch on. But I just, I think wanting that money to just the higher grant communities is a disadvantage to a lot of folks that the higher ground community may not work for.

- a. Thank you for taking the time to review the Commonwealth of Kentucky Draft 2022 Public Action Plan for Disaster Recovery and to comment. Breathitt County is designated as a HUD MID and 80% of the CDBG-DR dollar must be spent in the 5 designated counties. HUD gave DLG a choice to expand the HUD designated Pike Co. zip code of 41572 to include the entire county. Expanding the HUD MID to the County does not guarantee funding for all parts of Pike Co. Each applicant would need to meet the specific programmatic requirements as well as tie-back to the storm or mitigation benefits for their projects. High ground sites include the announced high-ground sites with the possibility of additional high ground sites to be included. The high ground sites are prioritized for single-family and infrastructure only. The other programs like Owner-Occupied Housing Assistance, Owner-Occupied Rehabilitation/Reconstruction, Multi-family new construction, Rental Rehabilitation/Reconstruction, FEMA Non-Federal Cost Share, Small Business Grant Program are available outside of the high ground sites.
- 14. Yes, this is Mary Flowers. I'm actually from Letcher County. I just had a few questions that one, where would we fall under like what category? We was flooded here in Letcher County pretty badly and actually got told that we was not able to fix our home because they condemned it on the spot. Then later on after that, we got told, you know, that we would be able to fix it, but they had already tore it down and then all this money that was donated to Letcher County. I mean, where, where was it at? Where is it at? Because there's still so many people here in my county that need the help, and we just, we can't get it. And we, when we was flooding, I'm sorry. [presenter]I was going to say, they'll write your comments down, Mary. They can't actually respond today. You can continue. [Mary Flowers] Now got out of a camper and into a home. However, the home's needing work and like material wise is needing it. And to be honest with you, we really, I mean, we cannot afford, you know, to do that. Would we fall under the low income housing program? Or, you know, what do we need to do more to try and get help back in Letcher County? Not just for us, but for many of the others that It's still living in campers, trying to get into homes.
- a. Thank you for taking the time to review the Commonwealth of Kentucky Draft 2022 Public Action Plan for Disaster Recovery and to comment. Breathitt County is designated as a HUD MID and 80% of the CDBG-DR dollar must be spent in the 5 designated counties. HUD also mandates that 70% of the funding be spent on Low to Moderate Income households (LMI).



The Owner-Occupied Rehabilitation and Reconstruction program allows for reconstruction of housing. If you still own the property and it is reasonable to rebuild the home and elevate it above the floodplain you could be eligible for assistance. The state is also planning a single-family new construction program that requires DLG to prioritize and market to LMI disaster-impacted households for the first 4 months of the program, after which all eligible LMI homebuyers will be prioritized. I would urge you to have your community apply or contact DLG for the owner-occupied Rehabilitation and Reconstruction program or determine if a single-family new construction program is planned in your area.

The Commonwealth of Kentucky understands the importance of leveraging all available funds and resources to increase its ability to address and mitigate major disasters. As a component of this Action Plan, DLG has coordinated across federal, State, and local organizations to gather information about other resources available for recovering from the 2022 designated disasters. CDBG-DR funds will be used to address critical unmet needs that remain after all other federal sources have been committed and exhausted to prevent any duplication of benefits. In addition, to ensure coordination in funding and activities, the Commonwealth will utilize its strong interagency partnerships to ensure that information, program updates, and data are shared when necessary and utilize methods to reach vulnerable populations, protected classes, persons experiencing homelessness, and those who are historically underserved.

- 15. Yeah. Just a few quick ones, too. As we talk about the low to moderate income, that's what I've got in my notes, is that the flood didn't discriminate on who, it wasn't red or blue, it wasn't Democrat or Republican, and it wasn't rich or poor. It took everybody that come within its path out. And I was just wondering if we could look at possibly even using, I think sometimes on the grants, it's got to be 51% LMI, which would still leave those working people a chance to qualify for programs we do. You're exactly right. It seems like we leave the working families out of a lot of stuff. They're called the 300 million is is not enough. We all know that. And I'm not complaining on that. But I am saying if we divided up five ways or six ways, and we all know Floyd got hit really, really hard as well. And, and when Breathitt got it in 2021, a lot of that water came out of Perry, but we didn't have the damage and stuff. So we didn't, you know, we didn't try to jump on that one, even though we didn't have damage and stuff. We we look to the yeah. 20%. The other number in there too that and I don't know if this number even means anything, but I want to make sure that DLG realizes that had rental income, rental to rent something in Perry County is 600. There's not a single place in Prairie County you can sign for 600. So, I mean, that, that's, that's off by, you're, you're at \$1,000 anymore in Perry County starting to rent something. Jobs for LMI, and so if, if that's, and, and that was back in the, to the economic development, which is not a lot of money, but I, those people trying to go back to work, we need to try to help everyone go back to work, even if they're not an LMI. So, maybe we could use the 51%, like I see lots of times in grants.
- a. Thank you for taking the time to review the Commonwealth of Kentucky Draft 2022 Public Action Plan for Disaster Recovery and to comment. Breathitt County is designated as a HUD MID and 80% of the CDBG-DR dollar must be spent in the 5 designated counties. HUD also mandates that 70% of the funding be spent on Low to Moderate Income households (LMI). The definition of LMI is 80% of the median income in the area. It is not a poverty program, and many people can qualify for assistance. However, the Owner-Occupied Rehabilitation and Reconstruction program also allows DLG to fund over income households affected by the disaster. The Rental Rehabilitation/Reconstruction program requires a mix of affordable and



market rate units which depends on the number of units in the property. Therefore, this program allows for a mix of LM and non-LMI households to occupy the rehabilitated units. The Commonwealth of Kentucky understands the importance of leveraging all available funds and resources to increase its ability to address and mitigate major disasters. As a component of this Action Plan, DLG has coordinated across federal, State, and local organizations to gather information about other resources available for recovering from the 2022 designated disasters. CDBG-DR funds will be used to address critical unmet needs that remain after all other federal sources have been committed and exhausted to prevent any duplication of benefits. DLG is committed to using CDBG-DR funds to address critical unmet needs that remain following the infusion of funding from other funding sources detailed below. Existing State resources and other funds from the disaster appropriation will be further examined to ensure that all available and viable funding is used where it is most needed and will be leveraged appropriately.

- 16. Oh, I had to unmute. I'm sorry. Can you hear me? Yes. Okay. Well, my name is Rhonda, and I'm a Perry County resident. Unfortunately, I was a renter. There's not a lot of help out there for renters. We weren't fortunate enough to be homeowners. We had five feet of water in our house. We lost everything we had. We got enough to buy a couch, and I'm sorry, sitting here and listening to everybody. It's just I've cried a thousand tears,[00:53:00] but I've had so many doors shut in my face to tell me no, because we're renters. We don't qualify for anything, and even to get a home. We make too much income because I've worked since I was 13 years old. I'm sorry, but I just have to give a big shout out to my case worker. She's wonderful and Megan, if you're there, I love you and thank you for everything you have helped us do and accomplish in such a short time, but I just feel like there should be more options. For renters and people that work for a living, and thank you Scott. [00:54:00] I guess that's all I've got to say. Thank you.
- a. Thank you for taking the time to review the Commonwealth of Kentucky Draft 2022 Public Action Plan for Disaster Recovery and to comment. Perry County is designated as a HUD MID and 80% of the CDBG-DR dollar must be spent in the 5 designated counties. HUD also mandates that 70% of the funding be spent on Low to Moderate Income households (LMI). The definition of LMI is 80% of the median income in the area. It is not a poverty program, and many people can qualify for assistance. The Rental Rehabilitation/Reconstruction program requires a mix of affordable and market rate units which depends on the number of units in the property. Therefore, this program allows for a mix of LM and non-LMI households to occupy the rehabilitated units. Rental owners in your county may apply for the Rental rehabilitation Reconstruction program.
- 17. I'm Scott McReynolds. I'm the executive director of the Housing Development Alliance and we are participating in recovery in Perry, Knott, and Breathitt Counties. I had a whole long thing thanking DLG, because we talk all the time. We appreciate it, but I only got three minutes, so thanks. Fast is important. You said you wanted to get this approved. Fast is important. Functional, efficient, workable, giving dollars to people is more important. Take the time to get it right. We'll wait another 30 days if we get money that we can spend quickly and efficiently. In terms of Pike County, I'm deeply concerned about that. I understand they were impacted. We don't want to pit one county against the other, but. This is a huge increase in the eligible applicant pool. Pike County is, has 56, 000 people. There are other MIDs, including those part of Pike [00:55:00] County that is already a MID, only have 79,000. It's a 71% increase in the number of people who can access this money. The reality is, Pike County as a whole was not impacted nearly at the level of the rest of the counties. According to Eric Dixon and Rebecca



Shelton's research, four houses in Pike County were destroyed. The average other mid county had 123 houses get destroyed. According to that same research, the average mid county had 881 houses with major damage, Pike County had 239. Yes, they need help. Include that one zip code and let them get the other 20%. Don't let them dilute the money that the other MIDs need so desperately. [audience] Housing is underfunded. I understand that infrastructure is getting mitigation, but you're funding [audience] [audience] it at over 100%. Housing is at 65%. I am [00:56:00] deeply concerned about the local government's capacity to move this money efficiently. I'm not concerned about our local government. They are amazing. The work they've done in the last 16 months is unbelievable. But they're really, [audience] really busy. Dealing with the flood. So why create a system where the local government have to apply for the money and administer the money? Why not do a more regional approach? I mean, there are nine local government entities, at least in the MIDs. There are four different housing activities. You could land up with 36 applications. That's, it's just an absurd way to do it. So administer the money on a regional level so that it can flow efficiently. [presenter] 30 seconds. The low, our AMIs are low to begin with, so capping it at 80% is too low. It creates a benefit cliff so that if somebody makes an extra buck an hour, 50 [00:57:00] cents an hour, they go from getting significant help to none. Let's create a sliding scale that goes up using like Judge Alexander said, the 70% or the 51.

- Thank you for taking the time to review the Commonwealth of Kentucky Draft 2022 a. Public Action Plan for Disaster Recovery and to comment. Breathitt, Knott, Letcher, Pike, and Perry County are designated as a HUD MID and 80% of the CDBG-DR dollar must be spent in the 5 designated counties. HUD gave DLG a choice to expand the HUD designated Pike Co. zip code of 41572 to include the entire county. Expanding the HUD MID to the County does not guarantee funding for all parts of Pike Co. Each applicant would need to meet the specific programmatic requirements as well as tie-back to the storm or mitigation benefits for their projects. The Commonwealth of Kentucky understands the importance of leveraging all available funds and resources to increase its ability to address and mitigate major disasters. As a component of this Action Plan, DLG has coordinated across federal, State, and local organizations to gather information about other resources available for recovering from the 2022 designated disasters. CDBG-DR funds will be used to address critical unmet needs that remain after all other federal sources have been committed and exhausted to prevent any duplication of benefits. DLG is committed to using CDBG-DR funds to address critical unmet needs that remain following the infusion of funding from other funding sources detailed below. Existing State resources and other funds from the disaster appropriation will be further examined to ensure that all available and viable funding is used where it is most needed and will be leveraged appropriately.
- 18. My comments would be that I don't think this money is going to go near enough, far enough, for any county. And then we're kidding ourselves if it does. The higher ground projects um, where they're going to be great for our counties the infrastructure is going to be enormous.[00:58:00] I would like for that for the action plan to address the definition of the higher ground properties. Breathitt County is having trouble finding those and I don't want them to get left out [audience]. And we are kind of we're in a predicament too. We've got two higher ground properties, but we also got some other properties that are not designated higher ground by the governor's definition. So I think any project out of the floodplain should be a higher ground project and the shortage of the money to finish the projects, if we dilute that money down into Pike County, we're sure not going to have enough to go around. The area of Pike



County that was affected, those folks need help, but to take away [00:59:00] from the, the counties that truly need the help, just to put it into Pike County, I'm not for it. I Think we need to do the help for the folks in the region that needs the help. I do appreciate everything that DLG is doing for us. We couldn't get none of this done if it weren't for you folks. Thank you.

- a. Thank you for taking the time to review the Commonwealth of Kentucky Draft 2022 Public Action Plan for Disaster Recovery and to comment. High ground sites include the announced high-ground sites with the possibility of additional high ground sites to be included. There are also several programs in which the higher ground sites won't be prioritized such as the owner-occupied and rental rehabilitation and reconstruction program and others. The Commonwealth of Kentucky understands the importance of leveraging all available funds and resources to increase its ability to address and mitigate major disasters. As a component of this Action Plan, DLG has coordinated across federal, State, and local organizations to gather information about other resources available for recovering from the 2022 designated disasters. CDBG-DR funds will be used to address critical unmet needs that remain after all other federal sources have been committed and exhausted to prevent any duplication of benefits. DLG is committed to using CDBG-DR funds to address critical unmet needs that remain following the infusion of funding from other funding sources detailed below. Existing State resources and other funds from the disaster appropriation will be further examined to ensure that all available and viable funding is used where it is most needed and will be leveraged appropriately.
- My name is Edie List. I'm with Breathitt County Fiscal Court. I currently oversee like the FEMA and OCS buyout program. I'm also I was a disaster case manager with CORE. I've been in these homes. I've seen what people have been through, what they're still going through, what they're still dealing with. I see the need. I have people come into my office every day saying, where am I going to go? I just don't wanna see Breathitt County get forgotten. Please.[01:00:00] Go ahead, Benny. My name is Benny Garland and I represent a nonprofit 501c3 tax exempt corporation that provides services within basically all of the counties that are identified in the disaster area. The corporation has over 6,000 employees in this area with probably 14 hospitals and 97 clinics. So my question and I've worked for area development districts in the past and worked for a lot of nonprofits. My question is, can the plan be amended to where a nonprofit 501c3 be eligible to apply directly such as other federal agencies? You can do that through EDA or an ARC without having to go through a local [01:01:00] unit of government, be the applicant, and then go through a pass-through agreement to the nonprofit 501c3, which would expedite the process as well. Also, the area development districts are a 501c3 tax exempt corporation and a subunit of local government. So my question would be, would they be an eligible applicant to be working on applications within their service area for particular projects that are identified as need? So that's my question.
- a. Thank you for taking the time to review the Commonwealth of Kentucky Draft 2022 Public Action Plan for Disaster Recovery and to comment. DLG will engage program partners through formal agreements, interagency agreements, and informal partnerships. It is critical for DLG to engage a spectrum of program partners so that programs are more accessible, understandable, and tailored to equitably meet the unmet needs of disaster-impacted residents and communities. When engaging in formal agreements for the administration or implementation of programs, DLG will ensure that recipients of CDBG-DR funds have the capacity and expertise to carry out the program activities included in their scope of work. DLG may help expand recipient capacity and will provide technical assistance and training to



recipients on program requirements, applicable federal cross-cutting requirements and Commonwealth overlays, and reporting and performance requirements, and may allocate administrative funding, as appropriate, to do so. Kentucky DLG plans to fund UGLGs such as cities and counties as well as tribal authorities, other state agencies, non-profit organizations, and/or political subdivisions who will then award grant funds to citizens and projects within their communities. DLG will provide extensive CDBG-DR training as well as descriptive guidelines that each UGLG and tribe will need to follow as they administer and award funding in their communities. Understanding that for many UGLGs the burden of administering a CDBG-DR grant might be too much for existing staff, DLG plans to award administrative funding in the form of project delivery funds for them to hire qualified grant administrators. There is a long tradition in Kentucky through the regular CDBG program of communities hiring ADDs or other certified administrators. Proper administration of the CDBG-DR funds is critical to Kentucky's recovery, and DLG will work with their partners to ensure that all regulatory rules are followed in the implementation of the CDBG-DR funds.

- Yes, my name is Chris Doll, D-O-L-L, just like Barbie. I work at the Housing 20. Development Alliance with Scott. To reiterate that Breathitt County is being left out of the majority of this action plan. As long as it is saying these are going to higher ground development and not defining higher ground developments, everybody is going to assume that it [01:02:00] is the ones that the state has been funding. That needs to be better defined, and it needs to be defined in such a way that Breathitt County can participate, and not cut them out of all of the funding until they get what is just left over. There is a number of people that were impacted by this flood that are lower income renters. The folks that were living in very rundown mobile homes that are living on \$914 a month. There is no good way to successfully house these people through any rental situation, and most of them are not going to want to move into multifamily rental. Multifamily rental is not a good solution for East Kentucky. We need scattered site rental. These people need to go back to a community that they are familiar with. Also, ownership and the difference between being an owner and a renter in this region is very gray. There are a number of people who are living on [01:03:00] property that they do not own, nor do they pay somebody rent on, and without having any definition of where those people fall into, whether they were an owner or a renter, is going to leave out a significant number of people, and there is overlap with the people who are neither owners or renters, and the uber low income people who were squatting somewhere, and just living somewhere to get a roof over their head. Those people are being left out of this action plan.
- a. Thank you for taking the time to review the Commonwealth of Kentucky Draft 2022 Public Action Plan for Disaster Recovery and to comment. High ground sites include the announced high-ground sites with the possibility of additional high ground sites to be included. The new rental construction program allows for scattered site rental and there is also a rental rehabilitation and reconstruction program. In addition, to ensure coordination in funding and activities, the Commonwealth will utilize its strong interagency partnerships to ensure that information, program updates, and data are shared when necessary and utilize methods to reach vulnerable populations, protected classes, persons experiencing homelessness, and those who are historically underserved.
- 21. I'm Tawni Acker with the Knott County Long Term Disaster Recovery Group. And I want to echo all the sentiments that we're concerned about Pike County receiving a larger proportion of the funds. And if you look at the definitions in the ARC of what the stress counties are, and



you look at the per capita income in Pike County, you can see that it is considerably higher and they have far more resources than we [01:04:00] more quickly able to secure a portion of whatever this is before the smaller counties and local governments could. So we're concerned about that. We're also concerned about the higher ground verbiage. It really doesn't matter how you define higher ground unless it is a very broad definition. What does matter is how the funds are released, saying that those funds would not, no other funds would be released until these communities, these higher ground counties were taken care of. That will stymie the population, they won't have anywhere to go. It can create an exodus from our counties that we're already seeing, and we don't need to see any of the counties do. So I would hope that you would reconsider that verbiage saying that all that money would be expended for those large, costly projects before any of the other single family scatter sites or any of these fundings are addressed. Thank you.

- Thank you for taking the time to review the Commonwealth of Kentucky Draft 2022. Public Action Plan for Disaster Recovery and to comment. High ground sites include the announced high-ground sites with the possibility of additional high ground sites to be included. There are also several programs in which the higher ground sites won't be prioritized such as the owner-occupied and rental rehabilitation and reconstruction program and others. HUD gave DLG a choice to expand the HUD designated Pike Co. zip code of 41572 to include the entire county. Expanding the HUD MID to the County does not guarantee funding for all parts of Pike Co. Each applicant would need to meet the specific programmatic requirements as well as tieback to the storm or mitigation benefits for their projects. The Commonwealth of Kentucky understands the importance of leveraging all available funds and resources to increase its ability to address and mitigate major disasters. As a component of this Action Plan, DLG has coordinated across federal, State, and local organizations to gather information about other resources available for recovering from the 2022 designated disasters. CDBG-DR funds will be used to address critical unmet needs that remain after all other federal sources have been committed and exhausted to prevent any duplication of benefits. DLG is committed to using CDBG-DR funds to address critical unmet needs that remain following the infusion of funding from other funding sources detailed below. Existing State resources and other funds from the disaster appropriation will be further examined to ensure that all available and viable funding is used where it is most needed and will be leveraged appropriately.
- 22. My name is Delia Hall, D E L I A. I was [01:05:00] actually in the flood and my question is people that have wills to land and or water rights, as you can say, they cannot get no money, cannot get help because they don't own the land. It's just passed down. Some people don't even have deeds or ownership, but they need help. They want to stay where they're at. Like myself, I have a will to the land, but I don't, I can't get help. Nobody can get help. If you're a squatter, if you're living on family land, and you know there's no paper to it, it's just passed down, generation to generation, but you can't get no help. And my mom has drained everything, our savings, everything, to try to save our house, and we had water come off a mountain behind my house. [01:06:00] I've never seen water do that. I've lived there 45 years on that land and I've never seen water come off a mountain that's two foot in my house. We even lost a neighbor, to water. I mean, it was I'll never forget that night seeing my mom standing not even this far apart screaming at each other trying to save our house.
- a. Thank you for taking the time to review the Commonwealth of Kentucky Draft 2022 Public Action Plan for Disaster Recovery and to comment. DLG is committed to using CDBG-



DR funds to address critical unmet needs that remain following the infusion of funding from other funding sources detailed below. Existing State resources and other funds from the disaster appropriation will be further examined to ensure that all available and viable funding is used where it is most needed and will be leveraged appropriately.

Hi there. My name is Whitney Bailey. I'm the disaster response project director and attorney for Apple Red Legal Aid in our Prestonsburg, Floyd County office. And I would like to clarify that a disaster law attorney is different from just a straight disaster attorney because I've been called both and I'm a disaster law attorney. Our Apple Red service area encompasses all of the [01:07:00] counties from Madison all the way over to Warrants/Lawrence (inaudible) there at the West Virginia border, and then Clark all the way down to Cumberland at the Tennessee border. So those 37 counties are in our service area, and that, what follows is all of the counties in the action plan are also in our service area. Apple Red is a designated housing counselor um, we are identified on the HUD's website. And yes, so Apple Red was recently awarded almost 1.4 million dollars at the beginning of this year to assist with disaster recovery and resiliency efforts that grant is only for three years, so to have the opportunity to obtain additional funding for an extended timeline as well as open up some of those client eligibility restrictions would be [01:08:00] much welcomed and very much needed. Our current client guidelines are according to the L.S.C. poverty restrictions, so it's very, very tight. Something else. So our current team just very, very recently has grown to an additional disaster response attorney along with two paralegals. Which is very exciting and shameless plug, we are still hiring for an attorney in our Hazard office. If anybody has any friends, please feel free. We would love the opportunity to increase staff capacity along with the current opening. My current caseload alone is 176 cases, and most of those are FEMA appeals. It's, it's, things are still moving, and it's slow, and it's hard, and it's very overwhelming and frustrating for every single one of my clients.[01:09:00]

Whether it's a FEMA appeal because they haven't gotten anything except that bare minimum contractor. Money to try to find a contractor is an obstacle in itself. But we are also able to assist with legal issues like title and ownership problems. Estate planning things any contractor fraud, all of these disaster related legal issues, Apple Red is able to currently assist with those things.

- a. Thank you for taking the time to review the Commonwealth of Kentucky Draft 2022 Public Action Plan for Disaster Recovery and to comment.
- 24. Gerry Roll Foundation for Appalachian Kentucky, and I agree with everything everybody has said. And I hope you're listening. But what I want to speak about is what I keep seeing as the program responsible entity and the administering entity. When this [01:10:00] started, we went to the, you know, the legislature said, Oh, we're not going to allocate any housing money because we can't use it, we don't know what we need yet. We don't, we aren't ready. For my entire decades of work in Eastern Kentucky, and in Kentucky, we have had a gift of a fabulous network of CHOTOs and a state housing finance agency that knows how to build houses, safe, decent, affordable housing. Scott said earlier, you said earlier, we want to be fast, there are times when fast sets us back, and there are times when fast is of the essence. We have all the infrastructure we need in place to build houses fast, using the state housing finance agency, Kentucky Housing Corporation as an administering entity. Using our network of CHOTOs that we have across this region to build homes along with others. I'm not saying we can do it ourselves. Then working with the LTR state and local governments in [01:11:00] our area development district. I wouldn't ask our CHOTOs to do water and sewer projects. I'm not going to ask our local government to do housing administration. And quite frankly, DLG, we love you,



but this is not your area of expertise. Why not let the administering, the responsible entity for the housing dollars be the state housing finance entity that's been doing this for decades in our state, in our region and doing it effectively. Why add an extra layer and complicate things? People need housing now. Housing can't wait.

- a. Thank you for taking the time to review the Commonwealth of Kentucky Draft 2022 Public Action Plan for Disaster Recovery and to comment. A majority of the housing programs in the 2022 Action Plan allow for a variety of administrative entities. DLG attempted to be as flexible as possible. HUD allows states in CDBG-DR to fund not only UGLG, but also subrecipients which can be other state agencies or qualified non-profits. If DLG funds subrecipients it must remain designated as the responsible entity for environmental compliance and other requirements.
- That's a tough act to follow, sure. My name is Seth Long with Homes Incorporated from 25. Letcher County, a 501c3 nonprofit. Working on affordable housing issues for many years in the community, probably [01:12:00] everything has been said already, but I haven't said it. So just a chance to do that. There's no doubt in my mind that the DR 22 funding is probably our shot a once in a lifetime opportunity that we have in front of us. And then if we miss this opportunity, or if we foul it up or gum up the system, and we can't make use of it, it's not coming back to us anytime soon. It's kind of like this is our pitch, if we strike out, that's it. So therefore, there's a lot of weight or a lot of concern in this room because this is our home, these are our people and we care deeply about these things. It's a great, a lot is at stake, today as we talk about this action plan. My main concern I think that I bring is the concern that I have of the weight and responsibility that will be placed on our local government. If you look around and you [01:13:00] talk to our leaders, they are to be commended. They have done well, they've done a lot with little, but they're tired, they're wore out, they don't have the staffing resources they need. They don't have the expertise they need, they don't have the funding they need at this time, and it's going to be a hard lift for them if all of this implementation and application process falls on them already, because this flood has been a giant stress test to the local governments. It has shown their strengths, but it also revealed weaknesses. I don't know one local leader here that says, bring it on if you want more at this time. I'm very concerned. We love our local politicians, and what they do for us. In order to pull this off, they'll need to find grant writers, grant administrators, project [01:14:00] managers, disaster coordinators, grant compliance staff to see these projects through to the end. Try to find those skill sets in a rural community. It's tough. And you can't pay for them either. That's a huge concern about the capacity. It's not a negative comment about our local government, but it's about the challenges that they face moving forward. 20 seconds. 20 seconds? Well, I won't be on. I got five pages here. The major concern that I have. What's that? [audience] I said I'll read it for you. I haven't done my turn. The major concern that I have is capacity. I share the same concerns about Pike County that have been expressed. I share the same concerns about Breathitt County and the higher ground situation and we'll submit written comments.
- a. Thank you for taking the time to review the Commonwealth of Kentucky Draft 2022 Public Action Plan for Disaster Recovery and to comment. DLG allows for a variety of administrative options for each of the housing programs. For instance, the owner-occupied housing program allows for "City, county, and tribal governments will apply to DLG and assume the role of the responsible entity to operate an owner-occupied housing rehabilitation and reconstruction program. Eligible applicants may work with qualified organizations or partners to



help implement the projects. Applicants must work with a certified grant administrator to assist with application development, grant administration, and activity delivery. If DLG, another state agency, or a qualified non-profit organization is identified to operate this program, DLG will serve as responsible entity, and will enter a subrecipient agreement with any other organization supporting this program. Beneficiaries will then apply to the entity jurisdiction or their implementation partner for participation in the program."

- 26. Can you hear me? Yes, great. Hey, everybody, this is Eric Dixon. I'm with Ohio River Valley Institute. We are a nonprofit research organization. We work on development and shared prosperity in Appalachia. And we worked on a report with Appalachian citizens Law Center based out of Letcher County on the housing damage after the flood, we looked at all of the FEMA data from open FEMA, the back end data, and we also worked with the nonprofit housing developers HOMES Inc. and Housing Development Alliance to get a sense of what it was costing to repair and rebuild homes after the flood. And we did an analysis of the extent of the damage based on the FEMA data and those costs. So if that's useful for folks, I just wanted to flag that as a resource and some of my comments I plan to submit some comments in written form. I was hoping you all could answer some questions tonight, do some clarifying questions about the plan to inform my comments, just because I think those comments I'm trying to, you know, provide what we found in the report and the comments to help, you know, provide some more context on the housing damage. And so I had some questions about like how the remaining unmet housing need was calculated, like what the total loss figure was, what the identified funding sources were. I understand, you know, the \$201 million kind of remaining unmet need figure. But I couldn't find and maybe I missed it, but I couldn't find like a calculation for, you know, how that conclusion was come to. So I guess I have some guestions about that and would love to talk with you all beforehand if I could, but if not, I'll submit those in written in written form. And then the other thing I just wanted to mention is that we've seen with a lot of these other disasters across the country that even with really great housing and buyout programs, they often take a long time. And as we all know, time is of the essence here. [30 seconds] It's so to the extent that developers who are doing home repairs could be reimbursed for that work, I think that could really speed things up because then they could they could start as soon as possible and then seek reimbursement from this funding. You know, and with all of the eligibility criteria still applying to them, I think that could help speed things up. But yeah, thank you all for taking the opportunity to provide some comments and yeah, thanks.
- a. Thank you for taking the time to review the Commonwealth of Kentucky Draft 2022 Public Action Plan for Disaster Recovery and to comment. The Department for Local Government was tasked with performing an unmet needs analysis to develop the 2022 Disaster Recovery Action Plan. Housing data requests were sent out to numerous federal, state, and local organizations, including: Federal Emergency Management Agency, US Housing & Urban Development, US Rural Development Agency, Small Business Administration, Kentucky State Department of Insurance, Kentucky Housing Corporation, Kentucky Cabinet for Health & Family Services, local county and city governments, and every public housing authority or section 8 office located or servicing a local municipality that was in the disaster declaration area. The data that was received was then included in the public action plan and made up the unmet needs analysis of our proposed housing program. Despite our best efforts and multiple attempts to obtain more responses we only received incomplete information, and in some cases no information at all. In conclusion, the unmet needs analysis presented in the public action



plan was prepared to the best of our ability with the data we were provided. Currently preagreement costs are not eligible for reimbursement.

- Oh, nobody else. I'll go. Les Roll with the Mountain Association. I, I want to change it up 27. just a little bit. I want to talk about the economic revitalization of the small business grant program. And the first thing I want to say is that small business. The only place small business appears in this section is in the title. This, this requires so much administrative burden on part of businesses. And if we're not going to allow owner salaries, and it's not clear to me whether that precludes owners who are W 2 employees of their own businesses, or whether it's just owners taking distributions or other compensation. But so many of our businesses in the hardest impacted areas are going to be businesses of one, businesses that are owned, they may have one or two employees, but they can't operate it. If the owner themselves can't function, they don't have what they need. The program is great. How are businesses that were impacted by the flood going to justify [01:16:00] or come up with the information to show that they lost equipment? They've got paperwork to demonstrate that they had equipment. They paid for it. This is what it looked like 24 months ago in a flood. If they've been significantly impacted. I know a lot of businesses that we work with, not only did they lose their bulldozer, they also lost their records. That that creates some difficulty. This is the requirement that and I get that this is not something that's likely to change, but the requirement, the substitution of funds requirement that you can't, you have to be able to show that none of the other funds that you've received are in relation to the things that you're asking from this grant, it's, that's not clear. I assume that maybe it will be clear. I hope that it will. But it makes it awful hard if you've been getting donations for some period of time, and then have to be able to say, well, no, like that, that money I didn't use to fix this. I use it to do that, regardless of where the pressing need was, or what people put people back [01:17:00] to work. I also have questions about the administrative burden on our local governments, their abilities. It's not clear whether this is, it says that the local governments will be the applying entities. Are they making one application for all of the grants that they want to disperse? Are they doing that on a quarterly basis or one time ever? Are they doing it on a per application basis? So, every time, a business, they want to make a grant, or they've got a business, or they're making an individual application to DLG for that at that point. The requirement, qualifying requirement that the business, they have to show the ability of the applicant to operate and maintain the project beyond the life of the CDBG grant period. So that's six years. Frankly, a lot of our businesses struggle. A lot of our businesses were struggling before the flood. What criteria are we using to say, looking at their financial statements after a pandemic and a flood that they on [01:18:00] paper, you know, it's a reasonable shot. They're going to last for the next six years.
- a. Thank you for taking the time to review the Commonwealth of Kentucky Draft 2022 Public Action Plan for Disaster Recovery and to comment. The Small Business Grant program is designed to allow for a flexible range of eligible activities to help local entities meet the economic recovery or mitigation needs of their disaster-impacted communities. Each activity must clearly have a tie to revitalizing disaster-impacted communities. This program is designed to promote sustainable long-term recovery by implementing projects that account for the unique hazards, opportunities, land use restrictions, underserved communities, and disaster impacts within Kentucky's impacted communities. Subrecipients will be required to describe the data and/or planning analysis they used in their project prioritization process, including how their projects address the following opportunities, as applicable: How the project supports members



of protected classes, historically underserved communities, and/or vulnerable populations, How the project spurs economic growth and retains or creates jobs to replace those that were lost.

- 28. There are two critical places where the plan's verbiage and spending that has put Knott County (along with the counties of Letcher, Perry, and Breathitt) at a disadvantage for funding and recovery. The first concern is initially mentioned on page 12, where it adds Pike County, the whole county as a mid, not just the zip codes affected by the flood. The current verbiage allows the entire county of Pike, whose population and resources, dwarf Knott County and the others to apply for all eligible funds. For a more equitable distribution, the verbiage should be that only the Pike County zip codes impacted by the flood be eligible for the CDBG-DR funds. The CDBG-DR funds plan verbiage says all building funds will be utilized first for Higher Ground communities with no definition to that designation. The plan states if there any funds left over they will be used for single and multiple use homes. This is a big disadvantage for Knott (and the other three counties) as the cost to build some of these Higher Ground communities is exorbitant as several, including Knott's Olive Branch community, have no infrastructure in close proximity, including roads and the timeline is very long. In the meantime, eligible flood survivors who are already almost 1 year and 1/2 from the flood, will be waiting to see if there are any funds left over from the Higher Ground communities years later. This Higher Ground first plan will contribute to an exodus from the worst impacted counties creating further loss of school funding and economic recovery opportunities. This plan's funding priority timeline needs to be revised to allow single and multiple construction and rehabilitation and infrastructure on other needed areas to begin before the extremely expensive higher ground communities are completely designed, bid, and finished. Thank you for considering these remarks as equitable funding and timing are critical to assist our families and communities successfully recover from this flood.
- a. Thank you for taking the time to review the Commonwealth of Kentucky Draft 2022 Public Action Plan for Disaster Recovery and to comment. HUD gave DLG a choice to expand the HUD designated Pike Co. zip code of 41572 to include the entire county. Expanding the HUD MID to the County does not guarantee funding for all parts of Pike Co. Each applicant would need to meet the specific programmatic requirements as well as tie-back to the storm or mitigation benefits for their projects. High ground sites include the announced high-ground sites with the possibility of additional high ground sites. The policy for the programs that prioritize high-ground sites will give the full definition.
- 29. Okay. I'm Joe Boyds. I work for SBP. Started being involved in this whole flood recovery back last October in this room. And as I sat there, the 2021 plan was available and we read through it and we said, we don't think this type of plan is going to work for this flood event in eastern Kentucky. Mostly because of the mechanism where local governments are required to go out, find eligible beneficiaries, do preliminary assessments of damage, submit all that as a packet to DLG and then wait for a decision on whether or not that would be [01:19:00] funded. If it is funded, they're then required to go out and procure a contractor to do that work and manage that work. So, it's going to lead to tremendous inefficiencies as well as disparity amongst counties. So basically, those who have the resources to hire someone to do this work for them because the last thing you want is for disaster recovery to be somebody's other duties as assigned, they're not going to be able to focus on it. So, the inclusion of Pike County is problematic there because they may have staff who can go out and find applicants and fill out paperwork. It's important to note that none of these, the work for going out and doing the



damage assessments, find the applicants. That's something the local government has to eat because pre award costs as the plan is written are not reimbursable. So, any work you're doing before they make that grant award to you is on your dime. We have seen this type of model work, in other parts of the country, it's a standard practice. It's never a best practice. North Carolina, Georgia and Florida have all at one point had a [01:20:00] similar approach within 18 months to three years, they pivoted to a more centralized approach because it's just hard to get the money out there. So a process that already takes a tremendous amount of time, you're adding in extra layers of bureaucracy, which is ultimately leading to it taking longer for your disaster survivors to get back into housing that's safe, sanitary, and secure. Other points that have been raised about the high ground definition being needing to be refined. I think I'll emphasize I am concerned about the budget breakdown where the single family owner occupied rehab reconstruction is around 24-25 million, multi family new construction is 30 million. I think your, your owner occupied rehab recon budget is probably a bit too low. It needs to be higher. Your infrastructure allocation, as has been pointed out, exceeds your infrastructure unmet need identified. Your housing unmet need is about 60% of the total, or 65%, whereas the budgeted funds are only around 45%. So there may be some [01:21:00] problems getting HUD to agree to that and let you properly explain why your allocation is not proportional to your need and let me go back to the company line notes that I was supposed to read off from, but decided from yeah, that's it. I would strongly encourage you to consider taking into account all these changes people recommend because you're going to have to change it eventually anyway, and I'm probably going to get in trouble for not sticking to the script.

- a. Thank you for taking the time to review the Commonwealth of Kentucky Draft 2022 Public Action Plan for Disaster Recovery and to comment. High ground sites include the announced high-ground sites with the possibility of additional high ground sites. The policy for the programs that prioritize high-ground sites will give the full definition. In addition to the housing programs, DLG designated a proportion of the allocation to infrastructure in support of housing. The infrastructure unmet need dollar amount in the Action Plan does not include infrastructure in support of housing development. DLG intends to utilize a portion of the infrastructure budget for infrastructure in support of housing development. Many of the sites envisioned for housing development need extensive infrastructure improvements to make them accessible outside of the floodplain for housing development.
- 30. I'm Susan Harley. I'm from the Breathitt County Long Term Recovery Team. 21 flood, 22 floods. And I just want to reiterate some of the things that, you know, Breathitt county is in a different situation because of our type of, I would say [01:22:00] that topography and, you know, we shouldn't be left out. We need to be included in the availability of the funds. Our people count just as much as anybody else's. And I don't think it's intentional that they may be left out, but I think it needs to be reworded and re looked at. I also feel that. Our local government is amazing, but they should not have to manage these things. They are way overworked. They have don't have the expertise in these areas and we hope they all win the next election, but if they're not there, somebody else who doesn't know anything is going to have to come in and follow up on that stuff that they don't have the background folder. So I think that needs to be re looked at. I really just think that it sounds like it, there needs to be a real re-overhaul of some of this so that it works for this community or this area of the country or this area of the [01:23:00] state. And it's not just a cookie cutter that is used. Our area where the demographic is different.



- a. Thank you for taking the time to review the Commonwealth of Kentucky Draft 2022 Public Action Plan for Disaster Recovery and to comment. DLG allows for a variety of administrative options for each of the housing programs. For instance, the owner-occupied housing program allows for "City, county, and tribal governments will apply to DLG and assume the role of the responsible entity to operate an owner-occupied housing rehabilitation and reconstruction program. Eligible applicants may work with qualified organizations or partners to help implement the projects. Applicants must work with a certified grant administrator to assist with application development, grant administration, and activity delivery. If DLG, another state agency, or a qualified non-profit organization is identified to operate this program, DLG will serve as responsible entity, and will enter a subrecipient agreement with any other organization supporting this program. Beneficiaries will then apply to the entity jurisdiction or their implementation partner for participation in the program."
- All right. So I am Sandy Penix and I with Pike County Relief Services. We're a non-profit, 31. 501c(3) in Pike County and had been established to work with major flooding and so we're so thankful for this opportunity that's starting to come in. We wish it had been a little sooner, but we'll take it. And what I want to address tonight is there's this concern over the crab meeting on Monday. I think it was, but I think the number and then, of course, I heard that there was some discussion last night about the inclusion of all Pike County. And I just wanted to share, in those concerns. And really, I hear them, but I just want to share. Here's the thing, Nobody living on Ash Pam or near the Letcher County line or anything like that around in Pike County and in a rural community, you'll find 41501 ten miles of the road. I mean, you know, so you're talking about excluding a group of people who have been devastated by the flooding. When we talk about only allowing the Virgie area to that zip code. So I am very thankful that and I want to just say how much I appreciate that and I want to make sure that we keep that in there. And if the right concerns are, we continue to discover those and be able to answer those. Because, I mean, we have people that have been devastated. We have 1706 FEMA claims in Pike County. I mean, that's a lot. So, I mean, you know, I think they should be allowed to have the opportunity to have a safe sanitary home. So that's one of the things I want to mention tonight. You know how important it was that we understand the zip codes and how those work and that you may live in Jenkins, Kentucky but have a 40501 zip code. So that was one of the other things out of the grant. I heard that there was some discussion that Pike County may have the best great writers in the State and then now it may take all of the money. And so I just want to share. I don't think that's going to be the case. We have great grant writers, but at the same time, I just met with Donavan Ford for the other day. He was telling me they grabbed 30 seconds, 36 text submitted a whole bunch of grants, a big say we didn't have any, which includes, I think, that county. And so I think that's a disproportionate fear. And I would I would say that I think people are going to share that. But they backed that up with whatever information they can get in terms of using that as an opportunity to cut us out. I have a widow sitting on the side of the hill getting ready to fall off of the map because the journey has gone over. That's our thank you. Thank you
- a. Thank you for taking the time to review the Commonwealth of Kentucky Draft 2022 Public Action Plan for Disaster Recovery and to comment.
- 32. Yeah. Max Hammond, FIVCO, I've got a question and a comment to start with my ombat first, I think we ought to broadly define what mitigation actually is and we ought to consider climate resilience in mitigation. And what I mean by that is when we have an emergency response center, even if that has not been directly damaged by a flood or a disaster, the ability



to have good centers that provide first responder support in the event of disaster is important to mitigation of future disasters. So I think that could possibly be considered in funding. My next question is I realize this particular one has a six year window or I guess until the funds are actually extended and the grant can be closed down so it can be a shorter time period, this money is available. So that leads me to the next question. The disasters that occurred in 20 and 21, the money that was allocated for that. Is any of that money still available? Right. Is that money being closed out? Is it any of it still available?

- a. Thank you for taking the time to review the Commonwealth of Kentucky Draft 2022 Public Action Plan for Disaster Recovery and to comment. The money allocated by HUD for the 2021 disaster is still available. It will also have a six-year expenditure deadline.
- 33. Note: There were two other comments that were similar to this comment. DLG has chosen to combine them and the responses: Combined comment: 1. On Section 4.10 Single Family New Housing Construction on Sale to Initial Occupant. The National Objective of LMI needs to be percentage based to serve all incomes with at least 51% being LMI. We should not exclude tax payers from eligibility if they had a total loss on their home. 2. The state needs to utilize existing capacity of resources with specialties such as Kentucky Housing Corporation, Fahe and local non-profits for housing applications. At the local level we do not have the capacity to handle multiple housing grants. The local ADD's are overwhelmed as well. These agencies specialize in housing and the CDBG programs and have the capacity to take some of the load to help in the recovery process. 3. More of the funding needs shifted from multi-family housing to single-family housing. We do have a need for rental housing but a larger need for single-family housing. 4. I am concerned about the infrastructure funding. We do need funding going to higher ground sites but we still have some unmet needs in other areas.
- Thank you for taking the time to review the Commonwealth of Kentucky Draft 2022 Public Action Plan for Disaster Recovery and to comment. HUD mandates that a minimum of 70% of the funding be spent on Low to Moderate Income households (LMI). DLG is working to meet that requirement by requiring that eligible applications under the Single-Family New Construction Program meet the HUD definition of LMI; LMI is defined as 80% of the median income in the area. However, other programs, including the Owner-Occupied Rehabilitation and Reconstruction may prioritize LMI households but also are allowing non-LMI households with existing unmet housing recovery needs to be eligible for assistance. The Action Plan allows for implementation partner(s), which would include eligible non-profits, to assist in the oversight and implementation of certain housing programs, including the Owner-Occupied Rehabilitation and Reconstruction Program. Per the data collected by DLG, of the housing units in Kentucky, 88% are occupied by either renters or owners. Of the occupied housing, 67% of occupied housing units are occupied by homeowners, and 33% are occupied by renters. This information can be found starting on page 18 of the Action Plan. To address this within the housing programs, approximately \$95M is currently allocated for single-family owner-occupied housing and approximately \$35M is allocated for multi-family rental housing needs in the state. DLG has identified an opportunity to use the CDBG-DR funding to consider strategic flood management solutions. Within the CDBG-DR Infrastructure Program, there is \$134M allocated to the program. While the program is intending to utilize most of this funding to develop infrastructure in lower-risk, high ground sites, there is an opportunity for applications for nonhigh ground infrastructure which could include improvements to community water and sewer systems and mitigation activities such as stormwater management systems in eligible MID



areas. In addition, the Kentucky Division of Emergency Management also manages the Hazard Mitigation Assistance program. Currently, the Commonwealth is tracking more than \$174 million in costs that are tied to mitigation work. Work includes the construction of safe rooms, repair and hardening of utilities, dam restoration, elevation of buildings and roads, generator installation, and flood management.

34. Comments on the CDBG-DR 4663 Kentucky Draft Action Plan The Knott Long Term Board's first concern is the inequitable distribution of funds initially mentioned on page 12, where it adds Pike County, the whole county as a mid, not just the zip codes affected by the flood. The current verbiage allows the entire county of Pike, whose population and resources, dwarf Knott County and the others to apply for all eligible funds. For a more equitable distribution, the verbiage should be that only the Pike County zip codes impacted by the flood be eligible for the CDBG-DR funds. Another concern is that there is no specific definition for higher ground communities and that needs to be explained as the plan specifically says all funds will be used for higher ground communities first. At this time, Breathitt County does not have a higher ground community designated and we don't want to see any of our hardest hit counties, Knott, Letcher, Breathitt, and Perry excluded from the plan. Higher ground communities require more infrastructure and construction costs and a longer time for completion. The plan's verbiage to complete these first,

will create further homelessness in Eastern Kentucky, as homes in lower lying areas that need mitigation or rehabilitation are continuing to rapidly deteriorate and cannot wait another two or three years. The critical housing shortage in this area, does not offer temporary housing, nor can many afford it or even the mortgage on a new home We request that you consider the definition to include homes that were not in the flood zone, but flooded, as higher ground homes or part of the higher ground community and that funds for rehabilitation, mitigation, etc. be released before the higher ground communities are completed.

- Thank you for taking the time to review the Commonwealth Of Kentucky Draft 2022 a. Public Action Plan For Disaster Recovery and to comment. HUD gave DLG a choice to expand the HUD designated Pike Co. zip code of 41572 to include the entire county. Expanding the HUD MID to the County does not guarantee funding for all parts of Pike Co. Each applicant would need to meet the specific programmatic requirements as well as tie-back to the storm or mitigation benefits for their projects. The current high ground sites have been announced. DLG will notify the public of any additional high ground sites, including any located in Breathitt. In addition, the Owner-Occupied Rehabilitation and Reconstruction Program is not dependent on prioritizing construction in the high ground sites. Therefore, individuals who do not want to relocate to or able to relocate to high ground sites could potentially receive repair or reconstruction assistance for their existing home, if it meets the requirements listed on page 155 of the Action Plan. For both the Single-Family New Housing Construction Program and the Owner-Occupied Rehabilitation and Reconstruction Program, eligible applicant's homes do not need to be in the flood zone to receive assistance. However, for the Owner-Occupied Rehabilitation and Reconstruction Program, it is required that the damaged property must have sustained damage due to the 2022 flooding events.
- 35. As Chair of the Knott Co Long Term Disaster Group, our biggest concern is that it adds the entire county of Pike. I do believe the zip codes in Pike that were flooded should be in this plan. However, the areas of Pike that were not impacted should not. These funds are initially mentioned on page 12, where it adds the entire county. Pike Co has many more resources than



any of our hard hit counties, such as Knott. I feel that only the area affected should be able to apply for the CDBG-DR Funds. A huge concern for us is that there is no definition for higher ground communities. That needs to be explained due to the fact that this plans states all funds will be used for higher ground communities first. Currently Breathitt Co does not have a higher ground community designated. I would be appalled if one of our hardest hit counties was excluded due to this. We all know that infrastructure and construction costs will take a huge part of funding, not to mention the amount of time it takes to complete a community. If this happens then our counties will lose more people. Many of the homes that were flooded were not in the flood zone. We would ask that those homes could be repaired and folks could go home. If they have to wait till the higher communities are complete the home they lived in will continue to deteriorate. So we would ask that the verbiage be changed to include those homes first, not having them wait till higher ground communities were completed.

- a. Thank you for taking the time to review the Commonwealth of Kentucky Draft 2022 Public Action Plan for Disaster Recovery and to comment. HUD gave DLG a choice to expand the HUD designated Pike Co. zip code of 41572 to include the entire county. Expanding the HUD MID to the County does not guarantee funding for all parts of Pike Co. Each applicant would need to meet the specific programmatic requirements as well as tie-back to the storm or mitigation benefits for their projects. The current high ground sites have been announced. DLG will notify the public of any additional high ground sites. In addition, the Owner-Occupied Rehabilitation and Reconstruction Program also allows for repairs to homes that are not located in the Special Flood Hazard Area (flood zone). This program is not dependent on prioritizing construction in the high ground sites. Therefore, individuals who do not want to relocate to or able to relocate to high ground sites could potentially receive repair or reconstruction assistance for their existing home, as long as it meets the requirements listed on page 155 of the Action Plan.
- Hi I'm Sara Hambrick, I am a disaster recovery and resilience fellow in Eastern Kentucky 36. for SBP and I wanted to just share my concerns about the funding mechanism to local government are stretched thin already on top of their everyday stuff, navigating buyouts and navigating all the other recovery things going on in their communities and running long term recovery groups and everything else that they're doing, taking that hordes of people and asking them to identify beneficiaries, make application packages, administer those funds, monitoring those funds, which some have a very lengthy affordability period or can have up to periods. Additionally, there's no real room for, real word cost reimbursement. So they're going to have to find funding for those calls somewhere else as well. So that is a concern. I'm sure local governments, maybe not all, but some of them. I do think that a very fine definition of what a higher ground size means and the action plan would be very helpful. I don't know if that if you're referring only to the higher ground sites the governor has suggested, but I would I would ask you to consider maybe adding acquisition into that definition so that applicants who have acquired property for themselves or are willing to buy one of those properties at a higher grounds I might be able to use the funding at that site as well. I think that that our ground sites are an admirable endeavor and I think most people will need some help to recover if their land was damaged or they're in the floodway. And it makes sense. That's one to make sure that it is their religion or people not. Personal concern is that different counties administering the same kind of funding could lead to something that would improve case management eligibility criteria for those things too.



- a. Thank you for taking the time to review the Commonwealth Of Kentucky Draft 2022 Public Action Plan for Disaster Recovery and to comment. For those programs that are to be administered on a jurisdiction level, or open for direct local government applications, we encourage city, county, and tribal governments to compile the costs of administration and project delivery in their applications so that the program funding can help cover these costs and provide the capacity and resources required for program implementation. The current high ground sites have been announced. DLG will notify the public of any additional high ground sites. In addition, during outreach and engagement, DLG did hear the requests for acquisition and buyout needs. To help support this activity, the Action Plan includes the FEMA Non-Federal Cost Share Buyout Program, with additional funding incentives to relocate to lower risk areas, which could include the high ground sites.
- 37. Okay, I have. Thank you all. I just have a comment, maybe a question. The comment is we are looking to do a project in Pike County in the 41572 area they were affected very seriously by this July 2022 flooding. There's other parts of Pike county that was hit with the January 2022 flooding also the project that we were considering with the rental units because the people there couldn't afford to do the loan. I'll just be honest with you, their income would be too low to qualify for a low income loan. Does that make sense? They would they would be better served with a low income rental housing. And if we were to which I don't know if we clarified vet, can that money be used for acquisition of property or do we? But that's okay, I'll go back to the comment to make it equitable across for everybody. But I'll be honest with you, this would be a smaller project, 10 to 20 units. These people can't afford to move, say, to Perry County, Letcher County. They can't move out to go find those homes or even purchase those homes. You know, there are a lot of them are closed down to the homeless level. So low income rental would be would be best suited for them. So I'm just hoping and wanted to make comment that there will be funds available. And I did have a question. I'll put it on the chat, which you said you want to answer the question. I'm just I'm sorry. Go ahead. I was going to say send it in. Okay, I did. I'll say I'm going to send a written comment about doing a project low income rental housing unit because there's none in that area or surrounding areas of that part of southern Pike county. But these people are not and couldn't afford to relocate to another county that does a huge project. Just, you know, when to make that comment. Thank you all right.
- a. Thank you for taking the time to review the Commonwealth Of Kentucky Draft 2022 Public Action Plan For Disaster Recovery and to comment. The Rental Rehabilitation/Reconstruction Program is intended to assist with the rehabilitation and reconstruction of rental housing for LMI households. New construction or acquisition of newly constructed housing is allowed under this program. If the owners/landlords of these rental properties in Pike County participate in the program, this would lessen the burden for the low-income renters to need to relocate to different Counties. If you are an owner of LMI rental housing, or interested in building LMI rental units, please refer to page 164 of the Action Plan for program details.
- 38. Yes, I'm with the Letcher County long term recovery group. I had some questions about the FEMA numbers like on the disparity in the numbers, Letcher County had the most applicants, the most inspections, the most impacted with damage, that they got the least amount of FEMA payouts and just that disparity is all those charts for Letcher county. So I just don't know how that could be addressed or at this point or if that's a question I need to send in a written question. I sure these numbers were sent in from FEMA there's such a disparity in the



actual payouts for Letcher County is according to the number of applicants and this is damage it's like \$2 million less than the nearest one that had half the cases we had. So I just don't know how those kinds of numbers can be addressed or when we are applying for grant money. That's it.

- a. Thank you for taking the time to review the Commonwealth Of Kentucky Draft 2022 Public Action Plan for Disaster Recovery and to comment. Unfortunately, the Commonwealth Of Kentucky does not have access to the FEMA-related questions you have submitted. The Commonwealth did reference the data provided by FEMA, such as the data shown on page 19 of the Action Plan. If you have questions or concerns on FEMA submitted applications versus payouts, we recommend reaching out to FEMA: https://www.fema.gov/about/contact
- 39. I have one. Joe Jacobs Big Sandy area Development District does the duplication of benefits requirements mean that we do not stack this funding with other existing federally funded projects to accomplish larger housing and other projects?
- a. Thank you for taking the time to review the Commonwealth Of Kentucky Draft 2022 Public Action Plan for Disaster Recovery and to comment. The Commonwealth

anticipates leveraging CDBG-DR funds with other funding sources, such as FEMA grants, SBA loans, and other State and local funds whenever possible. A duplication of benefit occurs when federal funding is utilized from one or more sources to address the same need. An example would include if a homeowner received \$10,000 from FEMA to repair damaged foundation and flooring after a flood event. In this case, the CDBG-DR program could only provide funding to cover anything not already addressed by the \$10,000 already provided by FEMA. Therefore, it is okay to leverage multiple funds for one project, but CDBG-DR funding cannot be used to pay for activities that have already been covered by other sources.

40. Tom Manning-Beavin, Frontier housing and I just wanted to look, a couple concerns one is that the love to see the action plan it more discussion of a regional approach to a more coordinated regional approach to the working with flood survivors as well as working with the implementation and utilizing of dollars the obviously the all the all the counties name across several area development districts and having a super regional approach would benefit both the survivors and the local community already burdened and trying to rebuild. Also I appreciate the reference to non-profits and hope the action plan could lean and even further into the existing expertise and capacity on the ground here in eastern Kentucky and look for every way possible to work with the existing community organizations that know how to develop housing, know how to support it unless they are. On the question on the MID area I know this hard decisions have to be made everywhere. There are not enough resources to come back and forth. And I thought it was interesting that while I'm sure the concentration of distress in the in the zip code in southern Pike county, significant as a whole totality, the all of the whole of Pike County was less stress or less impact than say Floyd county is not included in the MID that seemed to be a questionable decision, to include all of Pike County when it has less impact than all of Floyd County and all of the concern. Looking through the note of further research. Because lastly, I would note that the 2021 D.R. funding allowed up to \$200,000 per unit for owner-occupied rehab, and this round of funding is half of that per unit, [30 seconds] just concerned that the costs have not come down. And it would really like to see that per unit number closer to the point where.



- a. Thank you for taking the time to review the Commonwealth Of Kentucky Draft 2022 Public Action Plan for Disaster Recovery and to comment. The Department for Local Government (DLG) aims to lead an equitable recovery from the storms of 2022 and understands that it will take working with multiple partners including non-profits within the area. Regarding your question on available funding for Floyd County, while Floyd County was not designated by HUD to be a MID (Most Impacted and Distressed) county, it was designated by the Commonwealth to be a state MID and therefore is eligible to receive DR funds. Regarding the award budget for owner-occupied rehabs and reconstructions, the determined \$100,000 maximum amount was based on estimated housing repair costs, with the understanding that different household may require different rehab and reconstruction needs. The Commonwealth may provide exceptions to award maximums on a case-by-case basis and will include procedures within program guidelines on how the Commonwealth or its subrecipients will analyze the circumstances under which an exception is needed, and the amount of assistance necessary and reasonable.
- 41. I think there should be more funding distributed to the smaller counties. The flood has damaged creek bank to the point that any time it rains it causes more damage. Creek's need to be cleaned out so the creek can be wider to hold water to not cause a flood.
- a. Thank you for taking the time to review the Commonwealth Of Kentucky Draft 2022 Public Action Plan for Disaster Recovery and to comment. Kentucky is required to spend at least 80% of all CDBG-DR funds to benefit the HUD-identified MID areas. To provide assistance to other, potentially smaller, counties, the Commonwealth opted to utilize the remaining 20% funding maximum for recovery in the Commonwealth-identified MID areas. You can find the list of these counties on page 12 of the Action Plan.
- 42. Pike County should not be considered as a MID. I do not agree with plan comments that the majority of program funds for housing and infrastructure will be used on "high ground" projects. Those comments should be removed or clarified as housing sites out of the floodplain. It currently sounds as if the funding will mostly be used on state sponsored high ground projects, and that is not in keeping with the HUD guidelines to use 80% of the funding in MID counties. That interpretation is also NOT in keeping with the state administration's comments of: "equitable recovery", "forward together" or "people over politics". Please consider that!
- a. Thank you for taking the time to review the Commonwealth Of Kentucky Draft 2022 Public Action Plan For Disaster Recovery and to comment. HUD determined the 41572 zip code within Pike County to be a MID. HUD gave DLG a choice to expand the HUD designated Pike Co. zip code of 41572 to include the entire county. Expanding the HUD MID to the County does not guarantee funding for all parts of Pike Co. Each applicant would need to meet the specific programmatic requirements as well as tie-back to the storm or mitigation benefits for their projects. While DLG is proposing to designate funding to new housing and the infrastructure of high-ground sites to encourage the development and potential relocation of households from high-risk areas to low-risk areas, DLG understands that this might not be feasible for all households currently located in high-risk areas. Therefore, within the Action Plan there are 3 established housing programs available for the repair and reconstruction of owner-occupied and multi-family rental dwellings as well as the opportunity for multi-family rental new construction in the existing communities with the MID areas. In addition, both the Single-Family New Construction Program and the Infrastructure Program allow for construction within existing neighborhoods, not solely the high ground sites. To ensure DLG meet MID requirements for the



Single-Family New Housing Construction program, the proposed high ground sites are located within the eligible MID areas. In addition, the program will prioritize and market first to LMI disaster-impacted households, to help meet the known unmet needs in the MID areas.

43. Adding all of Pike County as MID dilutes the current funding allocations for the other MID Counties. Pike County zip code 41572 makes up 6% of the population of Pike County and is currently considered MID. The other areas of Pike County would still be eligible for funding as a Grantee-Identified MID and can compete to receive 20% of the funding. The Unmet Needs Assessment illustrates that Pike County as a whole did not suffer the same amount of damage as the other MID Counties. The 2022 Action Plan refers to "new high-ground communities", "housing on "high ground sites", and "develop infrastructure on "high ground" sites"; however, the Plan does not define high ground. 1. The Plan should define "high ground". 2. how DLG will prioritize infrastructure and housing funds for these new high ground sites, since DLG is not accepting applicants. 3. Ensure that Breathitt County will receive housing and infrastructure funding. Currently Breathitt County does not have a designed "high ground" project. As written, the majority of funding within this Plan provides funding for new homes and new infrastructure at "high ground sites". The Plan does not include funding for upgrades or repairs to existing infrastructure (waterline expansion and plant improvements, sewer rehabilitation, waste water treatment plant repairs/upgrades, storm water evaluation and upgrades, roadways repairs, etc.). The Plan should consider existing County infrastructure and future needs. According to the plan, the majority of housing and infrastructure funding will be used for "high ground" projects carried out by DLG and if funding is still available, DLG will open applications to other eligible applicants. How will DLG ensure the needs of the local governments are heard and included if the majority of the funding is carried out by DLG and applications will not likely be accepted by DLG? Adding in state of the art utilities and underground power may ensure less outages in the long run. However the cost it would take to accomplish this would best be utilized in funding more homes! There couldn't be but a handful of companies that could do this, adding to delays and progress. USE OUR LOCAL workforce to move OUR SURVIVORS forward in recovery. The Plan should consider administrative funding and/or activity delivery cost reimbursement be considered for the local governments for project coordination at the local level (permitting assistance, inspections of rehabilitative homes, management, etc.)? Additional housing studies should be considered to ensure the correct housing stock is available within the county. The Plan should consider some areas may have a higher need for new multifamily or rental units' verses new single family housing units.

This is a 'once in a lifetime opportunity' for this region to leverage CDBG-DR funds with current local/regional education and business partners. Only \$4,000,000 / 1% of the total allocation is targeted towards Economic Revitalization. This is not enough to support the comprehensive and sustainable recovery of the region. The Plan should include additional activities, such as, upskills training and workforce development, entrepreneurship training programs and micro financing (forgivable loan and grant) programs to encourage new business investments and new privately financed workforce housing. Reconsider the income limits. It is great to move people to the path of home ownership but what about our retired population. Our middle and upper middle class that has worked their whole lives investing in their communities to be left to start all over after retirement! How is the equitable? You are creating barriers and hardships on a demographic that likely won't live to see a 20+ year mortgage paid off. Most of these



survivors likely never had to finance their homes to begin, they paid as they went and saved to invest. The concept of outside their belief system and how they were raised. They are being punished for being good stewards of their finances. Additionally living in rural area in and of itself is a barrier and demographic that needs to be taken into account. On behalf of the Foundation for Appalachian Kentucky, the following comments reflect our concerns with the current draft of the 2022 CDBG-DR Action Plan for EKY Flood Recovery (DR-4663): Request: The Action Plan should describe how the existing capacity of the delivery system for housing will be increased to move CDBG-DR funds with the level of urgency that has been demonstrated since the flooding occurred and build on that capacity and urgency. As written, the Action Plan places too much administrative burden on already over-burdened units of local government. Supporting a centralized, regionally led approach to housing is needed to keep the increased capacity and momentum built with local and private funds that are disputing in anticipation of CDBG-DR coming into play. Southeastern Kentucky, and especially those hardest hit by the 2022 floods (Knott, Perry, Breathitt, and Letcher), have been in a housing crisis for decades. The flooding simply exacerbated and called national attention to this historic issue. There is an extremely high-functioning, streamlined network of partners that has been in place to address the need for safe, decent, affordable housing across the region since 1980 including Fahe, Kentucky Housing Corporation, multiple Community Housing Development Organizations (CHDOs), Local Governments, and Nonprofits. As the flood waters receded, this housing network was able to mobilize and begin working with individuals on recovery the very next day. Over the past year, they have added capacity to increase output, honing skills to add flood recovery to their existing work and multiplying their workforce. To date, more than 250 homes have been built or rebuilt, and there are another 250 in the pipeline ready to go. With traditional and philanthropic resources dwindling, it is imperative that the CDGB-DR resources flow efficiently into this existing system and not sit idle while new systems are put in place. Request: The allocation for multi-family should be reduced. and more money should be allocated for single family homes. These funds should not be dedicated just to higher ground sites. While there is no doubt a huge need for affordable rental housing in SEKY, our state and federal government have not developed a program that makes it feasible to develop new multifamily housing that can cash flow without project-based vouchers. Our communities and our families have multiple sites ready, or close to ready, for development of single-family homes. The allocation for single family homes cannot be dedicated only to "higher ground" sites. Breathitt County has none of these dedicated sites and many families have single site land ready to build. Request: Due to seemingly insurmountable need in identified MID counties, funding will likely be insufficient for recovery. The Action Plan should not expand the scope to include all of Pike County, rather keeping with the single zip code specified as MID by HUD.

Adding all of Pike County to the list of MID counties almost doubles the number of eligible recipients for already grossly inadequate funding. There is no rationale for this increase.

The Foundation for Appalachian Kentucky has been actively engaged in recovery and rebuilding across the region and will continue to support our families, communities, and local partners with funding and other resources. However, it is essential that the public resources that are available are utilized effectively, efficiently, and most of all expeditiously for us to sustain the momentum of private and philanthropic support that will be required. We implore you to use all of the partners and tools available across the Commonwealth to make that happen.



- Thank you for taking the time to review the Commonwealth Of Kentucky Draft 2022 Public Action Plan For Disaster Recovery and to comment. HUD determined the 41572 zip code within Pike County to be a MID. HUD gave DLG a choice to expand the HUD designated Pike County zip code of 41572 to include the entire county. Expanding the HUD MID to the County does not guarantee funding for all parts of Pike County. Each applicant would need to meet the specific programmatic requirements as well as tie-back to the storm or mitigation benefits for their projects. Regarding the "high ground" sites, DLG has announced the list of current high ground sites. DLG will continue to notify the public of any additional high ground sites. DLG anticipates that most of the funding will be utilized to develop single family housing and the required infrastructure on "high ground" sites to encourage Kentucky residents to live in locations that have a lower-risk of annual and devastating flooding. However, DLG understands that not all residents may be able to relocate to high ground sites, therefore, if funding is available, DLG will open applications for owner-occupied new construction and infrastructure projects within existing higher-risk communities. Also, please note that the Owner-Occupied Rehabilitation and Reconstruction, Multifamily New Construction, and Rental Rehabilitation and Reconstruction Housing Programs are to assist those owner-occupied and tenant/affordable housing needs within existing community, including Breathitt County. DLG has an established Citizen Participation Plan to ensure that we continue to hear the needs of local government as well as residents. Public comments periods, such as the one you have submitted your response under, are very helpful in helping us design and administer the CDBG-DR programs. DLG understands that there are administrative capacity requirements to implement the CDBG-DR programs, therefore, we will outline the administrative funding and/or activity delivery cost reimbursement for local governments for project coordination within the program's guidelines and as we receive applications from local jurisdictions. Regarding multifamily/rental housing needs versus single-family owner-occupied housing needs, eligible applicants have the opportunity to submit applications under whichever program best fits their personal needs. As the programs commence and data is collected to confirm the actual number of applications for each program, DLG can reassess budgetary amounts, as needed. Based on the feedback of the citizen participation, DLG attempted to provide funding opportunities for the prioritized programs identified by the public. Public feedback on unmet needs and recovery ideas starts on page 110 of the Action Plan. outreach. From the public response, DLG identified that the public recognized housing programs as the funding priority. Housing recovery assistance for LMI households ranked the highest, with an emphasis on housing recovery assistance
- b. for LMI and non-LMI households, followed by new construction and rehabilitation of existing homes and infrastructure investments. DLG did receive responses that expressed interest in economic development, which helped provide reasoning to incorporate the Small Business Grant Program into the Action Plan Programs and allocate its current budget. The eligible activities under the Small Business Grant Program are on page 180 of the Action Plan. If you are interested in if your proposed activities fall under the stated eligibility criteria, please reach out to our staff and we would be happy to review your proposed projects for potential eligibility once the program commences. DLG is under the HUD grant requirements to designate no less than 70% of the funding for assistance to Low to Moderate Income households (LMI). DLG is not able to revise this requirement. Where feasible, DLG has opted to allow for activities to also meet the urgent need national objective in addition to the LMI national objective, to provide opportunities for non-LMI households to receive assistance from the CDBG-DR Program. To help support the delivery capacity for the housing programs, DLG will ensure that



recipients of CDBG-DR funds have the capacity and expertise to carry out the program activities included in their scope of work. DLG may help expand recipient capacity, including providing administrative funding, and will provide technical assistance and training to recipients on program requirements. Furthermore, DLG recognized and applauds the immense work that has been done on the local level to provide recovery to those impacted by the 2022 flood events. The Action Plan allows for local jurisdictions to designate implementation partner(s), which would include eligible non-profits, to assist in the oversight and implementation of certain housing programs, including the Owner-Occupied Rehabilitation and Reconstruction Program. The budget and need for multi-family rental rehabilitation/reconstruction and new construction was determined by the data collected by DLG. This data showed that of the occupied housing in Kentucky, 67% of occupied housing units are occupied by homeowners, and 33% are occupied by renters. This information can be found starting on page 18 of the Action Plan. To address this within the housing programs, approximately \$95M is currently allocated for single-family owner-occupied housing and approximately \$35M is allocated for multi-family rental housing needs in the state. These funds are not solely allocated to building in high ground sites. The available housing programs, including the Owner-Occupied Rehabilitation and Reconstruction, Multifamily New Construction, and Rental Rehabilitation/Reconstruction Housing Programs are for construction activities in existing communities.

44. I am writing to comment as a citizen of Jackson, KY in Breathitt County. My father started our family business in 1956 and I have been President since 1988. My company is Jackson Wholesale Company and we are a convenient and grocery store supplier with 35 employees. Our building is across from the old railroad depot and backs up to the north fork of the Kentucky River. Seventeen months ago I witnessed the worst flooding I have ever seen in Breathitt County and I have seen several. My business survived but I lost eleven trucks. Five of my employees lost their homes and all of their belongings but thank God, they all survived. Along with that, I lost many customers and several days of delivery, both outgoing and incoming merchandise. My company has struggled to recuperate but thanks to good insurance, excellent employees, and great friends, we are managing. That being said, I do not understand why only \$4,000,000 (1%) is being allocated for economic revitalization when our County was ravaged by this 500 year flood. Our community needs millions of dollars more than this to help our businesses recover from their losses, to encourage new business development, and to train our workforce and young entrepreneurs. The dollars allocated will not be near enough to revitalize our economy which had already been devastated by the loss of coal jobs and then a pandemic. We have an opportunity to make our community better with planning which is being done for our City and County but will need funding at the highest levels. New waterway projects to include rafting, canoeing, fishing, and hiking are being planned. Rails to trails or something similar along with trail riding and camping on abandoned strip mine land. A new welcome center is being planned, also. All of these can promote new business in our communities. The allocation of 20% of funding for a few homes in Pike County is bad judgement and should never happen. Surely those people need to relocate or rebuild somewhere and I feel for them. As I said, I had five employees lose there homes and I know they were hurting. However, I do not think it would be right to allocate 20% of funding to them, much less to Pike County for losses that only effected a very small portion of their county. In conclusion, it has been only seventeen months since this natural disaster that devastated our communities in Breathitt County and almost



wiped us off the map. We are working hard to make Breathitt County a better place to live and work and thrive. Please do not let us down by taking this much needed funding away.

- Thank you for taking the time to review the Commonwealth Of Kentucky Draft 2022. a. Public Action Plan For Disaster Recovery and to comment. In addition, thank you for providing your personal experience and history with the devasting 2022 flooding event. Based on the feedback of the citizen participation, DLG attempted to provide funding opportunities for the prioritized programs identified by the public. Public feedback on unmet needs and recovery ideas starts on page 110 of the Action Plan. From the public response, DLG identified that the public recognized housing programs as the funding priority. DLG did receive responses that expressed interest in economic development, which helped provide reasoning to incorporate the Small Business Grant Program into the Action Plan Programs and allocate its current budget. The eligible activities under the Small Business Grant Program are on page 180 of the Action Plan. If you are interested in whether your proposed activities would fall under the stated eligibility criteria, please reach out to our staff and we would be happy to review your proposed projects for potential eligibility once the program commences. In addition, while Pike County is one of the HUD-identified MIDs, it is not currently allocated to receive 20% of the funding. Kentucky is required to spend at least 80% of all CDBG-DR funds to benefit the 5 HUDidentified MID areas, but it is not required to be split with a pre-determined calculation between the 5 HUD MID areas. The 80% of funding for HUD MID areas will be determined by the eligibility of each application, including the requirement for each applicant's project to meet the specific programmatic requirements (LMI or Urgent Need National Objectives) as well as tieback to the storm or mitigation benefits for their projects.
- 45. The plan as it stands excludes areas like Breathitt County who has very little higher ground. The plan needs to not be a cookie cutter plan that is the same as used for other areas. The plan needs to be specific for Appalachia/Eastern Ky. Local government and elected officials should not be in the position to manage the funds. Elected Officials are only in their position as long as they are elected, there needs to be consistent management of funds for continuity of projects let alone the experience that only comes from someone being constantly involved.
- a. Thank you for taking the time to review the Commonwealth Of Kentucky Draft 2022 Public Action Plan For Disaster Recovery and to comment. HUD requires funds to be used for costs related to unmet needs in the Most Impacted and Distressed (MID) areas resulting from qualifying disasters. Kentucky is required to spend at least 80% of all CDBG-DR funds, or \$238,395,200, to benefit the HUD-identified MID areas. HUD provided Kentucky with a list of several HUD-identified MID areas in the Allocation Announcement Notice and Breathitt County has been identified as a MID along with several other counties. Regarding the "high ground" sites, DLG has announced the list of current high ground sites. DLG will continue to notify the public of any additional high ground sites, including any that are identified in Breathitt County. Please note that the Owner-Occupied Rehabilitation and Reconstruction, Multifamily New Construction, and Rental Rehabilitation/Reconstruction Housing Programs allow for rebuilding and new construction within existing communities, including Breathitt County.
- b. DLG will help ensure that local jurisdictions/recipients of CDBG-DR funds have the capacity and expertise to carry out the program activities included in their scope of work. DLG may help expand recipient capacity, including providing administrative funding, and will provide technical assistance and training to recipients on program requirements. Furthermore, the Action Plan allows for both local jurisdictions or implementation partner(s) to administer the



programs, which would include eligible non-profits, to assist in the oversight and implementation of certain housing programs. The goal is that this would ease the burden for local government who do not have the ability to provide oversight to these programs.

Thank you for allowing me to make a short comment last night at the public meeting held 46. at Big Sandy Area Development District in Prestonsburg, KY. 1. To recap and share further as Co-Chair of the Pike County Relief Services a 501C Non-Profit consisting of like-minded, compassionate volunteers working here in Pike County born out of the July 22 flooding disaster, we want to specifically address the question of others in adding ALL of Pike County to the MID listing of funds. We applaud this result, and thankful for the insight into the needs of these survivors here in Pike County. As you know we had over 1700 FEMA claims in Pike County alone just in those areas affected which includes not only Virgie, but Ashcamp, Elkhorn Creek, Elkhorn City, those near Letcher County line were completely devastated with many homes completely destroyed. Beyond that, most of these affected will be LMI qualifying with regard to the results of the preliminary reports we've been given from World Renew when they canvassed many of those affected early on in the process. Based on their reports 47% are elderly, and 27.5% are disabled. As you can imagine the struggles for these in filing FEMA claims, accessing resources, rebuilding and removing mold properly are exacerbated by their already low income, and educational roadblocks. We strongly hope that DLG will continue in this plan moving forward, and can't express enough how much these survivors in Pike County are in need. We currently became aware through our Cajun Navy Disaster Case Managers of a widow living in a trailer that was knocked off the foundation by falling dirt behind it as I write. We have deemed this an emergency and working to pay rent, or find another resource for her until, hopefully, we can gain access to these funds for her. She would definitely qualify with regard to the LMI. Our construction manger has shared it could fall over the mountain at any time. This is just ONE of many cases in need....2. With regard to Pike County having more opportunity for grant writing and access to funds, we wholly dispute this and would ask those sharing these "perceived" comments to share any real documentation to the same. We just had a conversation with a representative from Mitch McConnell's office that shared KRADD had submitted 6 to 10 grants, and that Big Sandy Area Development District (our representative) had requested ZERO! As a region, and speaking with our SPBUSA representative last night, we will work together as a "region" to share with one another opportunities as we have been with our efforts with Pike/Floyd County. I am still on the Floyd County Long Term Recovery, and we have shared grant opportunities and other resources together throughout. We hope to do the same with our entire region during this process and would hope others would add to this effort so that we may ALL take care of the prioritized issues and needs for our survivors throughout the entire region. 3. As Non-Profit we understand there are cases where local governments may partner with us in helping with the efforts. We can see a vision, as we have now, with having continued Disaster Case Managers working with us as "boots on the ground" working with Unmet Needs Team (which for us has included Nee Jackson, Pike County Emergency Management Director, and KYEM employees working with us to help get those still in the emergency trailers) placed in safe, secure and sanitary homes. We think this would be a great model in our continued efforts together. Through charitable efforts from many, we have helped over 100 families with needs to help get them back into homes with things such as blocks, drains, appliances, furniture for their home for a family in the Floyd County shelters, mattresses, heaters, HVAC, water hookups, many flooring and sheetrock, and so much more. As a matter of



fact, we are working with the Pike County government to secure four of the used emergency trailers to keep at our 5000 Sq Ft distribution center so that we can have ready for not if, but when the next disaster strikes. We truly want to be long term working together with our local government to supply those needs beyond resources of the CDBG funding, local government, FEMA resources, and more as we have been since the disaster, and we hope DLG will consider this as a model for how we can get this work done in having the one on one with the DCM's to determine and secure those who qualify. 4. In closing, we are thankful. We appreciate your consideration in our comments.

- a. Thank you for taking the time to review the Commonwealth Of Kentucky Draft 2022 Public Action Plan for Disaster Recovery and to comment. In addition, thank you for providing your experience and knowledge of the needs of the 2022 flooding event survivors in Pike County. DLG is glad to hear about your experience as a non-profit organization providing support to your local community. You are correct in that there is an opportunity, as determined by each eligible jurisdiction, to utilize non-profit organizations to help provide support and potentially, oversight, as an implementation partner in some of the determined CDBG-DR housing program.
- 47. Thank you for the opportunity to comment on the 2022 Action Plan for Disaster. I've tried to organize my comments by section. Section 1.4 – Based on what we are seeing in the impacted communities, I believe the unmet need amount for housing is understated. Eric Dixon and Rebecca Shelton did a comprehensive analysis of the housing needs and estimated the total cost to recover at somewhere between \$450 million and \$950 million (see their report "Housing Damage from the 2022 Kentucky Flood"). Which number is more accurate depends on whether we simply repair and rebuild in place which will leave thousands of people in harm's way, or whether we make a concerted effort to move as many people as possible out of the flood plain. Given that the emphasis in the Action Plan is on mitigation and increasing resiliency, the actual cost to recover will be closer to \$950 million. Thus the unmet housing need is likely significantly higher than \$201,395,059. The report does not provide details on how the unmet need was calculated so it is impossible to provide a detailed analysis of why this number is estimated low. I recommend that the plan be revised to provide the source data showing how the unmet need was calculated and that the unmet need numbers be revised to better reflect the reality facing the region. Section 1.4 – Even based on the unmet need numbers provided by DLG, the allocation by program drastically underfunds housing. Housing represents 59.2% of the identified unmet need but is only allocated 44% of the funding. If housing received 59.2% of the funding, the housing allocation would be almost \$50 million more. On the other hand, infrastructure is overfunded and actually receives more than the identified unmet need! No justification for this skewed allocation is provided in the plan. Additionally, if I am correct and the unmet housing need is actually significantly higher, then housing is even more drastically underfunded. I recommend the program allocation be revised with housing receiving at least its proportionate share based on unmet needs. Section 2.1.1 (and throughout the plan) – The plan states that while HUD identified only one ZIP Code within Pike County as a MID, the state has decided to expand the HUD-identified MID area to the entire county. First, this is a significant change. Pike County is a very large and populous county. The population of the 4 HUD-Identified MIDs plus ZIP code 4157 is approximately 80.000. The rest of Pike County has an additional 53,600 people. That is almost a 70% increase! While some of the proposed uses of the funding have a direct disaster tie back (e.g. the single family rehab program) much of the funding only needs to be spent in a disaster



impacted community and made available first to flood impacted households. Thus, for example, there is nothing in the action plan that would prevent a large subdivision being built in a part of Pike County that was not heavily impacted and serving mostly people who were not directly impacted. Pike County, as the largest and most wealthy county in the region, has the most capacity. Furthermore, Pike County as a whole was not impacted by the flood so the Pike County local governments are not overwhelmed in the same way that the local governments are in counties that were heavily impacted. This raises the concern that because of capacity issues, Pike County might receive a significant amount of the MID-designated funding. Additionally, the inclusion of the entirety of Pike County is not justified by the impact numbers. Simply put, Pike County, as whole, did not have anywhere near the level of damage experienced in Knott, Letcher, Breathitt and Perry. According to Table 4 (page 19) in the action plan, the FEMA verified Loss in the HUD-Identified MID Counties averaged over \$48 million dollars. All of Pike County only had \$6.3 million. The same story is told if you look at almost any other measure of need. Pike County, as a whole, was simply not heavily impacted and therefore to include all of Pike County as a MID is unfair to the counties that were heavily impacted. Thus, the plan should be amended to remove the addition of all of Pike County. Section 3.8 Construction Standards - this section states that rehabilitations will have to meet an industry -recognized green and an energy standard. I am not sure this is feasible for smaller rehabilitations. For example, a rehabbed home can only meet Energy Star standards if the home is a full gut rehab (i.e. all of the drywall is removed). So if a home only suffered damage to the foundation and HVAC system, while you could complete that work to the Energy Star standards, the home could not be Energy Star Rated. The plan should be revised to provide the maximum flexibility allowable under HUD regulations to smaller rehabs. Section 4.2 Budget – As noted above, housing is underfunded. The plan should be revised to add additional funding particularly to the Single Family New Construction program. If that is not possible, the available housing funding should be re-allocated with Single Family New Construction receiving more funding and both rental programs receiving less because the biggest unmet need is the construction of new single family homes.

Section 4.6 Distribution of Funds – This section states, "DLG plans to directly administer the program most of the funds." While there is obviously a missing word or typo in this sentence, the sentence seems to indicate that DLG plans to directly administer most of the funds. However, throughout Chapter 4 there are sections that seem to suggest the units of local governments, nonprofits and/or developers will likely be applicants for the funding. This is very confusing and makes it hard to understand exactly how DLG plans to administer the funds. This entire chapter should be re-written to clearly explain how DLG plans on getting the fund to the folks in need. I would urge DLG to utilize regional models that rely on existing capacity rather than models which burden local governments with administering additional programs. Section 4.10.1 Single Family New Housing Construction – this section states that DLG anticipates that the majority of the funding will be used to develop single housing in "high ground" sites. However, the plan does not define or explain what is meant by "high ground" sites. This term is most often used in reference to subdivision being developed by the state. The plan should be revised to clearly indicate what this term means.

Assuming this term means the subdivision being developed by the state, this is highly problematic because there is no High Ground site identified in Breathitt County. Thus as written, the plan essentially says the majority of funding will be spent outside Breathitt County despite the fact that Breathitt had the largest number of homes destroyed. The plan should be



revised to include a commitment to build a significant number of new homes constructed in each MID County.

The plan also states that if funding is still available, other applications will be considered. However the plan fails to address how and when DLG will decide that "some funding is still available." Additionally, there is significant and important work being done on non-"High Ground Sites" (assuming that High Ground Sites means the subdivision being developed by the state). This work includes scattered sites and smaller scale sites that allow people to move out of the flood plain but remain within their home community. The plan should be revised to include some allocation for this sort of project. In this section the plan also states that funding will only be available to LMI homebuyers (page 146). This creates a significant benefits cliff where families making 79.9% of the AMI could receive significant assistance but families making just a little more at 80.1% get no assistance. As written many households with significant flood related housing needs would not be eligible for assistance. The plan should be revised to provide assistance for households up to 120% of AMI. I believe the waiver discussed on page 201 specifically allows this change.

The plan is unclear about how much assistance will be provided to the homebuyer and only mentions providing 100% of the down payment. Many impacted households will need significant subsidy far beyond the down payment. The plan should be revised to specifically explain how much subsidy will be provided to the homebuyers. Section 4.10.2 Owner-Occupied Rehabilitation and Reconstruction - This section states the maximum amount of funding provided to a homeowner is \$100,000. While this would typically be sufficient for a rehabilitation, it would be insufficient for a reconstruction. The plan should be revised to include a maximum for rehab and a maximum for reconstruction. The reconstruction funding provided should essentially match the amount and type of funding provided for new construction. If the reconstruction funding is more generous than the new home funding, the plan would create a perverse incentive where it is actually cheaper for a family to rebuild in the flood plain than move out of the flood plain. Since moving people out of harm's way is the highest goal, the funding should incentivize this. Section 4.10.3 Multifamily New Construction – The plan conflates rental housing with multifamily housing. In rural areas this is not the case. While approximately 30% of FEMA applicants were renters, only 3.2% of the units impacted were classified as apartments. This is because many of the rental units impacted were single family homes and mobile homes. Therefore this section should be revised to allow scattered site and smaller scale rental projects. To avoid doing lots of tiny projects, it would be acceptable to require a minimum of 5 units. But the plan should not require that a structure have five or more units. This section acknowledges KHC's expertise around rental housing and discusses collaborating with KHC. KHC also has significant experience in supporting the development of affordable new homes and rehabilitating existing homes in eastern Kentucky through the HOME, AHTF and now, RHTF. I would urge DLG to utilize all of KHC's expertise and include them as an essential partner in single family new construction and homeowner rehabilitation. The amount a subsidy a project can receive should also be based on the income served and the rent charged. Projects which serve extremely low income tenants (the ones most impacted by the flood) will need deep subsidies. Projects that serve higher incomes may not need as much. The plan should be revised to directly connect the subsidy received by a project to whom the project serves.



- Thank you for taking the time to review the Commonwealth of Kentucky Draft 2022. Public Action Plan For Disaster Recovery and to comment. The data that DLG relies on to determine unmet need comes from FEMA and other sources. DLG understands that many organizations like the Ohio Institute have also completed their own unmet housing needs Overall, DLG has an understanding of the need for housing, especially those for low to moderate income households. The infrastructure unmet need dollar amount in the Action Plan does not include infrastructure in support of housing development. DLG intends to utilize a portion of the infrastructure budget for infrastructure in support of housing development. Many of the sites envisioned for housing development need extensive infrastructure improvements to make them accessible outside of the floodplain for housing development. It is important that DLG identifies all areas that could benefit from CDBG-DR dollars in the Public Action Plan. HUD mandates that 80% of the funding must be spent in the HUD MID areas. HUD gave DLG a choice to expand the HUD designated Pike Co. zip code of 41572 to include the entire county. Expanding the HUD MID to the County does not guarantee funding for all parts of Pike Co. Each applicant would need to meet the specific programmatic requirements as well as tie-back to the storm or mitigation benefits for their projects. The green and resilient building standards are a requirement by HUD. New construction has a higher standard than rehabilitation. After receiving comments from several organizations and agencies, DLG will be revising the Single-Family New construction budget to \$90 million to support recovery. DLG allows for a variety of administrative options for each of the housing programs. For instance, the owner-occupied housing program allows for "City, county, and tribal governments will apply to DLG and assume the role of the responsible entity to operate an owner-occupied housing rehabilitation and reconstruction program. Eligible applicants may work with qualified organizations or partners to help implement the projects. Applicants must work with a certified grant administrator to assist with application development, grant administration, and activity delivery. If DLG, another state agency, or a qualified non-profit organization is identified to operate this program, DLG will serve as responsible entity, and will enter into a subrecipient agreement with any other organization supporting this program. Beneficiaries will then apply to the entity jurisdiction or their implementation partner for participation in the program." DLG is the ultimate administrator of the funding but will utilize other entities to implement activities. High ground sites include the announced high-ground sites with the possibility of additional high ground sites. The policy for the programs that prioritize high-ground sites will give the full definition. Additional program details about each program will be outlined in the programmatic policy and procedures.
- 48. The Ohio River Valley Institute: We respectfully submit the following comments regarding the Commonwealth of Kentucky's 2022 CDBG-DR Action Plan for FEMA declared disaster 4663. We commend the administration's focus on advancing equity and resilience efforts that will reduce the risk of loss of life and property from future disasters, and we request further clarification on the methodology behind the Remaining Unmet Need for Housing and other programs in the plan.
- a. Thank you for taking the time to review the Commonwealth Of Kentucky Draft 2022 Public Action Plan for Disaster Recovery and to comment. DLG will contact the Ohio River Valley Institute to review the methodology behind the Remaining Unmet Need for Housing and other programs in the plan.



- 49. I am a Breathitt County resident and in my opinion any county that got flood damage in 21 or 22 including pike county should share in the 300 HUD funds. Flooding knows no county boundary lines.
- a. Thank you for taking the time to review the Commonwealth Of Kentucky Draft 2022 Public Action Plan For Disaster Recovery and to comment. DLG appreciates your comment.

DLG also received letters in addition to other public comments. All letters will be responded to direct. The letters and responses are summarized below. If a member of the public would like to review the letters and the responses in their entirety, please contact DLG and a copy will be sent to you.

1. Appalachian Citizens Law Center: Their letter noted discrepancies between two tables in the executive summary, questions about the unmet needs assessment, and grantee use of funds as it related to single family new construction location, owner-occupied rehabilitation, and reconstruction program and when reconstruction would be allowable and other cost that are eligible in the program. Response:

Section 1: Executive Summary

Thank you for correcting that error. The correction has been made in the final document to indicate that the total amount of calculated unmet need is \$337,794,900. In the process of developing the plan, numbers change related to unmet need as more data is collected. The narrative was not updated as it should have been.

Section 2: Unmet Needs Assessment & Section 5 Appendix

The data that DLG relies on to determine unmet need comes from FEMA and other sources. DLG understands that many organizations like the Ohio Institute have also completed their own unmet housing needs analysis. Overall, DLG has an understanding of the need for housing, especially those for low to moderate income households. In addition to the housing programs, DLG designated a proportion of the allocation to infrastructure in support of housing. Many of the sites envisioned for housing development need extensive infrastructure improvements to make them accessible outside of the floodplain for housing development. DLG will reach out for a meeting to discuss in detail the unmet needs calculations in the report.

Section 4: Grantee Proposed Use of Funds

The single-family new construction program is envisioned as the development of new units to replace units lost in the storm event. The owner-occupied rehabilitation and reconstruction program can be utilized by homeowners who need to reconstruct a home on their existing site. There is no requirement that the site is located in the floodplain. If a home is unsuitable for repair DLG will work with other agencies to determine the best approach to provide housing for that individual family. However, if the cost to rehabilitate the home is reasonable and the site is safe, every effort will be made to keep the family on their existing parcel. Reasonable site improvements needed to reconstruct the home are allowable. DLG is investigating allowing private bridge repairs. There are several regulatory issues related to providing assistance if the infrastructure is not publicly accessible or owned. The rental rehabilitation and reconstruction



program is available for rental owners to rehabilitate existing rental housing stock as long as they are seven units and under. The infrastructure unmet need dollar amount in the Action Plan does not take into account including infrastructure in support of housing development. DLG intends to utilize a portion of the infrastructure budget for infrastructure in support of housing development.

2. Laura Thomas as the Mayor of City of Jackson: The letter requested clarification around high grounds sites for the single-family new construction and the infrastructure programs, they requested additional funding for economic development, a higher cap for single family rehabilitation and reconstruction, and to make only the zip code as the HUD MID in Pike county and not the entire county. Response:

The mayor also spoke at the public hearing and also asked similar comments. Her comment and the response is listed above in the non-letter portion of comments and responses. DLG responded to the letter as well but did not reproduce that response here.

3. Fahe. The letter requested a centralized approach to flood assistance as it relates to housing recovery to leverage capacity where it already exists and not overburden local governments including Area Development Districts. They also noted a discrepancy in the narrative and the budget table as it related to the multi-family housing. They requested a higher cap for single family rehabilitation and reconstruction. Requested the budget to be changed to add more funding to the single-family new construction program. They also make note that the HOME 65% rent might be too high for many families. They also request a change to the high ground eligibility as well as more solutions for moderate income flood survivors and to make only the zip code as the HUD MID in Pike County and not the entire county. They also requested more information about public hearings in the future so that people know in advance that they only have three minutes for public comment. Response:

Program Administration:

DLG allows for a variety of administrative options for each of the housing programs. For instance, the owner-occupied housing program allows for "City, county, and tribal governments will apply to DLG and assume the role of the responsible entity to operate an owner-occupied housing rehabilitation and reconstruction program. Eligible applicants may work with qualified organizations or partners to help implement the projects. Applicants must work with a certified grant administrator to assist with application development, grant administration, and activity delivery. If DLG, another state agency, or a qualified non-profit organization is identified to operate this program, DLG will serve as responsible entity, and will enter into a subrecipient agreement with any other organization supporting this program. Beneficiaries will then apply to the entity jurisdiction or their implementation partner for participation in the program."

Inconsistency in the plan related to the amount of funding allocated to multi-family housing:

Thank you for correcting that error. We have made the correction in the final document to indicate that DLG is spending a portion of the funding on rental housing, but not half of the funding.

Program Cap for owner-occupied rehabilitation and reconstruction:



In the Action Plan DLG outlines that in the "Policies will also specify the process by which applications can be reviewed to identify situations where exceeding the maximum award amount may be necessary"

Leveraging Funds

Funding from other federal and state sources is allowed as a match to the CDBG-DR funds for a project. However, an analysis will be completed on the sources and uses of the funding for each project to determine if there is a duplication of benefit which is not allowed in the program.

Pike County

It is important that DLG identify all areas that could benefit from CDBG-DR dollars in the Public Action Plan. HUD mandates that 80% of the funding must be spent in the HUD MID areas. HUD gave DLG a choice to expand the HUD designated Pike Co. zip code of 41572 to include the entire county. Expanding the HUD MID to the County does not guarantee funding for all parts of Pike Co. Each applicant would need to meet the specific programmatic requirements as well as tie-back to the storm or mitigation benefits for their projects.

Single-Family New Construction Budget

After a disaster like the flooding that occurred in 2022 there are a variety of housing recovery needs. DLG appreciates your comment and plans to change the budget for single-family new construction to \$90 million and reduce the multifamily budget accordingly.

High Ground Sites

High ground sites include the announced high-ground sites with the possibility of additional high ground sites. The policy for the programs that prioritize high-ground sites will give the full definition.

Moderate Income Flood Survivors

HUD mandates that 70% of the funding be spent on Low to Moderate Income households (LMI). The definition of LMI is 80% of the median income in the area. It is not a poverty program, and many people can qualify for assistance. At this time the single-family new construction program is limited to LMI households in an effort to assist those who have the most difficulty in recovering from the disaster. In fact, in the program description, DLG will prioritize and market to LMI disaster-impacted households for the first 4 months of the program, after which all eligible LMI homebuyers will be prioritized. However, developers can build homes within the development for non-LMI homebuyers, but those homes would not be supported with CDBG-DR funds. Only rental development can calculate meeting the LMH national objective by requiring that 51% of the units are affordable and occupied by LMI households.

Three minutes of public comment at public hearing

DLG understands the frustration with only having three minutes to speak at the public hearing. In addition to the public hearing interested individuals and organizations can write letters, fill out a public comment form, phone, or email DLG with their comments. Each public comment received at both public hearings has been answered and is available in Section 5 of the 2022 final action plan which will be available on the DLG website once HUD approves the plan.



4. Tom Manning-Beavin as the president and CEO of Frontier. The letter requested more than 43% of the funding to be spent on housing. The letter requested a centralized approach for flood assistance as it relates to housing recovery to leverage capacity where it already exists and not overburden local governments including Area Development Districts. They requested that only the zip code as the HUD MID in Pike county and not the entire county, a higher cap for single family rehabilitation and reconstruction, and provide a definition of high ground site, as well as more solutions for moderate income flood survivors. They also requested changes to allow for single-family new rental housing construction as well as serving all that were impacted. Response:

Amount of Housing Resources allocated:

After a disaster like the flooding that occurred in 2022 there are a variety of housing recovery needs. DLG has allocated an amount of funding to both multifamily and single-family housing. After a period of time as unmet needs diminish, DLG will consider reallocating funding to be sure to meet the unmet recovery needs of the disaster impacted counties. To make changes to the plan, DLG will need to do a substantial or non-substantial amendment to the Action Plan.

Administrative Options and Housing redevelopment capacity:

DLG allows for a variety of administrative options for each of the housing programs. For instance, the owner-occupied housing program allows for "City, county, and tribal governments will apply to DLG and assume the role of the responsible entity to operate an owner-occupied housing rehabilitation and reconstruction program. Eligible applicants may work with qualified organizations or partners to help implement the projects. Applicants must work with a certified grant administrator to assist with application development, grant administration, and activity delivery. If DLG, another state agency, or a qualified non-profit organization is identified to operate this program, DLG will serve as responsible entity, and will enter into a subrecipient agreement with any other organization supporting this program. Beneficiaries will then apply to the entity jurisdiction or their implementation partner for participation in the program."

Pike Co:

HUD gave DLG a choice to expand the HUD designated Pike Co. zip code of 41572 to include the entire county. Expanding the HUD MID to the County does not guarantee funding for all parts of Pike Co. Each applicant would need to meet the specific programmatic requirements as well as tie-back to the storm or mitigation benefits for their projects.

Per unit cap for housing:

In the Action Plan DLG outlines that in the "Policies will also specify the process by which applications can be reviewed to identify situations where exceeding the maximum award amount may be necessary"

High Ground Site:

High ground sites include the announced high-ground sites with the possibility of additional high ground sites. The policy for the programs that prioritize high-ground sites will give the full definition.



LMI Single Family New Housing Construction:

DLG is committed to providing safe and affordable homes for low to moderate households in the commonwealth. For that reason, DLG will provide homes built in the single-family new construction program "to LMI disaster-impacted households for the first 4 months of the program, after which all eligible LMI homebuyers will be prioritized." Since CDBG-DR funds are limited, prioritizing LMI disaster impacted households provides the most equitable use of CDBG-DR funds. Developers can build homes within the development for non-LMI homebuyers, but those homes would not be supported with CDBG-DR funds.

Multi-family Housing:

The multi-family housing new construction program allows for the development of multifamily structures (five or more units) on vacant lots within existing neighborhoods. These low-density developments will allow for cost effective construction of rental housing. CDBG-DR regulations do not allow funding to be spent on operating expenses or reserves for rental owners. However, there is no prohibition on renters utilizing section 8 vouchers or other subsidies to assist in renting the units. Units that are intended to meet an LMI national objective in a project must be rented to people of verified LMI income and subject to the 65% HOME rent limits (published annually by HUD) for the affordability period.

5. Adrienne S. Bush, MPA as Executive Director of Homeless & Housing Coalition of Kentucky (HHCK): The letter requests additional funding to support housing, concerns that the true unmet need is not expressed in the Action Plan and request to keep the zip code in Pike county as the HUD MID and not expanding it to all of Pike County. They requested a clarification around high grounds sites for the single-family new construction and they also noted a discrepancy in the narrative and the budget table as it related to the multi-family housing. They requested clarification about who is eligible applicants are for several of the housing programs as well as strategies to address homelessness. Response:

Section 2.1 Overview: Unmet Housing Needs

DLG welcomes consultation with local and regional community-based organizations and plans to continue throughout the CDBG-DR grant. The data that DLG relies on to determine unmet need comes from FEMA and other sources. DLG understands that many organizations like the Ohio Institute have also completed their own unmet housing needs analysis. Overall, DLG has an understanding of the need for housing, especially those for low to moderate income households. In addition to the housing programs, DLG designated a proportion of the allocation to infrastructure in support of housing. Many of the sites envisioned for housing development need extensive infrastructure improvements to make them accessible outside of the floodplain for housing development.

Section 2.1.1 HUD-Identified Most Impacted and Distressed Areas (MIDs)

HUD gave DLG a choice to expand the HUD designated Pike Co. zip code of 41572 to include the entire county. Expanding the HUD MID to the County does not guarantee funding for all



parts of Pike Co. Each applicant would need to meet the specific programmatic requirements as well as tie-back to the storm or mitigation benefits for their projects.

Section 4.2 Program Budget

Thank you for correcting that error. We have made the correction in the final document to indicate that DLG is spending a portion of the funding on rental housing, but not half of the funding.

Section 4.6 Distribution of Funds and Section 4.10.3 Multifamily New Construction

DLG allows for a variety of administrative options for each of the housing programs. For instance, the owner-occupied housing program allows for "City, county, and tribal governments will apply to DLG and assume the role of the responsible entity to operate an owner-occupied housing rehabilitation and reconstruction program. Eligible applicants may work with qualified organizations or partners to help implement the projects. Applicants must work with a certified grant administrator to assist with application development, grant administration, and activity delivery. If DLG, another state agency, or a qualified non-profit organization is identified to operate this program, DLG will serve as responsible entity, and will enter into a subrecipient agreement with any other organization supporting this program. Beneficiaries will then apply to the entity jurisdiction or their implementation partner for participation in the program."

Section 4.10.1 Single-Family New Housing Construction

High ground sites include the announced high-ground sites with the possibility of additional high ground sites. The policy for the programs that prioritize high-ground sites will give the full definition.

Section 4.10.2 Owner-Occupied Rehabilitation and Reconstruction

Experienced housing developers in good standing with the commonwealth are eligible to participate in the CDBG-DR program as long as for-profit developers work with other eligible applicants to implement projects.

General Comments

Assisting vulnerable populations recover from the flooding disaster is a priority for DLG. Throughout the Action Plan and in many of the program descriptions are details of how DLG will focus resources are the most marginalized populations in the disaster affected areas.

6. Seth Long as the Executive Director for HOMES, Inc. The letter requested a centralized approach to for flood assistance as it relates to housing recovery to leverage capacity where it already exists and not overburden local governments including Area Development Districts. They also noted a discrepancy in the narrative and the budget table as it related to the multifamily housing. They requested a higher cap for single family rehabilitation and reconstruction. Requested the budget to be changed to add more funding to the single-family new construction program. They also make note that the HOME 65% rent might be too high for many families. They also request a change to the high ground eligibility as well as more solutions for moderate income flood survivors and to make only the zip code as the HUD MID in Pike county and not



the entire county. They also requested more information about public hearings in the future so that people know in advance that they only have 3 minutes for public comment. Response:

Local Government Capacity & Regional Approach, Kentucky Housing Corporation Involvement & Leveraging Capacity:

DLG allows for a variety of administrative options for each of the housing programs. For instance, the owner-occupied housing program allows for "City, county, and tribal governments will apply to DLG and assume the role of the responsible entity to operate an owner-occupied housing rehabilitation and reconstruction program. Eligible applicants may work with qualified organizations or partners to help implement the projects. Applicants must work with a certified grant administrator to assist with application development, grant administration, and activity delivery. If DLG, another state agency, or a qualified non-profit organization is identified to operate this program, DLG will serve as responsible entity, and will enter into a subrecipient agreement with any other organization supporting this program. Beneficiaries will then apply to the entity jurisdiction or their implementation partner for participation in the program."

Pike County included as a MID

It is important that DLG identifies all areas that could benefit from CDBG-DR dollars in the Public Action Plan. HUD mandates that 80% of the funding must be spent in the HUD MID areas. HUD gave DLG a choice to expand the HUD designated Pike Co. zip code of 41572 to include the entire county. Expanding the HUD MID to the County does not guarantee funding for all parts of Pike Co. Each applicant would need to meet the specific programmatic requirements as well as tie-back to the storm or mitigation benefits for their projects.

Higher Ground Definition

High ground sites include the announced high-ground sites with the possibility of additional high ground sites. The policy for the programs that prioritize high-ground sites will give the full definition.

Moderate Income Flood Survivors

HUD mandates that 70% of the funding be spent on Low to Moderate Income households (LMI). The definition of LMI is 80% of the median income in the area. It is not a poverty program, and many people can qualify for assistance. At this time the single-family new construction program is limited to LMI households in an effort to assist those who have the most difficulty in recovering from the disaster. In fact, in the program description, DLG will prioritize and market to LMI disaster-impacted households for the first 4 months of the program, after which all eligible LMI homebuyers will be prioritized. However, developers can build homes within the development for non-LMI homebuyers, but those homes would not be supported with CDBG-DR funds. Only rental development can calculate meeting the LMH national objective by requiring that 51% of the units are affordable and occupied by LMI households.

Three minutes of public comment disingenuous

DLG understands the frustration with only having three minutes to speak at the public hearing. In addition to the public hearing interested individuals and organizations can write letters, fill out a public comment form, phone, or email DLG with their comments. Each public comment



received at both public hearings has been answered and is available in Section 5 of the 2022 final action plan which will be available on the DLG website once HUD approves the plan.

Inconsistency in the unmet needs section

Thank you for correcting that error. We have made the correction in the final document to indicate that DLG is spending a portion of the funding on rental housing, but not half of the funding.

Maximum award for owner-occupied rehabilitation

In the Action Plan DLG outlines that in the "Policies will also specify the process by which applications can be reviewed to identify situations where exceeding the maximum award amount may be necessary"

Leveraging funding

Funding from other federal and state sources is allowed as a match to the CDBG-DR funds for a project. However, an analysis will be completed on the sources and uses of the funding for each project to determine if there is a duplication of benefit which is not allowed in the program.

7. Kentucky Housing Corporation. The letter requested a shift the allocation of housing funds away from multifamily and to single-family new construction, specify Allocations by MID County for Single Family New Construction, that the Action Plan should describe how the capacity of the delivery system will be increased to move CDBG-DR funds with urgency including not placing too much administrative burden on units of local government and to support a centralized, regionally led approach to housing. The letter would like DLG to request a statewide definition of median income instead of county-level area median income tables. The letter requests that the plan should explain how survivors will apply for assistance and to further elaborate on how the unmet needs amount of \$371M was determined. The letter also asks if Kentucky request additional CDBG-DR funds from HUD/Congress, that the Pike County HUD MID should be confined to the one zip code, and that reimbursement costs be allowed. They also had comments related to specific pages of the Action Plan. They also shared ideas on a proposed revision of the chapters in the action plan. Response:

Shift the allocation of housing funds away from multifamily and to single-family new construction.

After a disaster like the flooding that occurred in 2022 there are a variety of housing recovery needs. DLG appreciates your comment and plans to change the budget for single-family new construction to \$90 million and reduce the multifamily budget accordingly.

Specify Allocations by MID County for Single Family New Construction.

In the Action Plan, DLG is required to allocate funding by program. DLG is making the high ground sites a priority for redevelopment. These sites will be prioritized through scoring criteria when projects are evaluated. The scoring criteria will be outlined in the programmatic policy and procedures. These will be drafted and completed soon.



The Action Plan should describe how the capacity of the delivery system will be increased to move CDBG-DR funds with urgency.

In the Action Plan, DLG is required to outline the planned use of funding. DLG is in the process of evaluating the delivery system for CDBG-DR funding to make sure it is distributed and expended in a timely manner.

The Action Plan places too much administrative burden on units of local government.

DLG allows for a variety of administrative options for each of the housing programs. For instance, the owner-occupied housing program allows for "City, county, and tribal governments will apply to DLG and assume the role of the responsible entity to operate an owner-occupied housing rehabilitation and reconstruction program. Eligible applicants may work with qualified organizations or partners to help implement the projects. Applicants must work with a certified grant administrator to assist with application development, grant administration, and activity delivery. If DLG, another state agency, or a qualified non-profit organization is identified to operate this program, DLG will serve as responsible entity, and will enter into a subrecipient agreement with any other organization supporting this program. Beneficiaries will then apply to the entity jurisdiction or their implementation partner for participation in the program."

The Action Plan should support a centralized, regionally led approach to housing.

DLG will continue to work with commonwealth, regional, and local partners to deliver the Action Plan identified CDBG-DR programs.

Ask to use a statewide definition of median income instead of county-level area median income tables.

HUD has a prescribed approach to determining if a project can meet a low-to moderate income national objective. DLG will be following the regulatory requirements and utilize the median income tables appropriate to make the determination.

The plan should explain how survivors will apply for assistance.

In each program description there are details of eligibility and the program method of distribution. The Policies and Procedures for the owner-occupied rehabilitation and reconstruction housing program will provide additional details for program administrators and survivors. Programmatic policy and procedures will be drafted and completed soon that will give more detail to survivors about applying to programs.

The plan does not explain how the unmet needs amount of \$371M was determined.

The unmet need amount in Table 1 of the Action Plan is a summary of the unmet need per category outlined in the unmet need section of the Action Plan.

Will Kentucky request additional CDBG-DR funds from HUD/Congress?

DLG is in communication with HUD on remaining funding that can be allocated to the Commonwealth of Kentucky. DLG in conjunction with the Governor's office will make the determination of when a request is appropriate.



Do not designate all of Pike County a MID—confine it to the one zip code.

It is important that DLG identify all areas that could benefit from CDBG-DR dollars in the Public Action Plan. HUD mandates that 80% of the funding must be spent in the HUD MID areas. HUD gave DLG a choice to expand the HUD designated Pike Co. zip code of 41572 to include the entire county. Expanding the HUD MID to the County does not guarantee funding for all parts of Pike Co. Each applicant would need to meet the specific programmatic requirements as well as tie-back to the storm or mitigation benefits for their projects.

Allow for cost reimbursement.

The unmet need from the 2022 disaster is greater than the current CDBG-DR funding available. In order to spend the CDBG-DR funding on the most vulnerable and those that cannot recovery on their own, pre-award costs are not allowed at this time. However, if individuals have remaining housing recovery needs they might be eligible for the Owner-Occupied Rehabilitation and Reconstruction program.

Comments related to specific pages of the Action Plan.

DLG will schedule a meeting with KHC representatives to go over questions on specific page numbers.

revision of the housing chapter in the action plan

After review of the HUD Action Plan checklist, it was determined the proposed chapter would not meet the requirements set forth in the Federal Registry Notice.

8. Letcher County Fiscal Court: two letters were received, one was signed by Terry Adams as Judge Executive for Letcher County. Combined the two letters requested that the Pike county HUD MID should be restricted to the one zip code, a definition of high ground sites as well as capacity around the county capacity that have high ground sites, a clarification of how much will be allocated for infrastructure projects. The letter also asked for more information about how DLG is working with other federal agencies about leveraging funding, administrative funding for local governments, and how local governments will be included in the coordination of projects. The letter expressed concern that housing studies should be considered to ensure that the correct housing stock is available in each county and that DLG provides more funding for economic development. Response:

Designating Pike Co. as a whole as a HUD MID instead of just the 41572 zip code dilutes the funding for other MID counties.

It is important that DLG identify all areas that could benefit from CDBG-DR dollars in the Public Action Plan. HUD mandates that 80% of the funding must be spent in the HUD MID areas. HUD gave DLG a choice to expand the HUD designated Pike Co. zip code of 41572 to include the entire county. Expanding the HUD MID to the County does not guarantee funding for all parts of Pike Co. Each applicant would need to meet the specific programmatic requirements as well as tie-back to the storm or mitigation benefits for their projects.



What is the definition of high ground sites?

The high ground sites are the 7 designated high ground sites initiated by the Commonwealth with the possibility of adding additional high ground locations. Those that are in a HUD MID or Grantee MID would be eligible for funding.

Letcher County has two high ground sites. How will these sites be prioritized?

DLG is making the high ground sites a priority for single-family new construction and infrastructure. These sites will be prioritized through scoring criteria when projects are evaluated. The scoring criteria will be outlined in the programmatic policy and procedures. These will be drafted and completed soon.

If the majority of funding is going to high ground sites, does the Action Plan consider the current capacity of the county infrastructure?

Yes, infrastructure will be considered before any redevelopment is planned for the high ground sites. CDBG-DR funding can be used for infrastructure as it relates to housing development on the sites. The extend of infrastructure improvements would need to tie-back to the storm or have mitigation benefits to the area and be cost reasonable.

How much funding will be allocated for the Infrastructure program?

\$134,389,000 is designated for infrastructure. Each program has a designated amount of funding in the Action Plan. That portion of the funding will be spent on that program with scoring criteria established to prioritize projects. It is not known at this time the funding that will remain after the high ground sites are evaluated for infrastructure need.

Has there been conversations between DLG and other federal funding agencies about how funds will be leveraged?

As each project is developed, DLG will work with project sponsors to determine the amount of CDBG-DR funding and how it can be leveraged with other sources. CDBG-DR funds can match other sources of federal funding within certain parameters. DLG will also conduct an analysis to determine if there are any duplication of benefits.

Has administrative funding and/or activity delivery cost been considered for local governments?

Yes, local governments that are project sponsors will be allocated project delivery to implement projects.

How does DLG plan to include local governments in the coordination of these projects?

DLG will work closely with local governments on CDBG-DR projects.

Additional Housing Studies should be considered to ensure the correct housing stock is available within the County.

Unfortunately, DLG does not have any CDBG-DR funding allocated for housing studies but DLG encourage communities to conduct housing studies.

More funding for Economic Revitalization activities



At this time DLG is only allocating \$4 million for economic development activities. However, if the need increases DLG will reassess the funding allocation and potentially add additional funding.

9. Eric Dixon for the Ohio River Valley Institute: The letter requests that the administration focus on advancing equity and resilience that will reduce the risk of loss of life and property from future disasters, and we request further clarification on the methodology behind the Remaining Unmet Need for Housing and other programs in the plan. Response:

The response was included in the general comments in the non-letter section of the Action Plan and stated that DLG will contact the Ohio River Valley Institute to review the methodology behind the Remaining Unmet Need for Housing and other programs in the plan".

9. SBP: They describe themselves as a nationwide non-profit resilience and recovery organization with the sole mission of shrinking the time between disaster and recovery. The letter expressed concern about the Local government funding mechanism and capacity requirements, requiring local governments to manage housing programs, Program budgets are not in alignment with the unmet needs of the community and Single-family new construction does not account properly for buildable land outside the "High Ground" planned communities. Response:

Local government funding mechanism and capacity requirements & requiring local governments to manage housing programs

DLG allows for a variety of administrative options for each of the housing programs. For instance, the owner-occupied housing program allows for "City, county, and tribal governments will apply to DLG and assume the role of the responsible entity to operate an owner-occupied housing rehabilitation and reconstruction program. Eligible applicants may work with qualified organizations or partners to help implement the projects. Applicants must work with a certified grant administrator to assist with application development, grant administration, and activity delivery. If DLG, another state agency, or a qualified non-profit organization is identified to operate this program, DLG will serve as responsible entity, and will enter into a subrecipient agreement with any other organization supporting this program. Beneficiaries will then apply to the entity jurisdiction or their implementation partner for participation in the program."

Program budgets are not in alignment with the unmet needs of the community

After receiving comments from several organizations and agencies, DLG will be revising the Single-Family New construction budget to \$90 million to support recovery. In addition to the housing programs, DLG designated a proportion of the allocation to infrastructure in support of housing. The infrastructure unmet need dollar amount in the Action Plan does not include infrastructure in support of housing development. DLG intends to utilize a portion of the infrastructure budget for infrastructure in support of housing development. Many of the sites envisioned for housing development need extensive infrastructure improvements to make them accessible outside of the floodplain for housing development.



Single family new construction does not account properly for buildable land outside the "High Ground" planned communities.

High ground sites include the announced high-ground sites with the possibility of additional high ground sites. The policy for the programs that prioritize high-ground sites will give the full definition.

5.4 Data Sources/Methodologies

U.S. Department of Housing and Urban Development (HUD)

Federal Emergency Management Agency (FEMA)

U.S. Small Business Administration (SBA)

U.S. Department of Agriculture (USDA)

AG Web. "Kentucky Farmers Endure Epic Ruin And Worst Storm Damage In State History As Agriculture Rushes To Rebuild."

https://www.agweb.com/news/business/taxes-and-finance/kentucky-farmers-endure-epic-ruin-and-worst-storm-damage-state

Barren River Area Development District. "Barren River Area Development District Hazard Mitigation Plan," 2016. https://www.bradd.org/index.php/bradd-hazard-mitigation-plan/category/1-hazard-mitigation?download=477:hazard-mitigation-plan.

Big Sandy Area Development District. "Big Sandy ADD Multi-Jurisdictional Hazard Mitigation Plan," 2016. https://img1.wsimg.com/blobby/go/d1a68165-9a0b-4cc8-bcbc-1e7a38f4397b/downloads/2016%20Big%20Sandy%20ADD%20Hazard%20Mitigation%20Plan%20Upda.pdf?ver=1656609514248.

Bluegrass Area Development District. "Bluegrass Area Development District Regional Hazard Mitigation Plan," 2022. https://drive.google.com/drive/folders/1yGlalQeFhQB7B--i782L6wZ9v6vhgclg

Cumberland Valley Area Development District. "Cumberland Valley Area Development District Regional Hazard Mitigation Plan," 2021.

https://app.box.com/s/po3fmckmz28vg570wgbs0es2t44ekb9w.

Environmental Protection Agency. 2016. "What Climate Change Means for Kentucky." https://19january2017snapshot.epa.gov/sites/production/files/2016-09/documents/climate-change-ky.pdf

Executive Office of the President, Office of Management and Budget. 2021. Memorandum for the heads of Departments and Agencies. https://www.whitehouse.gov/wp-content/uploads/2021/07/M-21-28.pdf

FEMA. 2020. "Flood Zones | FEMA.Gov." https://www.fema.gov/glossary/flood-zones



Fivco Area Development District. "Fivco ADD Multi-Jurisdictional Hazard Mitigation Plan," 2016. https://www.dropbox.com/s/qloog6f6mp5z0mg/2016-FIVCO-Regional-Hazard-Mitigation-Plan.pdf?dl=0.

Fox Weather. 2021. "Tornado damage to Kentucky agriculture will impact farms outside parth of destruction." https://www.foxweather.com/weather-news/tornado-damage-to-kentucky-farms-agriculture-livestock

Gateway Area Development District. "Gateway Area Development District Hazard Mitigation Plan," 2019. http://gwadd.org/wp-

<u>content/uploads/2019/04/GatewayAreaDevelopmentDistrictHazardMitigationPlanUpdate</u>_Final.pdf.

Green River Area Development District. "Green River Area Development District Hazard Mitigation Plan," 2021. https://gradd.com/wp-

<u>content/uploads/dlm_uploads/2021/09/GRADD-Hazard-Mitigation-Plan-Revised_07062021-1.pdf.</u>

HUD. Tribal Directory Assessment Tool (TDAT). https://egis.hud.gov/TDAT/

Illinois Association for Floodplain and Stormwater Management. 2006. "Natural Aspects of Flooding" https://www.illinoisfloods.org/content/documents/desk-reference/1%20Natural%20Aspects%20of%20Flooding.pdf

IRS. Opportunity Zones. https://www.irs.gov/credits-deductions/businesses/opportunity-zones

Jackson Purchase Area Development District. "Jackson Purchase Region Natural Hazard Mitigation Plan," 2018. https://www.purchaseadd.org/download/jackson-purchase-region-natural-hazard-mitigation-plan/.

Kentucky Housing Corporation, Department for Local Government. 2020. "Analysis of Impediment to Fair Housing Choice." https://www.kyhousing.org/Planning-Documents/Documents/Kentucky%20Statewide%20Al_04.29.20_FINAL.pdf

Kentucky Division of Emergency Management. "2018 Kentucky Hazard Mitigation Plan," 2018. https://kyem.ky.gov/recovery/Pages/2018-Kentucky-Hazard-Mitigation-Plan-.aspx.

Kentucky River Area Development District. "Kentucky River Area Development District Regional Hazard Mitigation Plan," 2017. https://www.kradd.org/wp-content/uploads/KRADD%20HMP%202017.pdf.

Kentucky Housing Corporation. Kentucky Consolidated Plan 2020–2024.

https://www.kyhousing.org/Planning-

<u>Documents/Documents/Updated%202020%20Consolidated%20Plan%20Needs%20Assestment.pdf</u>

KYStats. 2023. "Civilian Labor Force Report." https://kystats.ky.gov/Reports/Tableau/CLFR 2019



Lake Cumberland Area Development District. "Lake Cumberland Area Development District Regional Multi-Hazard Mitigation Plan," 2016.

https://www.lcadd.com/images/WEB_FINAL_2016_HAZARD_MITIGATION_PLAN.pdf.

Lexington Herald Leader. 2022 "Heavy rain knocks out power to more than 23,500 Eastern KY customers".

https://www.kentucky.com/news/state/kentucky/article263913706.html

Lincoln Trail Area Development District. "Lincoln Trail Region Hazard Mitigation Plan," 2015. https://ltadd.org/wp-content/uploads/2020/05/Lincoln-Trail-Region-HMP-2015.pdf.

NASA Global Climate Change. 2013. "Severe Thunderstorms and Climate Change."

<u>Severe thunderstorms and climate change – Climate Change: Vital Signs of the Planet</u>
(nasa.gov)

National Centers for Environmental Information. "Storm Events Database." Accessed July 11, 2022.

https://www.ncdc.noaa.gov/stormevents/listevents.jsp?sort=CD&statefips=21%2CKENT_UCKY&county=BREATHITT%3A25&county=GRAVES%3A83&county=HOPKINS%3A10_7&county=WARREN%3A227&eventType=%28Z%29+Drought&beginDate_yyyy=2000&beginDate_mm=01&beginDate_dd=01&endDate_yyyy=2022&endDate_mm=03&endDate_edd=31.

National Geographic Society. "Tornadoes and Climate Change." https://education.nationalgeographic.org/resource/tornadoes-and-climate-change/

National Park Service. "Karst Landscapes – Caves and Karst." Accessed July 11, 2022. https://www.nps.gov/subjects/caves/karst-landscapes.htm.

NOAA: National Centers for Environmental Information. "Storm Events Database." https://www.ncdc.noaa.gov/stormevents/

NOAA: National Severe Storm Laboratory. "Severe Weather 101 – Thunderstorms." https://www.nssl.noaa.gov/education/svrwx101/thunderstorms/

NOAA. "NOAA's National Weather Service - Glossary." Accessed May 6, 2022. https://forecast.weather.gov/glossary.php?word=urban%20flooding.

NOAA. "What Is the Heat Index?" Accessed July 11, 2022. https://www.weather.gov/ama/heatindex.

NOAA: National Weather Service. "Wind Chill Chart." https://www.weather.gov/safety/cold-wind-chill-chart

NOAA and National Integrated Drought Information System. "Historical Data and Conditions." *Drought.Gov.* Accessed July 11, 2022. https://www.drought.gov/historical-information.

Pennyrile Area Development District. "Pennyrile Regional Hazard Mitigation Plan," 2016. https://www.dropbox.com/s/2fgg1e1iru6kx7w/2016%20Pennyrile%20Hazard%20Mitigation%20Plan2.pdf?dl=0.



Population and land use in Kentucky karst regions: University of Kentucky Departments of Earth and Environmental Sciences and Geography, Kentucky Geological Survey. 2015. "Karst." https://www.uky.edu/KGS/karst/

Risk Factor of Louisville. 2022. "Does Louisville have Flood Risk?" https://riskfactor.com/city/louisville/2148000 fsid/flood

Runkle, Jennifer, Kenneth Kunkel, Sarah Champion, Rebekah Frankson, and Brooke Stewart. "Kentucky – State Climate Summaries 2022." Silver Spring, MD: NOAA/NESDIS, 2022. https://statesummaries.ncics.org/chapter/ky/.

Stantec Consulting Services, Division of Emergency Management, and Lexington Fayette County Government. "Lexington Fayette County Hazard Mitigation Plan," 2018. https://bereadylexington.com/wp-content/uploads/2019/04/LFUCG HMP Draft 4-1-19 V2 Condensed.pdf.

Surgo Ventures. 2021. *U.S. County-Level Rental Arrears Estimates – Kentucky*. https://precisionforcovid.org/rental_arrears

The Illinois Association for Floodplain and Stormwater Management. 2006. "Natural Aspects of Flooding." https://www.illinoisfloods.org/content/documents/desk-reference/1%20Natural%20Aspects%20of%20Flooding.pdf

Union of Concerned Scientists. 2018. "Heat Waves and Climate Change: What the Science Tells Us about Extreme Heat Events." https://www.ucsusa.org/resources/heat-waves-and-climate-change

United States Geological Survey. 2004. "Landslide Types and Processes." https://pubs.usgs.gov/fs/2004/3072/pdf/fs2004-3072.pdf

University of Kentucky Center for Business and Economic Research. 2021. *Impact of the Coronavirus Pandemic on Housing*.

https://cber.uky.edu/sites/cber/files/publications/COVID%20Housing Final.pdf

U.S. Census Bureau. 2022. *QuickFacts, Kentucky*. https://www.census.gov/quickfacts/fact/table/KY,US/PST045221

Waltham T., Bell, F., and Culshaw, M. 2005. "Sinkholes and subsidence: Karst and cavernous rocks in engineering and construction."

https://www.researchgate.net/publication/285472898 Sinkholes and Subsidence Karst and Cavernous Rocks in Engineering and Construction

WKMS. 2022. "Kentucky state parks still figuring out next steps for tornado survivors." https://www.wkms.org/housing/2022-02-17/kentucky-state-parks-still-figuring-out-next-steps-for-tornado-survivors





5.5 Important Definitions and Terms

ADD: Area Development District

AFFH: Affirmatively furthering fair housing

ALICE: Asset Limited, Income Constrained, Employed

AMI: Area Median Income

BGADD: Bluegrass Area Development District BRADD: Barren River Area Development District

BSADD: Big Sandy Area Development District

CBDO: Community-Based Development Organization

CDBG: Community Development Block Grant

CDBG-DR: Community Development Block Grant – Disaster Recovery

CDC: Centers for Disease Control and Prevention

CFR: Code of Federal Regulations

CO: Certifying Officer

CP: Participation

CVADD: Cumberland Valley Area Development District

DLG: Kentucky Department for Local Government

DOB: Duplication of Benefits

DRGR: Disaster Recovery and Grant Reporting System

DRRA: Disaster Risk Reduction Area

D-SNAP: Disaster Supplemental Nutrition Assistance Program

EEC: Kentucky Energy and Environment Cabinet

EJ: Environmental Justice

FEMA: Federal Emergency Management Agency

FIVCO: Fivco Area Development District

GRADD: Green River Area Development District

HCDA Act: Housing and Community Development Act of 1974, as amended

HMGP: Hazard Mitigation Grant Program

HUD: U.S. Department of Housing and Urban Development

IA: (FEMA) Individual Assistance

JPADD: Jackson Purchase Area Development District

KAMM: Kentucky Association of Mitigation Managers

KHC: Kentucky Housing Corporation

KRADD: Kentucky River Area Development District

KYEM: Kentucky Emergency Management



KYTC: Kentucky Transportation Cabinet

LCADD: Lake Cumberland Area Development District

LIHTC: Low-Income Housing Tax Credit

LMA: Low to moderate income area LMH: LMI persons or households

LMHI: Low to moderate income households

LIHTC: Low-Income Housing Tax Credit

LMI: Low- to moderate-income

LTADD: Lincoln Trail Area Development District

MID: Most Impacted and Distressed areas

NFIP: National Flood Insurance Program

NOFA: Notice of Funding Availability

PA: (FEMA) Public Assistance

PADD: Pennyrile Area Development District

PHA: Public Housing Authorities

RE: Responsible Entity

RFP: Request for Proposals

SBA: U.S. Small Business Administration

SFHA: Special Flood Hazard Area

UGLG: Unit of general local government

USGS: U.S. Geological Survey

UN: Urgent Need

URA: Uniform Relocation Assistance and Real Property Acquisition Act of 1970, as

amended

USACE: U.S. Army Corps of Engineers